



Baradine Memorial Hall

Warrumbungle Shire Community Based Heritage Study

2018

Volume 3: Heritage Inventory Sheets

Part 5 – P to W

Prepared by:



SHI number 1391188 Study number

Warrumbungle

Item name: Pilton Woolshed

Location: 2797 Purlewaugh Road Purlewaugh 2357

2797 Purlewaugh Road		Planning: Northern
e		i initiagi i voitaioni
Warrumbungle NSW		Parish: Purlewaugh County: Napier
		Group ID:
Gamilaroi		
Built	Group: Farming and Grazing	Category: Woolshed/Shearing Shed
	Code 2:	Code 3:
Woolshed		
Woolshed		
Local	Endors	ed significance:
occurred in the early 20th the Purlewaugh district at opportunities associated w	century. It has direct associations with the fter World War I. It also demonstrates late 2 with changes in the fortunes of the wool ind	closer settlement activity that occurred in 0th century adaptations to meet the ustry.
	NSW Gamilaroi Built Woolshed Woolshed Local Pilton woolshed is repress occurred in the early 20th the Purlewaugh district af opportunities associated w	Purlewaugh 2357 Warrumbungle NSW Gamilaroi Built Group: Farming and Grazing Code 2: Woolshed Woolshed

Pilton woolshed has a moderate level of local historical, historical association, aesthetic, social and technical/research significance. It also has a high level of rarity, representativeness and integrity.

SHI number 1391188 Study number

Item name: Pilton Woolshed

Location: 2797 Purlewaugh Road Purlewaugh 2357

Warrumbungle

Historical notes The area around Purlewaugh was first settled by Europeans in the 1830s. Edward Cox's run of Ulamambri and of provenance: the adjoining Tarawindi covered much of the area now known as Purlewaugh. The last two decades of the nineteenth century saw the movement of settlers into country that had been ignored by the earlier pastoralists. Allan Young noted that large stations were formed on the black soil plains of the Curlewis region to run sheep and cattle. The early settlers ignored the heavily timbered red soil country. Eventually farmers from Victoria and southern New South Wales bought blocks of previously unimproved land 'very cheap'.

Large runs appear have dominated the Purlewaugh area until immediately after World War I. During the 1920s the properties Napier, Ulan and Ulamambri were subdivided for soldier settlement (Young). The first Uliman subdivision took place in 1902 and additional blocks were separated and sold in 1914-1915. As families moved into the district community facilities, including a store began to be developed in Purlewaugh. (Carney) Young noted that the families who had moved to Curlewis later moved westwards to farm in the Ulamambri-Purlewaugh district. (Young 1992)

The woolshed on Pilton appears to be a product of the era of closer settlement. It was erected from local timber during the period in which Pilton was owned by Charlie German. This building was constructed as a six stand shearing shed. It now operates as a two stand shed.

Woolsheds are, in essence, wool factories. Sheep with wool on their backs enter at one end, exit at the sides without their coats, and baled wool is loaded out the end. The design of woolsheds was modified and refined during the nineteenth century as the efficiency of shearing became more and more critical. The introduction of machine shearing led to further changes in the sheds. Cannon noted that early purpose-built sheds 'had a low rectangular plan providing little sheep shelter and crowded work space' (Cannon 1992:67).

The spaces of a woolshed can be basically described as follows. These are listed in order of the flow of sheep and wool through the shed: Sheep yards for mustering and yarding sheep prior to shearing generally located towards one end of the shed. Sweating pens in which sheep were kept dry prior to shearing. In many instances sweating pens tended to be added to existing sheds to ensure a continuous work flow during shearing as shearers generally refused to shear wet sheep and rain could cause critical delay in shearing unprotected sheep. Filling pens. At Pilton these pens are located between the two rows of catching pens.

Catching pens, from which shearers took sheep to be shorn. These were located next to the shearing board. Sheep were moved from the sweating pens into the catching pens prior to shearing. Sweating and catching pens featured slatted floors to allow sheep droppings to fall into the sub-floor area. A number of woolsheds constructed close to the ground were 'drowned' by a build-up of dung below these areas (Freeman 1980:73). Shearing board. This was the shearers' working area where sheep were shorn. Counting-out pens. After shearing sheep were handled down chutes to these pens outside the shed. Here sheep were tallied and the quality of shearing inspected. Wool room. Fleeces are collected from the board by rouseabouts and classed on tables. Once classed they are placed in wool bins prior to baling. The wool is baled and the bales labelled then stored ready for transport.

In small sheds such as Pilton many of the process tasks were undertaken by the property's owners.

Themes:	National theme	State theme	Local theme
	3. Economy	Pastoralism	

Designer:

Builder: Charlie German

```
Year started: 1915
```

Year completed:

Circa: No

Physical description: The Pilton Woolshed site includes the following: A wooden framed, timber clad woolshed with low gabled roof running east-west. The roof is extended along the north and south of the shed with skillions covering the shearing board and part of the sweating pens. A skillion-roofed workshop space has been constructed on the northern side of the shed. Sheep yards are located to the west of shed and counting pens to the south. A concrete sheep wash has been erected to the north of the shed. A mechanical sheep drench of 1950s vintage is located to the west of the sheep wash. Skillion-roofed shearer's quarters are located to the north of the woolshed and sheep wash.

Item name: Pilton Woolshed

SHI number 1391188 Study number

Location: 2797 Purlewaugh Road Purlewaugh 2357 Warrumbungle **Physical condition** level: Physical condition: The shed is generally in good condition. It is operational and is being maintained as a working shed. The shed and its surrounds have moderate archaeological potential. Archaeological potential level: Archaeological potential Detail: Modification dates: The shed still operates as a shearing shed and shows the evidence of modifications undertaken over many years, including installation of steel sheep ramps and modern shearing machines. Parts of the shed have been clad in Zincalume cliplok cladding. The catching pens have also been modified to service two stands. Recommended - Continue to maintain. **management:** - The curtilage or setting of this site shall be taken as being the woolshed plus 10 metres all round. Management: Management category Management name **Further comments:** Criteria a): Pilton woolshed has direct associations with the closer settlement activity that occurred in the Purlewaugh district after World War I. It also demonstrates late 20th century adaptations to meet the opportunities [Historical associated with changes in the fortunes of the wool industry. It has a moderate level of local historical significance] significance. Criteria b): Pilton woolshed has associations with the soldier settlers of the Purlewaugh district, and their descendents. It is [Historical considered to have a moderate level of local historical association significance. association significance] Pilton woolshed is a typical early 20th century woolshed constructed of timber with corrugated iron roof. It has Criteria c): [Aesthetic/ a moderate level of local aesthetic significance. Technical significance] Criteria d): Pilton woolshed is considered to have little social significance. [Social/Cultural significance] Criteria e): Pilton woolshed is an early 20th century shed of timber construction. It is relatively intact and has some technical/research significance. It is considered to have a moderate level of local technical/research significance. [Research significance] Criteria f): The Pilton woolshed is an example of a small woolshed constructed to meet the needs of a selection. It is considered to have a high local level of rarity. [Rarity] Criteria g): The Pilton woolshed is representative of buildings constructed as part of the closer settlement of larger runs that [Representative] occurred in the early 20th century. It has a high level of local significance in this regard. Intactness/Integrity: Pilton woolshed has a relatively high level of integrity.

SHI number 1391188 Study number

Item name: Pilton Woolshed

Location: 2797 Purlewaugh Road Purlewaugh 2357

Warrumbungle

References:	Author		Title			Year
	Carney, C.		Memoirs of C.N. Carney, 1970 Golden Jubilee Album			1970
	Freeman, P.		Woolshed: A Riverina Anthology			1980
	Conomy, G.		The Story of NX388	35 Corporal Ronald	Eugene Sullivan	
	Allan Roger Young		From the top of the h	ill – The story of 'D	arouble' & 'Napier', (1992
	Cannon, A.		'Woolsheds and Cata	strophe Theory: Th	e Lower Lachlan Expe	1992
	Pickette, A.		Pilton Woolshed			2005
Studies:	Author	Title			Number	Year
	Ray Christison	Coonabarat	oran Shire (former) He	ritage Study		2006
	Peter Duggan	Warrumbur	ngle Shire Community	Based Heritage Stu	dy	2018
Parcels:	Parcel code	Lot number	Section number	Plan code	Plan number	
Latitude:	-31.338744			Longitude:	149.547922	
Location validity:				Spatial accuracy:		
Map name:	Tambar Springs			Map scale:	1:50 000	
AMG zone:	8835-II &III		Easting: 423		Northing: 299	
Listing:	Name		itle eritage study		Number	ListingDate
Data entry:	Data first entered:	30/10/2007	Data updated:	26/10/2018	Status:	Completed

SHI number 1391188 Study number

Item name: Pilton Woolshed

Location: 2797 Purlewaugh Road Purlewaugh 2357

Warrumbungle

Image:



Caption:	Pilton woolshed viewed from the north. The sheep wash is in the foreground, c.2006
Copy right:	Warrumbungle Shire Council
Image by:	Ray Christison
Image date:	
Image number:	
Image url:	http://www.environment.nsw.gov.au/maritimeheritageapp/resources/Heritage/shi/139/139 1188b1.JPG
Thumbnail url:	http://www.environment.nsw.gov.au/maritimeheritageapp/resources/Heritage/shi/139/t_13 91188b1.JPG

SHI number 1391188 Study number

Item name: Pilton Woolshed

Location: 2797 Purlewaugh Road Purlewaugh 2357

Caption:	Concrete sheep-wash, Pilton Woolshed, c.2006
Copy right:	Warrumbungle Shire Council
Image by:	Ray Christison
Image date:	
Image number:	
Image url:	http://www.environment.nsw.gov.au/maritimeheritageapp/resources/Heritage/shi/139/139 1188b2.JPG
Thumbnail url:	http://www.environment.nsw.gov.au/maritimeheritageapp/resources/Heritage/shi/139/t_13 91188b2.JPG
Image:	

Warrumbungle

SHI number 1391188 Study number

Item name: Pilton Woolshed

Location: 2797 Purlewaugh Road Purlewaugh 2357

Warrumbungle



Copy right:	Pilton Woolshed, wool press, c.2006 Warrumbungle Shire Council
e .	Ray Christison
Image date:	
Image number:	
Image url:	http://www.environment.nsw.gov.au/maritimeheritageapp/resources/Heritage/shi/139/139 1188b3.JPG
Thumbnail url:	http://www.environment.nsw.gov.au/maritimeheritageapp/resources/Heritage/shi/139/t_13 91188b3.JPG
T	

SHI number 1391188 Study number

Item name: Pilton Woolshed

Location: 2797 Purlewaugh Road Purlewaugh 2357

Warrumbungle



Caption:	Catching pens, Pilton woolshed. The board is to the left, c.2006
Copy right:	Warrumbungle Shire Council
Image by:	Ray Christison
Image date:	
Image number:	
Image url:	http://www.environment.nsw.gov.au/maritimeheritageapp/resources/Heritage/shi/139/139 1188b4.JPG
Thumbnail url:	http://www.environment.nsw.gov.au/maritimeheritageapp/resources/Heritage/shi/139/t_13 91188b4.JPG

SHI number 1391188 Study number

Item name: Pilton Woolshed

Location: 2797 Purlewaugh Road Purlewaugh 2357

Warrumbungle



Caption:Pilton woolshed viewed from the south. The shearers' quarters are located in the
background, c.2006Copy right:Warrumbungle Shire CouncilImage by:Ray ChristisonImage date:Image date:Image url:http://www.environment.nsw.gov.au/maritimeheritageapp/resources/Heritage/shi/139/139
1188b5.JPGThumbnail url:http://www.environment.nsw.gov.au/maritimeheritageapp/resources/Heritage/shi/139/t_13
91188b5.JPG

SHI number 1391189 Study number

Item name:]	Pincham's Sawmill Residence			
Location:				Warrumbungle
Address:			Planning:	Northern
Suburb/nearest town:	Baradine 2396			
Local govt area: State: Other/former names:	-			Baradine Baradine
Area/group/complex:			Group	ID:
Aboriginal area:	Gamilaroi			
Curtilage/boundary:				
Item type:	Built Gr	oup: Forestry and Timber Industry	Category: Other	- Forestry & Timber Industry
Owner:				
Admin codes:	Со	de 2:	Code 3:	
Current use:	Residence			
Former uses:	Residence			
Assessed significance:	Local	Endorsed s	ignificance:	
	The Pincham Sawmill residence is a vernacular example of early 20th century domestic design. It demonstrates Edwardian era and early Bungalow styles. The residence has direct associations with Roy (Gollagher) Pincham and his wife Clarice, and is representative of the development of Baradine in the 1920s.			
	-	historical, historical association and a of local technical/research significant	-	-

SHI number 1391189 Study number

Item name:	Pincham'	s Sawmill	Residence
------------	----------	-----------	-----------

Location:

Warrumbungle

	 The precise date at which the Pincham family became involved in the sawmilling industry has been long forgotten by their descendants, but what is known that Jim Pincham and his brother Bill owned and operated a sawmill in Coonabarabran for some years prior to Jim's death with typhoid in 1896. What happened next is uncertain, but it seems that Jim's wife, Sarah, and her brother in law did not get on, and for the next several years the main source of income for Sarah and her family was what she made by dressmaki and later running a boarding house in Coonabarabran. However Jim and Sarah's eldest son, Alf, apparently worked in the Coonabarabran mill so that when, probably 1909, Sarah managed to buy her brother in law's share and have the mill moved to a property near Baradine, Al was able to help her to operate it. Her other sons, Bruce and Roy (otherwise known as Gollagher) worked with him as they were old enough. 						
	After setting up the mill a couple of times on private property the Pincham family moved north into the scrub, and in 1930 bought part of Kenebri from John Miller where they established themselves more permanently. Called Milliwindi, the mill remained in operation there for many years thereafter, but the family firm continued to expand, first buying a mill that Billy Proctor owned about two miles north of Baradine, then setting up a more substantial sawmill on the outskirts of Baradine.						
	This was the first sawmill in the district to be run by electricity. The extension of the electricity scheme to the township if Baradine, first envisaged in 1935, was finally achieved by May 1938, and Sarah Pincham and her family saw it as the practical way to go. According to Norman Pincham, Sarah's Grandson, freezing works were also established on the mill site, providing ice for both individual customers and the local stores.						
	According to Sarah's gra	the site was built as a residence for Roy (anddaughter, June Deans, they lived there the Pincham family to operate the Baradine	for many years, raising their family before				
	was burnt out and rebuilt	t several times over the years. The last occ	casion was in 1979. It was never rebuilt. The				
Themes:	was burnt out and rebuilt		casion was in 1979. It was never rebuilt. The				
Themes:	was burnt out and rebuilt Milliwindi sawmill was National theme	t several times over the years. The last occ already closed. The Pincham sawmilling c State theme	casion was in 1979. It was never rebuilt. The dynasty had run its course.				
Themes: Designer:	 was burnt out and rebuilt Milliwindi sawmill was a National theme 3. Economy 4. Settlement 	t several times over the years. The last occ already closed. The Pincham sawmilling o State theme Forestry	casion was in 1979. It was never rebuilt. The dynasty had run its course.				
Designer:	 was burnt out and rebuilt Milliwindi sawmill was a National theme 3. Economy 4. Settlement 	t several times over the years. The last occ already closed. The Pincham sawmilling o State theme Forestry	casion was in 1979. It was never rebuilt. The dynasty had run its course.				
Designer:	 was burnt out and rebuilt Milliwindi sawmill was a National theme 3. Economy 4. Settlement Unknown Unknown 	t several times over the years. The last occ already closed. The Pincham sawmilling o State theme Forestry	casion was in 1979. It was never rebuilt. The dynasty had run its course.				
Designer: Builder: Year started:	was burnt out and rebuilt Milliwindi sawmill was a National theme 3. Economy 4. Settlement Unknown 1920 Ya The house is a large weat wetherboards. It appears were relocated from othe	t several times over the years. The last occ already closed. The Pincham sawmilling o State theme Forestry Accommodation ear completed: therboard structure set on wooden stumps. to have been constructed in sections and in	casion was in 1979. It was never rebuilt. The dynasty had run its course. Local theme Circa: Yes . The entire building is clad in rusticated t is possible that some parts of the building The principal sections of the house are: A				
Designer: Builder: Year started: Physical description: Physical condition	was burnt out and rebuilt Milliwindi sawmill was a National theme 3. Economy 4. Settlement Unknown Unknown 1920 Ya The house is a large weat wetherboards. It appears were relocated from othe gable-roofed section with A gable-roofed pavilion a angle to the other gable re northern wall of this strue	t several times over the years. The last occ already closed. The Pincham sawmilling of State theme Forestry Accommodation ear completed: therboard structure set on wooden stumps. to have been constructed in sections and it r sites for incorporation into the structure. In deep verandah at the front of the dwelling attached to the northern end of the first sec oof and sits higher than its neighbour. A b cture which may have been an office. At the	casion was in 1979. It was never rebuilt. The dynasty had run its course. Local theme Circa: Yes . The entire building is clad in rusticated t is possible that some parts of the building The principal sections of the house are: A g, facing the road.				
Designer: Builder: Year started: Physical description: Physical condition level:	was burnt out and rebuilt Milliwindi sawmill was a National theme 3. Economy 4. Settlement Unknown Unknown 1920 Ya The house is a large weat wetherboards. It appears were relocated from othe gable-roofed section with A gable-roofed pavilion a angle to the other gable re northern wall of this struct sections is a large cottage have been enclosed.	t several times over the years. The last occ already closed. The Pincham sawmilling of State theme Forestry Accommodation ear completed: therboard structure set on wooden stumps. to have been constructed in sections and it r sites for incorporation into the structure. In deep verandah at the front of the dwelling attached to the northern end of the first sec oof and sits higher than its neighbour. A b cture which may have been an office. At the with a dutch-gabled roof. It appears that	casion was in 1979. It was never rebuilt. The dynasty had run its course. Local theme Circa: Yes The entire building is clad in rusticated t is possible that some parts of the building The principal sections of the house are: A g, facing the road. ction. The gable of this section is at a 90° prick chimney has been constructed against the he rear of, and connected to, the two front				
Designer: Builder: Year started: Physical description: Physical condition level:	was burnt out and rebuilt Milliwindi sawmill was a National theme 3. Economy 4. Settlement Unknown Unknown 1920 Ya The house is a large weat wetherboards. It appears were relocated from othe gable-roofed section with A gable-roofed pavilion a angle to the other gable re northern wall of this struct sections is a large cottage have been enclosed.	t several times over the years. The last occ already closed. The Pincham sawmilling of State theme Forestry Accommodation ear completed: therboard structure set on wooden stumps. to have been constructed in sections and it r sites for incorporation into the structure. In deep verandah at the front of the dwelling attached to the northern end of the first sec oof and sits higher than its neighbour. A b cture which may have been an office. At the	casion was in 1979. It was never rebuilt. The dynasty had run its course. Local theme Circa: Yes The entire building is clad in rusticated t is possible that some parts of the building The principal sections of the house are: A g, facing the road. ction. The gable of this section is at a 90° prick chimney has been constructed against the he rear of, and connected to, the two front				

Item name:	Pincham's Sawmill Ro	esidence			
Location:				Warru	mbungle
Archaeologica potential level					
Archaeological potential Detail: Modification dates:	:				
Recommended	The building should beThe ongoing management	nt of the building should destructive pests. Replac	sures its ongoing structural and ae focus on maintenance of the exist ement of building fabric, if require ad profiles.	ing fabric to ensur	
Management:		-	Management name		
Further comments:					
Criteria a): [Historical significance]			the development of the town of B	aradine in the 192	20s. It has
	The Pincham Sawmill reaches a moderate level of lo		tions with Roy (Gollagher) Pincha significance.	ım and his wife C	larice. It
			ample of early 20th century dome use has a high level of local aesthe		nonstrates
Criteria d): [Social/Cultural significance]	The Pincham Sawmill re	sidence has little social s	ignificance.		
,	The house has the potent the 1920s. It has a moder	•	a on the construction of dwellings al/research significance.	in the Baradine di	strict in
Criteria f): [Rarity]	The Pincham Sawmill related to a local level of rarity.	esidence is one of the few	surviving examples of sawmill re	sidences. It has a	moderate
Criteria g): [Representative]	The house has a moderat	e local level of representa	tiveness.		
Intactness/Integrity:	The house it retains a hig	h level of integrity.			
References:	Author Hadfield, J.	Title Pincham's	Sawmill in Baradine		Year 2006
Studies:	Author Ray Christison Peter Duggan	Title Coonabarabran Shire (Warrumbungle Shire C	former) Heritage Study ommunity Based Heritage Study	Number	Year 2006 2018

Full report

This report was produced using the State Heritage Inventory application provided by the Heritage Division, Office of Environment and Heritage

SHI number 1391189 Study number

Item name:	Pincham's Sawn	nill Residence				
Location:					Warru	imbungle
Parcels:	Parcel code	Lot number 1	Section number	Plan code DP	Plan number 304838	
Latitude:	-30.953451			Longitude:	149.072486	
Location validity:				Spatial accuracy:		
Map name:				Map scale:		
AMG zone:			Easting: 979		Northing: 735	
Listing:	Name		Title Heritage study		Number	ListingDate
Data entry:	Data first entered:	30/10/2007	Data updated:	06/10/2018	Statu	us: Completed

SHI number 1391189 Study number

Item name: Pincham's Sawmill Residence

Location:

Warrumbungle

Image:



Caption:	Pincham's Sawmill Residence, south elevation
Copy right:	Warrumbungle Shire Council
Image by:	Peter Duggan
Image date:	23/01/2018
Image number:	
Image url:	http://www.environment.nsw.gov.au/maritimeheritageapp/resources/Heritage/shi/WebAP P/3454f86ec00838b425594012fe943422aa0.JPG
Thumbnail url:	http://www.environment.nsw.gov.au/maritimeheritageapp/resources/Heritage/shi/WebAP P/Thumb_test3454f86ec00838b425594012fe943422aa0.JPG

SHI number 1391189 Study number

Item name: Pincham's Sawmill Residence

Location:

Warrumbungle



Caption:	Pincham's Sawmill Residence, viewed from the north east, c.2005
Copy right:	Warrumbungle Shire Council
Image by:	Ray Christison
Image date:	
Image number:	
Image url:	http://www.environment.nsw.gov.au/maritimeheritageapp/resources/Heritage/shi/139/139 1189b1.JPG
Thumbnail url:	http://www.environment.nsw.gov.au/maritimeheritageapp/resources/Heritage/shi/139/t_13 91189b1.JPG

Item name: Pincham's Sawmill

Location:			Warrumbungle			
Address:		Planning:	Northern			
Suburb/nearest town:	Baradine 2396					
Local govt area: State:			Baradine Baradine			
Other/former names:						
Area/group/complex:		Group	ID:			
Aboriginal area:	Gamilaroi					
Curtilage/boundary:						
Item type:	Built Group: Forestry and Timber Industry	Category: Sawm	uill			
Owner:						
Admin codes:	Code 2:	Code 3:				
Current use:	Abandoned					
Former uses:	Sawmill					
Assessed significance:	Local Endorsed s	ignificance:				
	Pincham's Sawmill has direct associations with the Pincham family, and particularly with Bruce and Roy (Gollagher) Pincham. It was the last sawmill operating in Baradine and the first to be powered by electricity. The mill is generally recognised in the Town of Baradine as relic of the once very active forest industries that were the backbone of the town's economy.					
	The sawmill possesses a high level of local historical and historical assoc moderate level of local social significance, rarity and representativeness. integrity.	-				

SHI number 1391190 Study number

Item name: Pincham's Sawmill

Location:

Warrumbungle

Historical notes The precise date at which the Pincham family became involved in the sawmilling industry has been long of provenance: forgotten by their descendants, but what is known that Jim Pincham and his brother Bill owned and operated a sawmill in Coonabarabran for some years prior to Jim's death with typhoid in 1896. What happened next is uncertain, but it seems that Jim's wife, Sarah, and her brother in law did not get on, and for the next several years the main source of income for Sarah and her family was what she made by dressmaking and later running a boarding house in Coonabarabran. However Jim and Sarah's eldest son, Alf, apparently worked in the Coonabarabran mill so that when, probably in 1909, Sarah managed to buy her brother in law's share and have the mill moved to a property near Baradine, Alf was able to help her to operate it. Her other sons, Bruce and Roy (otherwise known as Gollagher) worked with him as they were old enough. After setting up the mill a couple of times on private property the Pincham family moved north into the scrub, and in 1930 bought part of Kenebri from John Miller where they established themselves more permanently. Called Milliwindi, the mill remained in operation there for many years thereafter, but the family firm continued to expand, first buying a mill that Billy Proctor owned about two miles north of Baradine, then setting up a more substantial sawmill on the outskirts of Baradine. This was the first sawmill in the district to be run by electricity. The extension of the electricity scheme to the township if Baradine, first envisaged in 1935, was finally achieved by May 1938, and Sarah Pincham and her family saw it as the practical way to go. According to Norman Pincham, Sarah's Grandson, freezing works were also established on the mill site, providing ice for both individual customers and the local stores. The house that stands on the site was built as a residence for Roy (Gollagher) Pincham and his wife Cladis. According to Sarah's granddaughter, June Deans, they lived there for many years, raising their family before moving on. The last of the Pincham family to operate the Baradine mill was Sarah's Grandson Harold. The mill was burnt out and rebuilt several times over the years. The last occasion was in 1979. It was never rebuilt. The Milliwindi sawmill was already closed. The Pincham sawmilling dynasty had run its course. Themes: National theme State theme Local theme 3. Economy Forestry **Designer:** Pincham family Builder: Pincham family Year started: 1920 Year completed: Circa: Yes Physical description: The sawmill site is abandoned and overgrown with grasses and weeds. Identifiable buildings include the gable-roofed sawmill structure and two outbuildings. Abandoned machinery, including a boiler, is scattered around the site. **Physical condition** level Physical condition: The mill is abandoned. The site is considered to have a moderate level of archaeological potential. Archaeological potential level: Archaeological potential Detail: **Modification dates:**

	Item name:	Pincham's Sawr	nill					
	Location:					Warrun	nbungle	
ĺ		bushfire. The ongo that the site of the	- It is recognised that the remaining structure of the mill is extremely fragile and subject to damage from bushfire. The ongoing management of the mill site should focus on maintenance of the existing fabric to ensure that the site of the mill structure is cleared of vegetation to minimise the impact of fires. The surviving buildings should be fully recorded before any decisions are taken regarding their future.					
	Management:	Management cat	-	Managemen	-			
	Further comments:							
	Criteria a): [Historical significance]		-	e 1930s until the 1990s. A s a high level of local hist	-	erating in Baradine	e and the	
	,			tions with the Pincham fa vel of local historical asso		with Bruce and R	oy	
	Criteria c): [Aesthetic/ Technical significance]	Pincham's Sawmi	ll has little aesthetic	e significance.				
	Criteria d): [Social/Cultural significance]							
	Criteria e): [Research significance]	Pincham's Sawmill has little technical/research significance.						
	Criteria f): [Rarity]	Pincham's Sawmill is one of a number of remaining sawmill complexes in the region. It has a moderate local level of rarity.						
	Criteria g): [Representative]	Pincham's Sawmi	ll is representative of	of the once very active log	gging and milling ind	ustry of the Pilliga	Forest.	
I	ntactness/Integrity:	Pincham's Sawmil	l has a moderate lev	vel of integrity.				
	References:	Author Hadfield, J.		Title Pincham's Sawmill in E	Baradine		Year 2006	
	Studies:	Author Ray Christison Peter Duggan		bran Shire (former) Herit ngle Shire Community Ba		Number	Year 2006 2018	
	Parcels:	Parcel code	Lot number 1	Section number	Plan code DP	Plan number 669353		
	Latitude:	-30.953322			Longitude: 14	9.073286		
	Location validity:			SI	patial accuracy:			

This report was produced using the State Heritage Inventory application provided by the Heritage Division, Office of Environment and Heritage

Item name: Pincham's Sawmill

Location:	Warrum				rumbungle	
Map name:				Map scale:		
AMG zone:	8736-S		Easting: 979		Northing: 735	5
Listing:	Name		Title Heritage study		Number	ListingDate
Data entry:	Data first entered:	30/10/2007	Data updated:	06/10/2018	Sta	tus: Completed

SHI number 1391190 Study number

Item name: Pincham's Sawmill

Location:

Warrumbungle

Image:



Caption:	Pincham's Sawmill
Copy right:	Warrumbungle Shire Council
Image by:	Peter Duggan
Image date:	23/01/2018
Image number:	
Image url:	http://www.environment.nsw.gov.au/maritimeheritageapp/resources/Heritage/shi/WebAP P/345c069b0ee394346cdb021d2487d252ab7.JPG
Thumbnail url:	http://www.environment.nsw.gov.au/maritimeheritageapp/resources/Heritage/shi/WebAP P/Thumb_test345c069b0ee394346cdb021d2487d252ab7.JPG
r	

SHI number 1391190 Study number

Item name: Pincham's Sawmill

Location:

Warrumbungle



Caption:	Pincham's Sawmill, viewed from the south west, c.2005
Copy right:	Warrumbungle Shire Council
Image by:	Ray Christison
Image date:	
Image number:	
Image url:	http://www.environment.nsw.gov.au/maritimeheritageapp/resources/Heritage/shi/139/139 1190b1.JPG
Thumbnail url:	http://www.environment.nsw.gov.au/maritimeheritageapp/resources/Heritage/shi/139/t_13 91190b1.JPG
T	

SHI number 1391190 Study number

Item name: Pincham's Sawmill

Location:

Warrumbungle



Caption:	Pincham's Sawmill, viewed from the west, c.2005
Copy right:	Warrumbungle Shire Council
Image by:	Ray Christison
Image date:	
Image number:	
Image url:	http://www.environment.nsw.gov.au/maritimeheritageapp/resources/Heritage/shi/139/139 1190b2.JPG
Thumbnail url:	http://www.environment.nsw.gov.au/maritimeheritageapp/resources/Heritage/shi/139/t_13 91190b2.JPG
Image	

SHI number 1391190 Study number

Item name: Pincham's Sawmill

Location:

Warrumbungle



Caption:Abandoned boiler at Pincham's Sawmill, c.2005Copy right:Warrumbungle Shire CouncilImage by:Ray ChristisonImage date:Image date:Image url:http://www.environment.nsw.gov.au/maritimeheritageapp/resources/Heritage/shi/139/139
1190b3.JPGThumbnail url:http://www.environment.nsw.gov.au/maritimeheritageapp/resources/Heritage/shi/139/t_13
91190b3.JPG

SHI number 1390208 Study number Heritage Day 12

Warrumbungle

Item name: Pine Ridge Homestead and Stables

Location: 272 Homestead Road Leadville 2843

Address:	272 Homestead Road			Planning:	Northern
Suburb/nearest town:				i imming.	
Local govt area: State: Other/former names:	e			Parish: County:	Narangarie Napier
Area/group/complex:				Group	ID:
Aboriginal area:	Gamilaroi				
Curtilage/boundary:					
Item type:	Built	Group:	Farming and Grazing	Category: Homes	stead Complex
Owner:					
Admin codes:	(Code 2:		Code 3:	
Current use:	Homestead complex				
Former uses:	Homestead complex				
Assessed significance:	State		Endorsed s	significance:	
	An outstanding pastoral homestead, developing from an early Victorian residence into a grand late Victorian homestead whose appearance is largely due to alterations designed by William Lamrock, Architect in 1899 for J. A. Buckland. The house is a magnificent stone residence, exceptional in its detail, especially the fine windows with coloured leadlighting, the elaborate stencilled interiors, the expansive verandahs and set within a garden landscape. The garden contains many remnant plants from the Victorian period. Pine Ridge was the home of an early racing (trotters and pacers) stud. It later became the inland home of the retired Rear Admiral of the Australian Naval Fleet D. C. Wells.				

SHI number 1390208 Study number Heritage Day 12

Item name: Pine Ridge Homestead and Stables

Location: 272 Homestead Road Leadville 2843

Warrumbungle

Historical notes The earliest information on Pine Ridge Station is that the area on the south of the Coolaburragundy River was of provenance: held by William Lawson under part of the Lagoons and Talbragar runs while George Cox held various sections north of the river. William Lawson later acquired freehold of this section. Cox did not apply for freehold as he was seeking land further north, but it is believed that he did establish a run and sheep yards near the present Pine Ridge homestead site. Lawson constructed several shepherd huts on the Lagoons and Talbragar runs.

David Watt Snr. acquired Pine Ridge Station in 1862, the grant being issued on 18th December, 1867. In 1863 he had purchased Ulinda station near Binnaway. It is believed that David built the first Pine Ridge homestead as it is documented that he and his wife spent their final years there, he passed away in 1879, and she following one year later.

George Henry Cox acquired Pine Ridge Station from the Watt estate in 1884. Besides having been for a number of years a member of the State Parliament he was regarded as the 'grand old man' of the pastoral industry and the father of the Upper House. He passed away in 1901 age 78 years. His manager at Pine Ridge Station for a number of years was George Stewart who is credited with being responsible for the initial development of the mines at Leadville.

John Arthur Buckland from Wonbobbie Station rear Warren purchased the Pine Ridge property in 1899 for £40,750. At the time it had 37,000 sheep, 500 cattle and 69 horses. Buckland brought with him the stud of trotting horses that he had established at Wonbobbie. At Pine Ridge he laid out a half-mile trotting track and constructed elaborate stables for 30 horses. The Mudgee Guardian of 28th November, 1899 records that he had placed an order with Nivens Sawmill at Spring Ridge for 36,000 feet of hardwood timber. The same issue also states that substantial improvements were planned to the station homestead. The wings and back portions were to be pulled down and rebuilt on a elaborate scale. William Lamrock (1863-1953), architect of Orange, was placed in charge of the work. When completed in May 1901 the homestead had 26 rooms, many with open fire places and stained glass windows. It included a large kitchen, pantry, maids quarters, several verandahs and a look-out tower. Extensive gardens were laid out towards the end of 1901 and a professional gardener was engaged.

While the homestead was being enlarged the Bucklands lived at the Denison Town Hotel then part of Pine Ridge property. The homestead was constructed of sandstone blocks quarried at nearby Hannah's Bridge. When the homestead was completed the Bucklands moved back to Pine Ridge taking the blacksmith shop and the hotel oven with them.

The Sydney Mail of 4th January, 1905 reported that:

'Every morning the Pine Ridge trotting track is a busy scene, for there is always many horses. In active work to replenish Mr Buckland's establishments at Randwick and in Christchurch in New Zealand. There is always a squad of youngsters to be taught the way they should go in harness. The Pine Ridge trotters are famous for their perfect manners and true action, which of course, reflects the highest credit on the master of stud. Besides being a producer of standard harness horses. Mr. Buckland breeds thoroughbreds and beautiful shorthorn cattle. He is also an eminent raiser of poultry, pigeons, parrots, dogs and deer, turkeys being a specialty with him.'

In 1905, Pine Ridge Station contained an area of 46,000 acres extending from the Coolaburragundy River to a little north of Butheroe Creek, plus 5640 acres of land leased from the Lawson Estate. The previous year Mr. Buckland had to surrender 10,618 acres of crown land to be thrown open for selection. The Buckland's close friends were the Nevells of Botheroe and Mumbedah and May Nevell tells how their wagons went to Sydney each year to obtain their annual supplies from the merchant Thomas Buckland, father of J. A Buckland.

In 1909 the State Government resumed 7784 acres of Buckland's land under the Closer Settlement Act. Ten years later the balance of the Pine Ridge property was acquired for Closer and Soldier Settlement, being broken up into 30 blocks, ranging in size from 2400 acres for the homestead down to 240 acres on the black soil.

The Pine Ridge homestead lot in 1925 was allocated to Arthur John Wilson; Subsequent owners being - 1929, Oliver James Nash; 1930, John Oswald McAlister; 1951, Reginald Charles Barlow; 1953, Hilton George Greenhalgh; 1970, Wallace Graham Greenhalgh; 1970, Colin Henry Parkinson; 1976, Rear Admiral D.C. Wells

SHI number 1390208 Study number Heritage Day 12

Item name: Pine Ridge Homestead and Stables

Location: 272 Homestead Road Leadville 2843

Warrumbungle

and Mrs J. M. A. Wells.

Buckland left Pine Ridge in 1919 and he bought the Clydesdale property at Marsden Park, where he carried out extensive improvements including the construction of brick stables and the laying down of a cork trotting track.

Buried on Pine Ridge Station is Fritz, one of the greatest trotters to race in Australia. Fritz was dropped as a colt on Wonbobbie Station near Warren, the sire being Vancleve and the dame, Fraulein. Vancleve was the first trotter to reduce the time for a mile to 2 minutes and 28 seconds. Fritz made his name when in 1896 when he trotted the mile in 2 minutes and 14.8 seconds. In 1899 he lowered the record in New Zealand to 2 minutes and 13 seconds, a record which was not broken until 1939. Fritz retired from racing on Pine Ridge and died from cancer

in August 1911.

More recent owners of Pine Ridge Station included Rear Admiral D. C. Wells (1918-1983), who served on various ships during World War II following graduation from the RAN college in 1936. He later served as the Deputy Chief of Naval Staff in 1970-71 and commanded the Australian, New Zealand, United Kingdom (ANZUK) naval forces from 1971-73. His final posting was as the Flag Officer commanding the Australian Fleet during the period February 1974-November 1975 after which he retired from the RAN.

Themes:	National theme 3. Economy	State theme Pastoralism	Local theme
	8. Culture	Sport	
	9. Phases of Life	Persons	
	8. Culture	Creative endeavour	
Designer:	William Lamrock		

Builder: C. W. May

Year started: 1862

Year completed: 1901

Circa: No

Physical description: The house is outstanding in its design and aesthetic appeal, constructed in dimensioned stone in the Late Victorian era. The house features wide hipped roofs with vented Dutch gables, separately supported verandah roofs, with a decorative gable announcing the entry doors. The formal sides of the house and verandahs face the garden and feature, next to the main entrance door, a two storeyed pele or stone look-out tower. A tiny winding timber spiral staircase leads to the tower floor above. Here the windows are tall timber framed casement windows that look out on the garden below. The wide spacious verandahs on two sides are supported on elaborately turned timber posts and fretwork above featuring turned timber spindles. The main front door is glazed with side lights and fanlights in etched glass with Pine Ridge in leadlight writing.

Windows are timber framed and many are shuttered along the verandah side. Internally in the formal sitting rooms these windows feature a deep bay window with casement sashes, a central pair of French doors, and curved timber fretwork decorating the internal entry to the bay. Windows of these bays include fine coloured and leadlight glazing. Attractive timber framed screen doors with cross bracing are hung to each outside door.

The whole approach to the house and gardens was once very different from what it is today. Surface brick drains lead from the side vehicular gates and mark the old carriage way. Remnants of the river washed pebbles that lined the coach road are just visible in the now grassed track. A more elaborate and formal entry once led from the lower section of the garden. The garden contains many old plantings including two Buxus, presumeably relics of old hedges, irises, large poppies and oleanders, mixed with newer garden beds or roses and other flowing shrubs. In the distance native trees mingle with yucca plants. On the Northern side of the drive near the gates are African olive trees, originally part of a bordering hedge.

The stables building about 100 metres from the homestead has a stone main entry façade and returns, then a timber framed and timber lined rear section with highlight windows.

Physical condition level:

SHI number 1390208 Study number Heritage Day 12

Warrumbungle

Item name: Pine Ridge Homestead and Stables

Location: 272 Homestead Road Leadville 2843

Physical condition Archaeologica potential level	1		
Archaeological potential Detail:			
Modification dates:	Early construction circa 1862, but the Lamrock in 1899.	he house today gained its appearance from the work of Architect W	illiam
	- At some time have drawn up a Consassistance is available for this work.	g should be placed on the NSW State Heritage Register. servation Management Plan. For places of State significance, mone Speak to the local Heritage Advisor. ling or place shall be taken as being the homestead and stone stable	-
Management:	Management category	Management name	
Further comments:			
Criteria a): [Historical significance]	by George Cox (1795-1868) in the 1	with early pastoral exploration in the area. The property was first ta 830s. The property was later acquired by David Watt Snr. in 1862, stead, and then by George Henry Cox (1824-1901) in 1884.	-
[Historical	The homestead and stables has impor who carried out the extensive alterati	stead date from 1899 when J. A. Buckland owned the property. rtant associations with a number of men of note including J. A. Buc ons to the homestead and constructed the stone stables in 1899-190 of note; D. C. Wells, Rear Admiral of the Australian Naval Fleet.	-
		n Lamrock (1863-1953), architect of Orange. Pine Ridge is an outst ad with extensive alterations carried out in 1899-1901.	tanding
Criteria d): [Social/Cultural significance]			
Criteria e): [Research significance]			
Criteria f): [Rarity]			
Criteria g): [Representative]	Pine Ridge is representative of the gr	rander homestead complexes of the late Nineteenth Century.	
ntactness/Integrity:			
References:	Author Roy Cameron	Title Pine Ridge Station	Year 2005
	Mr. Burke	Seventh Assembly First Session 28/02/95 Parliamentary Record	1995

Date:

This report was produced using the State Heritage Inventory application provided by the Heritage Division, Office of Environment and Heritage

.

. . . .

....

....

...

т.

SHI number 1390208 Study number Heritage Day 12

Item name:	Pine Ridge Hom	estead and Sta	bles			
Location:	272 Homestead R	oad Leadville 28	43		Warrum	bungle
Studies:	Author	Title			Number	Year
	Hickson & Camer	con Coolah	Shire Community Based I	Heritage Study	Heritage Day 1	2 2004
	Peter Duggan	Warrum	bungle Shire Community	Based Heritage Stud	dy	2018
Parcels:	Parcel code	Lot number 96	Section number	Plan code DP	Plan number 40618	
Latitude:	-31.98456			Longitude:	149.538365	
Location validity:				Spatial accuracy:		
Map name:				Map scale:		
AMG zone:			Easting:		Northing:	
Listing:	Name		Title Heritage study			ListingDate 08/09/2005
Data entry:	Data first entered:	21/12/2004	Data updated:	25/10/2018	Status:	Completed

SHI number 1390208 Study number Heritage Day 12

Item name: Pine Ridge Homestead and Stables

Location: 272 Homestead Road Leadville 2843

Warrumbungle

Image:



Caption:	Pine Ridge Station Homestead - front view
Copy right:	B.J. Hickson
Image by:	B.J. Hickson
Image date:	22/12/2004
Image number:	
Image url:	http://www.environment.nsw.gov.au/maritimeheritageapp/resources/Heritage/shi/139/139
	0208b1.jpg
Thumbnail url:	http://www.environment.nsw.gov.au/maritimeheritageapp/resources/Heritage/shi/139/t_13
	90208b1.jpg

Image:



Caption: Pine Ridge Station Homestead - Originally the front approach side Copy right: B.J. Hickson Image by: B.J. Hickson Image date: 22/12/2004 Image number:

SHI number 1390208 Study number Heritage Day 12

Item name: Pine Ridge Homestead and Stables

Location: 272 Homestead Road Leadville 2843

Warrumbungle

 Image url:
 http://www.environment.nsw.gov.au/maritimeheritageapp/resources/Heritage/shi/139/139

 0208b2.jpg

 Thumbnail url:
 http://www.environment.nsw.gov.au/maritimeheritageapp/resources/Heritage/shi/139/t_13

 90208b2.jpg

Image:



 Caption:
 Pine Ridge Station Homestead

 Copy right:
 B.J. Hickson

 Image by:
 B.J. Hickson

 Image date:
 Image unber:

 Image url:
 http://www.environment.nsw.gov.au/maritimeheritageapp/resources/Heritage/shi/139/139

 O208b3.jpg
 http://www.environment.nsw.gov.au/maritimeheritageapp/resources/Heritage/shi/139/t_13

 90208b3.jpg
 http://www.environment.nsw.gov.au/maritimeheritageapp/resources/Heritage/shi/139/t_13

SHI number 1390208 Study number Heritage Day 12


Item name: Pine Ridge Homestead and Stables

Location: 272 Homestead Road Leadville 2843

Warrumbungle



Caption:	Pine Ridge Station Homestead
Copy right:	B.J. Hickson
Image by:	B.J. Hickson
Image date:	22/12/2004
Image number:	
Image url:	http://www.environment.nsw.gov.au/maritimeheritageapp/resources/Heritage/shi/139/139
	0208b4.jpg
Thumbnail url:	http://www.environment.nsw.gov.au/maritimeheritageapp/resources/Heritage/shi/139/t_13 90208b4.jpg



Caption: Pine Ridge Station Homestead - Internal view

SHI number 1390208 Study number Heritage Day 12

Warrumbungle

Item name: Pine Ridge Homestead and Stables

Location: 272 Homestead Road Leadville 2843

Copy right:	B.J. Hickson
Image by:	B.J. Hickson
Image date:	22/12/2004
Image number:	
Image url:	http://www.environment.nsw.gov.au/maritimeheritageapp/resources/Heritage/shi/139/139 0208b5.jpg
Thumbnail url:	http://www.environment.nsw.gov.au/maritimeheritageapp/resources/Heritage/shi/139/t_13 90208b5.jpg

Date: 25/10/2018 Full report P This report was produced using the State Heritage Inventory application provided by the Heritage Division, Office of Environment and Heritage

SHI number 5066610 Study number

Warrumbungle

Item name: Police Residence (former)

Location: 96 John Street Coonabarabran 2357

Address:	96 John Street		Planning: N	orthern	
uburb/nearest town:	Coonabarabran 2357				
Local govt area:	Warrumbungle		Parish: C	oonabarabran	
State: Dther/former names:	NSW		County: G	owen	
Area/group/complex:			Group II).	
Aboriginal area:	Gamilaroi		Group II		
Curtilage/boundary:	Guillingon				
Item type:	Built	Group: Law Enforcement	Category: Staff Ac	commodation	
Owner:	Duit	Group: Eus Emorecinem	Cutegory. Summe	commodution	
Admin codes:		Code 2:	Code 3:		
Current use:					
	Police residence				
ssessed significance:		Endo	rsed significance:		
Statement of					
	building. The building was later and the building was restored. A A police presence was felt early	n 1880. Sargent Nies was possibly t condemned for demolition in the 1 t the rear formerly was the stable y in Coonabarabran's history with a so	960s but fortunately the order ard and stables. small force stationed at the se	er was reversed ettlement in 1857.	
	Their headquarters was in Dubbo at the time. In charge of the small band was Chief Constable Charles The with Constables Helens and Goldsmith assisting. They lived in the police barracks, a small timber slab hut west of the town, rented from William Field for 40 pounds a year. At this time there was no lock-up. Drun were usually shackled to a gum tree until they sobered up. William Field's stable served as a lock-up until permanent one was built. The court and watch-house with cells was constructed late in 1860. Following th survey and sale of land in 1860 Coonabarabran was declared a village.				
Over the next twenty years a number of officers in charge at Coonabarabran included Senior Cons Ward, who was murdered by Sam Poo, Australia's first and only Chinese bushranger, at Barney's I Senior Constable John Peter Ewing was then the next officer, and served in Coonabarabran for alm when he transferred to Gunnedah in 1884.				's Reef in 1865.	
	National theme	State theme	Local the	eme	
Themes:		T 1 1			
Themes:	7. Governing	Law and order	Police res	sidence	
		Law and order Accommodation	Police res	sidence	
Designer:	7. Governing		Police res	sidence	
	7. Governing4. Settlement			sidence ca: No	

This report was produced using the State Heritage Inventory application provided by the Heritage Division, Office of Environment and Heritage

SHI number 5066610 Study number

Warrumbungle

Item name: Police Residence (former)

Location: 96 John Street Coonabarabran 2357

Graham, S. and Poole, B.

Physical condition level					
Physical condition Archaeologica potential level	1				
Archaeologica potential Detail Modification dates:	:				
	 The building should be managed in a way that ensures its ongoing structural and aesthetic integrity. The ongoing management of the building should focus on maintenance of the existing fabric to ensure that it is weatherproof and free of destructive pests. Replacement of building fabric, if required, should ideally be undertaken with elements of matching materials and profiles. 				
Management:	-	Management name			
Further comments:					
Criteria a): [Historical significance]	The former police residence is significant as evidence of Coonabarabran's past importance as a law and order centre within the region.				
· · · · · · · · · · · · · · · · · · ·	The former police residence is associated with Theo Nies, an early police sargent in Coonabarabran and is also associated with other police officers who had resided here.				
[Aesthetic/	The former police residence is a good example of a Late Victorian Italianate style dwelling constructed of painted brickwork with hipped roof clad in corrugated steel. It makes a substantial contribution to the northern end of the main street at the approach to the bridge over the Castlereagh River.				
Criteria d): [Social/Cultural significance]					
Criteria e): [Research significance]					
Criteria f): [Rarity]					
Criteria g): [Representative]	It is representative of police residences constructed throughout regional NSW in the late Nineteenth Century.				
Intactness/Integrity:	Highly intact exterior.				
References:	Pickette, J. and Campbell, M.	Title Coonabarabran as it was in the beginning	Year 1983		
	Pickette, J.	Coonabarabran as time goes by	2010		

Coonabarabran

Item name: Police Residence (former) Location: 96 John Street Coonabarabran 2357 Warrumbungle Studies: Author Title Number Year Parcels: Parcel code Lot number Section number Plan code Plan number 7034 DP 1002144 Latitude: -31.272371 Longitude: 149.276543 Spatial accuracy: Location validity: Map name: Map scale: AMG zone: Easting: Northing: Listing: Name Title Number ListingDate

Data entry: Data first entered: 04/10/2018

Data updated: 03/11/2018

Status: Completed

SHI number 5066610 Study number

Item name: Police Residence (former)

Location: 96 John Street Coonabarabran 2357

Warrumbungle



Caption:	Police Residence (former), view looking north west
Copy right:	Warrumbungle Shire Council
Image by:	Peter Duggan
Image date:	20/11/2017
Image number:	
Image url:	http://www.environment.nsw.gov.au/maritimeheritageapp/resources/Heritage/shi/WebAP
	P/3455bfeaa92272d46feb2fc3bd3d1c940cc.JPG
Thumbnail url:	http://www.environment.nsw.gov.au/maritimeheritageapp/resources/Heritage/shi/WebAP P/Thumb_test3455bfeaa92272d46feb2fc3bd3d1c940cc.JPG

SHI number 5066605 Study number

Warrumbungle

Item name: POW Built Ramp

Location: off Brooks Road Box Ridge 2795

Address:	off Brooks Road		Planning: Northern
uburb/nearest town:	Box Ridge 2795		
Local govt area: State: Dther/former names:	-		Parish: Cookabingie County: Napier
			Crown ID:
rea/group/complex:	Comilorei		Group ID:
Aboriginal area:	Gamilaroi		
Curtilage/boundary:			
Item type:	Built	Group: Farming and Grazing	Category: Gate
Owner:			
Admin codes:		Code 2:	Code 3:
Current use:			
	Stock grid/ramp		
ssessed significance:			ed significance:
significance:	undertaken by Italian Prisoners	of War (POWs) during their internme	ificant as evidence of the farm work ent in Australia during World War II. The
Historical notes	POW built ramp is a good exam boundary fence lines to prevent Italian POWs who were employ During World War II thousands forces and sent to POW camps a Australia received 18,000 Italian Australian farms it was devised About 100 Italian POWs were se vicinities of Baradine, Bugaldie, accommodation by the property these men were sent back to the return to Australia.	ple of a concrete ramp, or stock grid, stock from passing along a road. The ed on farms in the district during the of Italian Prisoners of War (POWs) round the world including Australia, n POW who were first interred in can to place POWs to carry out farm and ent to work on farms throughout the Purlewaugh and the Timor Valley. owner and they were visited by the a POW camps before being returned to	ent in Australia during World War II. The typically constructed in Australia at ramp has associative significance with later stages of the war. were captured by Australian and Allied India, South Africa and Ceylon (Sri Lanl nps. Due to the shortage of men on construction work throughout the country Coonabarabran district including the The POWs were to be paid and provided urmy on a weekly basis. When the war end o Italy. Some former POWs decided to
Historical notes	POW built ramp is a good exam boundary fence lines to prevent Italian POWs who were employ During World War II thousands forces and sent to POW camps a Australia received 18,000 Italian Australian farms it was devised About 100 Italian POWs were s vicinities of Baradine, Bugaldie accommodation by the property these men were sent back to the return to Australia. The POW built ramp off Brooks impression left on the eastern sid	ple of a concrete ramp, or stock grid, stock from passing along a road. The ed on farms in the district during the of Italian Prisoners of War (POWs) round the world including Australia, POW who were first interred in can to place POWs to carry out farm and ent to work on farms throughout the Purlewaugh and the Timor Valley. owner and they were visited by the a POW camps before being returned to Road, Box Ridge was constructed in de wall of the ramp. The inscription r	ent in Australia during World War II. The typically constructed in Australia at ramp has associative significance with later stages of the war. were captured by Australian and Allied India, South Africa and Ceylon (Sri Land nps. Due to the shortage of men on construction work throughout the country Coonabarabran district including the The POWs were to be paid and provided army on a weekly basis. When the war end o Italy. Some former POWs decided to
Historical notes of provenance:	POW built ramp is a good exam boundary fence lines to prevent Italian POWs who were employ During World War II thousands forces and sent to POW camps a Australia received 18,000 Italian Australian farms it was devised About 100 Italian POWs were se vicinities of Baradine, Bugaldie accommodation by the property these men were sent back to the return to Australia. The POW built ramp off Brooks impression left on the eastern sid It is believed Ciro Natullo return State Library of New South Wal	ple of a concrete ramp, or stock grid, stock from passing along a road. The ed on farms in the district during the of Italian Prisoners of War (POWs) round the world including Australia, n POW who were first interred in can to place POWs to carry out farm and ent to work on farms throughout the Purlewaugh and the Timor Valley. To owner and they were visited by the a POW camps before being returned to Road, Box Ridge was constructed in de wall of the ramp. The inscription r hed to Australia as a collection of his es in 1991 as part of the Italians in N	ent in Australia during World War II. The typically constructed in Australia at ramp has associative significance with later stages of the war. were captured by Australian and Allied India, South Africa and Ceylon (Sri Lanl nps. Due to the shortage of men on construction work throughout the country Coonabarabran district including the The POWs were to be paid and provided urmy on a weekly basis. When the war end of Italy. Some former POWs decided to n 1945. This is evident by a signed reads: 'Natullo Ciro P. OF W. 1945'. photographs were presented by him to the few South Wales project.
Historical notes of provenance:	POW built ramp is a good exam boundary fence lines to prevent Italian POWs who were employ During World War II thousands forces and sent to POW camps a Australia received 18,000 Italian Australian farms it was devised About 100 Italian POWs were s vicinities of Baradine, Bugaldie accommodation by the property these men were sent back to the return to Australia. The POW built ramp off Brooks impression left on the eastern side It is believed Ciro Natullo return	ple of a concrete ramp, or stock grid, stock from passing along a road. The ed on farms in the district during the of Italian Prisoners of War (POWs) round the world including Australia, POW who were first interred in can to place POWs to carry out farm and ent to work on farms throughout the Purlewaugh and the Timor Valley. owner and they were visited by the a POW camps before being returned to Road, Box Ridge was constructed in de wall of the ramp. The inscription r	ent in Australia during World War II. The typically constructed in Australia at ramp has associative significance with later stages of the war. were captured by Australian and Allied India, South Africa and Ceylon (Sri Lanl nps. Due to the shortage of men on construction work throughout the country Coonabarabran district including the The POWs were to be paid and provided urmy on a weekly basis. When the war endo to Italy. Some former POWs decided to n 1945. This is evident by a signed reads: 'Natullo Ciro P. OF W. 1945'. photographs were presented by him to th
Historical notes of provenance:	POW built ramp is a good exam boundary fence lines to prevent Italian POWs who were employ During World War II thousands forces and sent to POW camps a Australia received 18,000 Italian Australian farms it was devised About 100 Italian POWs were se vicinities of Baradine, Bugaldie accommodation by the property these men were sent back to the return to Australia. The POW built ramp off Brooks impression left on the eastern sid It is believed Ciro Natullo return State Library of New South Wal	ple of a concrete ramp, or stock grid, stock from passing along a road. The ed on farms in the district during the of Italian Prisoners of War (POWs) round the world including Australia, n POW who were first interred in can to place POWs to carry out farm and ent to work on farms throughout the Purlewaugh and the Timor Valley. To owner and they were visited by the a POW camps before being returned to Road, Box Ridge was constructed in de wall of the ramp. The inscription r hed to Australia as a collection of his es in 1991 as part of the Italians in N	ent in Australia during World War II. The typically constructed in Australia at ramp has associative significance with later stages of the war. were captured by Australian and Allied India, South Africa and Ceylon (Sri Lanl nps. Due to the shortage of men on construction work throughout the country Coonabarabran district including the The POWs were to be paid and provided urmy on a weekly basis. When the war end of Italy. Some former POWs decided to n 1945. This is evident by a signed reads: 'Natullo Ciro P. OF W. 1945'. photographs were presented by him to the few South Wales project.
Historical notes of provenance: Themes: Designer:	POW built ramp is a good exam boundary fence lines to prevent Italian POWs who were employ During World War II thousands forces and sent to POW camps a Australia received 18,000 Italian Australian farms it was devised About 100 Italian POWs were se vicinities of Baradine, Bugaldie accommodation by the property these men were sent back to the return to Australia. The POW built ramp off Brooks impression left on the eastern sid It is believed Ciro Natullo return State Library of New South Wal	ple of a concrete ramp, or stock grid, stock from passing along a road. The ed on farms in the district during the of Italian Prisoners of War (POWs) round the world including Australia, n POW who were first interred in can to place POWs to carry out farm and ent to work on farms throughout the Purlewaugh and the Timor Valley. To owner and they were visited by the a POW camps before being returned to Road, Box Ridge was constructed in de wall of the ramp. The inscription r hed to Australia as a collection of his es in 1991 as part of the Italians in N	ent in Australia during World War II. The typically constructed in Australia at ramp has associative significance with later stages of the war. were captured by Australian and Allied India, South Africa and Ceylon (Sri Lanl nps. Due to the shortage of men on construction work throughout the country Coonabarabran district including the The POWs were to be paid and provided urmy on a weekly basis. When the war end of Italy. Some former POWs decided to n 1945. This is evident by a signed reads: 'Natullo Ciro P. OF W. 1945'. photographs were presented by him to the few South Wales project.

SHI number 5066605 Study number

Item name:	POW Built Ramp	
Location:	off Brooks Road Box Ridge 2795	Warrumbungle
Physical description:	The POW built ramp is a stock grid constructed of splayed concrete side walls and retain depression below the natural level of the ground. The side walls, approximately 3 ft. high and approximately 150mm thick. The depth of the depression is roughly 3 ft. The walls a bearers are still extant and would originally have supported cross timbers forming the grid	n, are of poured concrete re 2m apart. Two timber
Physical condition		oncrete was setting. The
level: Physical condition Archaeologica potential level:	: I	
Archaeological potential Detail: Modification dates:		
	Continue to maintain the ramp in good order.Continue to record and research this place's history.The curtilage or setting of the ramp shall be taken as being the ramp itself and 10 metres	around.
Management:	Management category Management name	
Further comments:		
Criteria a): [Historical significance]	The POW built ramp off Brooks Road, Box Ridge is historically significant as evidence of undertaken by Italian Prisoners of War (POWs) during their internment in Australia during	
	The ramp has associative significance with Italian POWs who were employed on farms in later stages of the war.	the district during the
Criteria c): [Aesthetic/ Technical significance]	The POW built ramp is a good example of a concrete ramp, or stock grid, typically construct boundary fence lines to prevent stock from passing along a road.	ucted in Australia at
Criteria d): [Social/Cultural significance]		
Criteria e): [Research significance]		
Criteria f): [Rarity]	The POW built ramp is very rare in the area. It has a high level of rarity as an extent evid infrastructure constructed by Italian POW during World War II.	ence of agricultural
Criteria g): [Representative]		
Intactness/Integrity:		

SHI number 5066605 Study number

Item name: POW Built Ramp

Location:	off Brooks Road Box Ridge 2795 W			Warru	mbungle	
References:	Author Pickette, Joy		Title Coonabarabran: As T	Time Goes By		Year 2010
Studies:	Author Peter Duggan	Title Warrumbu	ingle Shire Community	Based Heritage Stu	Number dy	Year 2018
Parcels:	Parcel code	Lot number	Section number	Plan code	Plan number	
Latitude:	-31.405107			Longitude:	149.50895	
Location validity:				Spatial accuracy:		
Map name:				Map scale:		
AMG zone:			Easting:		Northing:	
Listing:	Name	1	ſitle		Number	ListingDate
Data entry:	Data first entered:	04/10/2018	Data updated:	28/11/2018	Statu	s: Completed

SHI number 5066605 Study number

Page 4 of 5

Item name: POW Built Ramp

Location: off Brooks Road Box Ridge 2795

Warrumbungle

Image:



POW Built Ramp, view looking north
Warrumbungle Shire Council
Peter Duggan
08/08/2018
http://www.environment.nsw.gov.au/maritimeheritageapp/resources/Heritage/shi/WebAP
P/345879ded5fe5dc4267951b17a96e209067.JPG
http://www.environment.nsw.gov.au/maritimeheritageapp/resources/Heritage/shi/WebAP
P/Thumb_test345879ded5fe5dc4267951b17a96e209067.JPG

SHI number 5066605 Study number

Item name: POW Built Ramp

Location: off Brooks Road Box Ridge 2795

Warrumbungle



Caption:	POW Built Ramp, detail of POW signature
Copy right:	Warrumbungle Shire Council
Image by:	Peter Duggan
Image date:	08/08/2018
Image number:	
Image url:	http://www.environment.nsw.gov.au/maritimeheritageapp/resources/Heritage/shi/WebAP
	P/345e8914928d5dd46da9a32fc67a24c3c54.JPG
Thumbnail url:	http://www.environment.nsw.gov.au/maritimeheritageapp/resources/Heritage/shi/WebAP
	P/Thumb_test345e8914928d5dd46da9a32fc67a24c3c54.JPG

SHI number 1391191 Study number

Warrumbungle

Item name: Purlewaugh Cricket Ground

Location: 2815 Purlewaugh Road Purlewaugh 2357

Address:	2815 Purlewaugh Road		Planning: Northern	
Suburb/nearest town:	Purlewaugh 2357			
Local govt area: State:	e		Parish: Purlewaugh County: Napier	
Other/former names:				
Area/group/complex:			Group ID:	
Aboriginal area:	Gamilaroi			
Curtilage/boundary:				
Item type:	Built G	Group: Recreation and Entertainment	Category: Cricket Pitch/ Ground	
Owner:				
Admin codes:	С	ode 2:	Code 3:	
Current use:	Cricket Ground			
Former uses:	Cricket Ground			
ssessed significance:	Local	Endorsed si	gnificance:	
	the closer settlement activities occ	The Purlewaugh Cricket Ground has a moderate level of historical significance at a local level. It is symbolic on the closer settlement activities occurring in the Purlewaugh area during the early 20th century. The cricket round is set in a copse of relict eucalyptus adjoining local paddocks.		
	 association and aesthetic significance. It also has a high local level of representativeness and integrity, moderate level of rarity. Historical notes The area around Purlewaugh was first settled by Europeans in the 1830s. Edward Cox's run of Ulamar the adjoining Tarawindi covered much of the area now known as Purlewaugh. The last two decades of nineteenth century saw the movement of settlers into country that had been ignored by the earlier paster Allan Young noted that large stations were formed on the black soil plains of the Curlewis region to ru and cattle. The early settlers ignored the heavily timbered red soil country. Eventually farmers from Vis southern New South Wales bought blocks of previously unimproved land 'very cheap'. 		Edward Cox's run of Ulamambri and hugh. The last two decades of the en ignored by the earlier pastoralists. s of the Curlewis region to run sheep y. Eventually farmers from Victoria a	
	the properties Napier, Ulan and U took place in 1902 and additional district community facilities, inclu	I the Purlewaugh area until immediately lamambri were subdivided for soldier so blocks were separated and sold in 1914 uding a store began to be developed in P urlewis later moved westwards to farm i	ettlement. The first Uliman subdivision -1915. As families moved into the rurlewaugh. (Carney) Young noted the	
	Albert Sullivan, settler and later P			
	led the development of a number of (Conomy).	resident of the Coonabarabran Shire, be of community facilities, including the P		
	(Conomy). Sporting facilities have long been popular with communal cricket gr		urlewaugh Mechanics Institute ong community. Cricket has long bee The atmospheric cricket pitch in a bu	

Item name:	Purlewaugh Cricket C	Fround		
Location:	2815 Purlewaugh Road	Purlewaugh 2357		Warrumbungle
Themes	• National theme 8. Culture	State th Sport	eme	Local theme
Designer:	Various			
Builder:	Various			
Year started:	1920 Y	'ear completed:		Circa: Yes
Physical description:			he road reserve of Main Road No a circular cricket pitch, picnic tal	
Physical condition level:				
Physical condition:	The property and its stru	ctures are generally in a fai	r condition.	
Archaeological potential level: Archaeological		ological potential.		
potential Detail: Modification dates:				
management:	-	ing management of the cric	by Warrumbungle Shire Counci ket ground should focus on main	
Management:	Management category		anagement name	
Further comments:				
Criteria a): [Historical significance]	the closer settlement acti	vities occurring in the Purl	el of historical significance at a le ewaugh area during the early 20th porting and social facilities for th	n century. It is also an
	The cricket ground has as level of local historical as		augh community and its cricket to	eams. It has a moderate
Criteria c): [Aesthetic/ Technical significance]			relict eucalyptus adjoining local a moderate level of local aestheti	
Criteria d): [Social/Cultural significance]	-	-	social significance at a local level 30 years and has hosted numerous	
Criteria e): [Research significance]	The Purlewaugh Cricket	Ground has little technical/	research significance.	
Criteria f): [Rarity]	The cricket ground has a hub throughout its life.	moderate level of rarity. If	has managed to retain its intende	ed function as a community

SHI number 1391191 Study number

Item name:	Purlewaugh Cri	cket Ground				
Location:	2815 Purlewaugh	Road Purlewaug	h 2357		Warrum	bungle
Criteria g): [Representative]	e e		representative of the endo vity and endeavour. It has			
Intactness/Integrity:	e	ricket Ground ret	ains a high degree of inte	grity.		
References:	Author Conomy, G. Allan Roger Youn;	g	Title The Story of NX388 From the top of the h		Eugene Sullivan Darouble' & 'Napier', (Year 1992
	Carney, C.		Memoirs of C.N. Car	rney, 1970 Golden J	ubilee Album	1970
Studies:	Author Ray Christison	Title Coonaba	arabran Shire (former) He	ritage Study	Number	Year 2006
Parcels:	Parcel code	Lot number	Section number	Plan code	Plan number	
Latitude: Location validity:	-31.346441			Longitude: Spatial accuracy:	149.550094	
·	Tambar Springs			Map scale:	1:50 000	
AMG zone:			Easting: 426	-	Northing: 290	
Listing:	Name		Title Heritage study		Number	ListingDate
Data entry:	Data first entered:	30/10/2007	Data updated:	26/10/2018	Status:	Completed

SHI number 1391191 Study number

Item name: Purlewaugh Cricket Ground

Location: 2815 Purlewaugh Road Purlewaugh 2357

Warrumbungle

Image:



Caption:	Purlewaugh Cricket Ground, view looking east
Copy right:	Warrumbungle Shire Council
Image by:	Peter Duggan
Image date:	08/02/2018
Image number:	
Image url:	http://www.environment.nsw.gov.au/maritimeheritageapp/resources/Heritage/shi/WebAP
	P/345e99dd9dd9779492292210d5d9fdf3daa.JPG
Thumbnail url:	http://www.environment.nsw.gov.au/maritimeheritageapp/resources/Heritage/shi/WebAP P/Thumb_test345e99dd9dd9779492292210d5d9fdf3daa.JPG

SHI number 1391191 Study number

Item name: Purlewaugh Cricket Ground

Location: 2815 Purlewaugh Road Purlewaugh 2357

Warrumbungle



Caption:	Purlewaugh Cricket Ground, view looking west at amenities buildings.
Copy right:	Warrumbungle Shire Council
Image by:	Peter Duggan
Image date:	08/02/2018
Image number:	
Image url:	http://www.environment.nsw.gov.au/maritimeheritageapp/resources/Heritage/shi/WebAP
	P/345dea9386fa5214ef6a59efc3d80ee4a9d.JPG
Thumbnail url:	http://www.environment.nsw.gov.au/maritimeheritageapp/resources/Heritage/shi/WebAP
	P/Thumb test345dea9386fa5214ef6a59efc3d80ee4a9d.JPG

SHI number 1391191 Study number

Item name: Purlewaugh Cricket Ground

Location: 2815 Purlewaugh Road Purlewaugh 2357

Warrumbungle



Caption:	Purlewaugh Cricket Ground, c.2006
Copy right:	Warrumbungle Shire Council
Image by:	Ray Christison
Image date:	
Image number:	
Image url:	http://www.environment.nsw.gov.au/maritimeheritageapp/resources/Heritage/shi/139/139 1191b1.JPG
Thumbnail url:	http://www.environment.nsw.gov.au/maritimeheritageapp/resources/Heritage/shi/139/t_13 91191b1.JPG
Image:	

SHI number 1391191 Study number

Item name: Purlewaugh Cricket Ground

Location: 2815 Purlewaugh Road Purlewaugh 2357

Warrumbungle



Caption:	Purlewaugh Cricket Ground, c.2006
Copy right:	Warrumbungle Shire Council
Image by:	Ray Christison
Image date:	
Image number:	
Image url:	http://www.environment.nsw.gov.au/maritimeheritageapp/resources/Heritage/shi/139/139 1191b2.JPG
Thumbnail url:	http://www.environment.nsw.gov.au/maritimeheritageapp/resources/Heritage/shi/139/t_13 91191b2.JPG

SHI number 1391192 Study number

Item name: Purlewaugh Mechanics Institute

Location:	Purlewaugh Road Purlewaugh	2357			Warrumbungle
Address:	Purlewaugh Road			Planning:	Northern
Suburb/nearest town:	Purlewaugh 2357				
Local govt area:	Warrumbungle			Parish:	Purlewaugh
State:	NSW			County:	Napier
Other/former names:	Purlewaugh Hall				
Area/group/complex:				Group	DID:
Aboriginal area:	Gamilaroi				
Curtilage/boundary:					
Item type:	Built	Group:	Community Facilities	Category: Mech	anics' Institute
Owner:					
Admin codes:		Code 2:		Code 3:	
Current use:	Community Hall				
Former uses:	Community Hall				
Assessed significance:	Local		Endors	ed significance:	
	The Purlewaugh Mechanics Institute is symbolic of the closer settlement activities occurring in the Purlewaugh area during the early 20th century. The hall also contains elements of the community memory of the Purlewaugh district, including the Long Ridge School World War II honour roll. The hall is a community-built public structure that combines the traditions of rural hall design with elements of the Interwar Bungalow style. Its dutch gabled roof is unique among community halls in the district. It has been the focus of activity for the Purlewaugh community for over 80 years and has hosted numerous community celebrations. It also has direst associations with the Purlewaugh CWA. The hall has a high level of local aesthetic and social significance and a high local level of representativeness				

and integrity. It also has a moderate level of local historical and historical association significance and rarity.

Date: 28/10/2018 Full report This report was produced using the State Heritage Inventory application provided by the Heritage Division, Office of Environment and Heritage

SHI number 1391192 Study number

Item name: Purlewaugh Mechanics Institute

Location: Purlewaugh Road Purlewaugh 2357

Warrumbungle

	Allan Young noted that large stations wer and cattle. The early settlers ignored the h		ast two decades of the by the earlier pastoralists. rlewis region to run sheep ly farmers from Victoria and				
	Large runs appear have dominated the Purlewaugh area until immediately after World War I. During the 1920s the properties Napier, Ulan and Ulamambri were subdivided for soldier settlement. The first Uliman subdivision took place in 1902 and additional blocks were separated and sold in 1914-1915. As families moved into the district community facilities, including a store, began to be developed in Purlewaugh. (Carney) Young noted that the families who had moved to Curlewis later moved westwards to farm in the Ulamambri-Purlewaugh district. (Young)						
	Albert Sullivan, settler and later President of the Coonabarabran Shire, began take an interest in local politics. He called a public meeting to form a progress society in 1914/15 and instigated moves to build a hall at Purlewaugh. The hall was constructed by the members of the progress society. (Conomy)						
	The Purlewaugh CWA was formed in 193 Mechanics Institute.	1 and a separate hall was constructed adja	cent to the Purlewaugh				
	The Purlewaugh Mechanics Institute was a focus for community activities throughout the 20th century. The hall was built with a ticket window and projection box and has served as a cinema and concert hall. It was also the venue for community events such as the send-off for serviceman Ronald Sullivan when he left to serve overseas with the 8th Division AIF in 1941 (Conomy). The hall was also used as a central point at which parachutes were made during World War II.						
	The hall contains elements of community Ridge School after its closure.	memory including the World War II honor	ur roll relocated from Long				
Themes:	National theme 8. Culture	State theme Social institutions	Local theme				
	4. Settlement	Towns, suburbs and villages					
Designer:	Unknown						
Builder:	Unknown						
Year started:	1918Year completed:	1935	Circa: Yes				
Physical description:	Purlewaugh hall consists of two main struct weatherboards. The buildings are connected hall, which has a gabled roof, contains a k	ed by a covered walkway. Each has a corru					
	The larger building carries a sign reading "Purlewaugh Mechanics Institute". This building has a Dutch gabled roof. It contains a stage, wings and dressing rooms. A ticket window is located to the east of the front entrance. An entry vestibule extends from the front of the hall. A projection box is located above the vestibule.						
Physical condition level:	The World War II honour roll from Long	Ridge School has been relocated to the hall	l.				
Physical condition: Archaeological potential level:	The property and its structures are general	ly in very good condition.					
Archaeological potential Detail:							

Page 3 of 9

Item name:	Purlewaugh Mechanics Institute					
Location:	Purlewaugh Road Purlewaugh 2357 Warrumbungl					
Iodification dates:		projection box at the front of the building – 1920s.				
	Mechanics Institute hall lined in masonite and weatherboards, possibly in the 1950s.					
	Both buildings have had new roofs fitte					
	Entry doors replaced with glazed alumi The CWA Hall has been re-stumped in					
Recommended		build be managed by Warrumbungle Shire Council as a communi	tv hall.			
	The ongoing management of the building should focus on maintenance of the existing fabric to ensure that the all is weatherproof and free of destructive pests. Replacement of building fabric, if required, should be ndertaken with elements of matching materials and profiles.					
Management:	Management category	Management name				
urther comments:						
Criteria a):	The Purlewaugh Mechanics Institute ha	s a moderate level of historical significance at a local level. It is				
[Historical	symbolic of the closer settlement activity	ties occurring in the Purlewaugh area during the early 20th centu	ıry. The			
significance]		nunity memory of the Purlewaugh district, including the Long Ri	idge			
	School World War II honour roll.	Complete the interval of the local sector of the Devil	4			
Criteria b):		of former Purlewaugh resident and Coonabarabran Shire Preside of local historical association significance.	ent			
association	Albert Sumvan. It has a moderate level	or local instolical association significance.				
significance]						
8 1						
Criteria c):	The hall has a high level of local aesthe	tic significance as a community-built public structure that combi	ines the			
[Aesthetic/	-	ents of the Interwar Bungalow style. Its dutch gabled roof is unio	que			
Technical	among community halls in the district.					
significance]						
Criteria d):	The Purlewaugh Mechanics Institute ha	s a high level of social significance at a local level. It has been t	he focu			
[Social/Cultural	-	ity for approximately 80 years and has hosted numerous commu				
significance]	celebrations. It also has direst association	ons with the Purlewaugh CWA. The hall continues to have an ac	tive			
	-	o ensure its ongoing role as a centre for community.				
Criteria e):	The Purlewaugh Mechanics Institute ha	s little technical/research significance.				
[Research						
significance]						
Criteria f):	The hall has a moderate level of rarity	It has managed to retain its intended function as a community h	ub			
[Rarity]	throughout its life, and continues to pro-		uo			
	-	-				
Criteria g):	-	representative of the endeavours of newly established communit				
[Representative]		and endeavour. It is also representative of the style of communit a. It has a high level of local significance in this regard.	ty			
actness/Integrity.	The Purlewaugh Mechanics Institute ret					
acticss/integrity.	The Furlewaugh Weenames institute fet	ans a light degree of integrity.				
References:		Title	Year			
		Purlewaugh CWA Going 59 years	1990			
	-	Memoirs of C.N. Carney, 1970 Golden Jubilee Album	1970			
	-	The Story of NX38835 Corporal Ronald Eugene Sullivan				
		From the top of the hill – The story of 'Darouble' & 'Napier', (1992			
	Athol Pickette	Purlewaugh Mechanics Institute	2005			

Item name:	Purlewaugh Mechanics Institute						
Location:	Purlewaugh Road	Purlewaugh Road Purlewaugh 2357 Warrumbungle					
Studies:	Author Ray Christison Peter Duggan		abran Shire (former) He ungle Shire Community		Number dy	Year 2006 2018	
Parcels:	Parcel code	Lot number	Section number	Plan code	Plan number		
Latitude:	-31.34371			Longitude:	149.50667		
Location validity:				Spatial accuracy:			
Map name:	Tambar Springs			Map scale:	1:50 000		
AMG zone:	8835-II&III		Easting: 386		Northing: 295		
Listing:	Name		Fitle Heritage study		Number	ListingDate	
Data entry:	Data first entered:	30/10/2007	Data updated:	28/10/2018	Statu	s: Completed	

SHI number 1391192 Study number

Item name: Purlewaugh Mechanics Institute

Location: Purlewaugh Road Purlewaugh 2357

Warrumbungle

Image:



Caption:	Purlewaugh Mechanics Institute, view looking north east
Copy right:	Warrumbungle Shire Council
Image by:	Peter Duggan
Image date:	24/01/2018
Image number:	
Image url:	http://www.environment.nsw.gov.au/maritimeheritageapp/resources/Heritage/shi/WebAP P/345648ed73d8ba549f6a9eb3ded7c824e0f.jpg
Thumbnail url:	http://www.environment.nsw.gov.au/maritimeheritageapp/resources/Heritage/shi/WebAP P/Thumb_test345648ed73d8ba549f6a9eb3ded7c824e0f.jpg
Imaga	

SHI number 1391192 Study number

Item name: Purlewaugh Mechanics Institute

Location: Purlewaugh Road Purlewaugh 2357

Warrumbungle



Caption:	Purlewaugh Mechanics Institute, view looking north at the CWA hall
Copy right:	Warrumbungle Shire Council
Image by:	Peter Duggan
Image date:	24/01/2018
Image number:	
Image url:	http://www.environment.nsw.gov.au/maritimeheritageapp/resources/Heritage/shi/WebAP P/345b339e6907d994b96b835e54c98b9c849.jpg
Thumbnail url:	http://www.environment.nsw.gov.au/maritimeheritageapp/resources/Heritage/shi/WebAP P/Thumb_test345b339e6907d994b96b835e54c98b9c849.jpg
Image	

SHI number 1391192 Study number

Item name: Purlewaugh Mechanics Institute

Location: Purlewaugh Road Purlewaugh 2357

Warrumbungle



Caption:	Purlewaugh Mechanics Institute, view looking north at Mechanics Institute hall
Copy right:	Warrumbungle Shire Council
Image by:	Peter Duggan
Image date:	24/01/2018
Image number:	
Image url:	http://www.environment.nsw.gov.au/maritimeheritageapp/resources/Heritage/shi/WebAP P/3453b1e1c95c7954f549c6fdcd569b996c4.jpg
Thumbnail url:	http://www.environment.nsw.gov.au/maritimeheritageapp/resources/Heritage/shi/WebAP P/Thumb_test3453b1e1c95c7954f549c6fdcd569b996c4.jpg
Image	

SHI number 1391192 Study number

Item name: Purlewaugh Mechanics Institute

Location: Purlewaugh Road Purlewaugh 2357

Warrumbungle



Caption:	Purlewaugh Mechanics Institute, looking north, c.2005
Copy right:	Warrumbungle Shire Council
Image by:	Ray Christison
Image date:	
Image number:	
Image url:	http://www.environment.nsw.gov.au/maritimeheritageapp/resources/Heritage/shi/139/139 1192b1.JPG
Thumbnail url:	http://www.environment.nsw.gov.au/maritimeheritageapp/resources/Heritage/shi/139/t_13 91192b1.JPG
Imaga	

SHI number 1391192 Study number

Item name: Purlewaugh Mechanics Institute

Location: Purlewaugh Road Purlewaugh 2357

Warrumbungle



Caption:	Purlewaugh Mechanics Institute, looking north, c.2005
Copy right:	Warrumbungle Shire Council
Image by:	Ray Christison
Image date:	
Image number:	
Image url:	http://www.environment.nsw.gov.au/maritimeheritageapp/resources/Heritage/shi/139/139 1192b2.JPG
Thumbnail url:	http://www.environment.nsw.gov.au/maritimeheritageapp/resources/Heritage/shi/139/t_13 91192b2.JPG

SHI number 1390146 Study number Heritage Day 5

Warrumbungle

Item name: Queensborough Park Rotunda

Location: Queensborough Street Coolah 2843

Address:	Queensborough Street			Plannin	g: Northern
Suburb/nearest town:	Coolah 2843				
Local govt area: State: Other/former names:	-				h: Coolah y: Napier
Area/group/complex:				Gro	up ID:
Aboriginal area:	Gamilaroi				
Curtilage/boundary:					
Item type:	Built	Group:	Parks, Gardens and Trees	Category: Bar	ndstand/Rotunda
Owner:					
Admin codes:		Code 2:		Code 3:	
Current use:	Abandoned				
Former uses:	Bandstand, shelter, servery				
Assessed significance:	Local		Endorsed s	significance:	
Statement of significance:	A very rare Victorian style band	d rotunda.			

SHI number 1390146 Study number Heritage Day 5

Item name: Queensborough Park Rotunda

Location: Queensborough Street Coolah 2843

Warrumbungle

Historical notesQueensborough Park is situated on the southern side of the Town of Coolah, which is the Parish of Coolah,of provenance:County of Napier. It fronts Queensborough Street, which forms part of the Coolah-Neilrex Road. Oliver's Gully
which flows into the Coolaburragundy River cuts through the middle of the Park. On several occasions during
extreme heavy down pours the gully has flooded part of the Park.

The first area of the park containing a little over 16 acres was notified on 12th December, 1885, about 20 years prior to the formation of the former Coolah Shire Council. It is interesting to note that prior to the 1885 gazettal this 16 acres was part of a temporary common, notified in 1866, stretching from the present Coolah Common down to the Coolaburragundy River. In 1900 an area on the eastern side of the park, a shade over 2 acres was added attached to the park, which gave it access also from New Street. The last additions were attached to the park in 1915 by the closing of adjoining streets on the southern and western side of this recreational ground.

It is assumed that upon gazettal in 1885, the park would have been under the control and management of public trustees appointed by the Lands Department from local citizens. Apparently by 1905 management by trustees had collapsed. The Coolah Shire Council was inaugurated in 1905 and on 24th October, 1906 the Council was appointed trustee. The Council may have been assisted in the early years by a local Committee in the running of the park.

The park was at one time extensively used as it was the only sporting field in the town. The existing well used sporting field at the other end of town did not come into existence until the 1950s, about 55 years after the gazettal of Queensborough Park.

Cricket was the most extensive sport played in the park This sport was still being played in the park in the 1970s. There has also been horse and pony events and even an attempt made to establish an annual show. Unfortunately, part of the park becomes rather boggy in wet weather, and although this disadvantage could be rectified no local organisation has been prepared to tackle the task.

The Park Rotunda was constructed early in 1907. However, its erection did not please the local scribe for he wrote in the Mudgee Guardian of 16th May, 1907: 'A few months ago we had a small pavilion erected in the park, but needless to say, it is absolutely useless, and is better suited to the racecourse as a judges box. Such is the work of those who presume they know what is wanted.' However, the public did not agree and despite the fact it had neither a wooden or concrete floor, it was used by the Coolah Town Band as bandstand for week-end and holiday appearances. After World War II the Easter Monday Sports Day was revived and the Rotunda served as a servery and bar.

In the early 1960s a local go-cart dub was formed, and on most week-ends the Park was used for go-cart racing. The Club intended to obtain from the Lands Department, with the consent of the local council, a special lease over an area of the Park set aside for go-cart racing. Their proposal envisaged bitumenising a track, the construction of safety fences, and other amenities for the public. No works were carried out and the Club was abandoned in May, 1964.

When the use of the park decreased the Council leased the area on an annual basis for grazing purposes. The public still had the legal right to use the Park. To prevent stock damage to the Rotunda, the Coolah Lions Club fenced the surrounds of the structure in c.2000.

Themes:	National theme		State theme	Local theme
Designer:				
Builder:				
Year started:		Year completed:	1900	Circa: Yes

SHI number 1390146 Study number Heritage Day 5

Page 3 of 8

		Intituas
Item name:	Queensborough Park Rotunda	
Location:	Queensborough Street Coolah 2843	Warrumbungle
Physical description:	Once a sporting park, today appears to be unused. The Rotunda is a small structure The park is a large open field with advanced trees around the edge. Two cricket pit Rotunda itself is a hexagon shaped plan supported on 6 outer posts and a central po- finial that penetrates the roof line. The posts at the outside are 5 sided, with a flat fi- central post has six sides. The roof which is high pitched at approx. 40 degrees, is of is corroded and trade marked 'Redcliffe'. A collar tie stretches across the structure were once supported on wider timber stumps, but most are now very deteriorated. The bare earth. This structure was often used as a band stand.	tches lay in the field. The ost supporting a tall timber ace towards the centre. The clad in corrugated iron which keeping it plumb. The posts
Physical condition level:	Very old pepper trees stand nearby. The nearest with a girth in excess of 5 metres. Fair	
Physical condition: Archaeological potential level:		
Archaeological potential Detail: Modification dates:		
management:	- Continue to maintain. - The curtilage or setting of this site that this refers to, for purposes of listing where being the place as described and an area of 20 metres around it.	applicable shall be taken as
Management:	Management category Management name	
Further comments:		
[Historical	The Queensborough Park rotunda, constructed 1907, has historical significance as p Park, designated 1885, which up until 1955, was the towns public recreation ground Century the rotunda was used as a bandstand, shelter and servery during sporting er	ds. During the Twentieth
Criteria b): [Historical association significance]		
Criteria c): [Aesthetic/ Technical significance]		
Criteria d): [Social/Cultural significance]		
Criteria e): [Research significance]		
Criteria f): [Rarity]		

SHI number 1390146 Study number Heritage Day 5

Item name: Queensborough Park Rotunda

Location: Queensborough Street Coolah 2843

Warrumbungle

Criteria g): [Representative]

Intactness/Integrity:

References:	Author Roy Cameron		Title History of Coolah- Q	ueensborough Park	Rotunda	Year 2005
Studies:	Author Hickson & Camer	Title ron Coolah S	Shire Community Based F	Heritage Study	Number Heritage Day 5	Year 2004
Parcels:	Parcel code	Lot number 7028	Section number	Plan code DP	Plan number 1061329	
Latitude:	-31.829777			Longitude:	149.707056	
Location validity:				Spatial accuracy:		
Map name:				Map scale:		
AMG zone:			Easting:		Northing:	
Listing:	Name		Title Heritage study			ListingDate 08/09/2005
Data entry:	Data first entered:	04/11/2004	Data updated:	24/10/2018	Status	: Completed

SHI number 1390146 Study number Heritage Day 5

Page 5 of 8

Item name: Queensborough Park Rotunda

Location: Queensborough Street Coolah 2843

Warrumbungle

Image:



Caption:	Band Rotunda - Coolah
Copy right:	B.J. Hickson
Image by:	B.J. Hickson
Image date:	26/10/2004
Image number:	
Image url:	http://www.environment.nsw.gov.au/maritimeheritageapp/resources/Heritage/shi/139/139 0146b1.jpg
Thumbnail url:	http://www.environment.nsw.gov.au/maritimeheritageapp/resources/Heritage/shi/139/t_13 90146b1.jpg

SHI number 1390146 Study number Heritage Day 5

Item name: Queensborough Park Rotunda

Location: Queensborough Street Coolah 2843

Warrumbungle



Caption:	roof frame detail on the Park rotunda
Copy right:	B.J. Hickson
Image by:	B.J. Hickson
Image date:	26/10/2004
Image number:	
Image url:	http://www.environment.nsw.gov.au/maritimeheritageapp/resources/Heritage/shi/139/139 0146b2.jpg
Thumbnail url:	http://www.environment.nsw.gov.au/maritimeheritageapp/resources/Heritage/shi/139/t_13 90146b2.jpg

SHI number 1390146 Study number Heritage Day 5

Item name: Queensborough Park Rotunda

Location: Queensborough Street Coolah 2843

Warrumbungle



Caption:	Large pepper trees near Park Rotunda
Copy right:	B.J. Hickson
Image by:	B.J. Hickson
Image date:	26/10/2004
Image number:	
Image url:	http://www.environment.nsw.gov.au/maritimeheritageapp/resources/Heritage/shi/139/139
	0146b3.jpg
Thumbnail url:	http://www.environment.nsw.gov.au/maritimeheritageapp/resources/Heritage/shi/139/t_13
	90146b3.jpg

SHI number 1390146 Study number Heritage Day 5

Item name: Queensborough Park Rotunda

Location: Queensborough Street Coolah 2843

Warrumbungle



Caption:	View looking south west towards the rotunda across Queensborough Park
Copy right:	Warrumbungle Shire Council
Image by:	Peter Duggan
Image date:	11/02/2018
Image number:	
Image url:	http://www.environment.nsw.gov.au/maritimeheritageapp/resources/Heritage/shi/WebAP
	P/345e572bfb5e50d4d76becb6a0a5a15460e.JPG
Thumbnail url:	http://www.environment.nsw.gov.au/maritimeheritageapp/resources/Heritage/shi/WebAP
	P/Thumb_test345e572bfb5e50d4d76becb6a0a5a15460e.JPG

SHI number 1390110 Study number

Warrumbungle

Item name: Regal Theatre (former)

Location: 62 Bolaro Street Dunedoo 2844

Local gott are: Warunbungle Pariski: Bidaro SW SW County: Lincoln her/former annes: vardgroup/complet: Group D: vafgroup/complet: Varduri Group D: vardingebounde: Varduri State urtilegebounde: Built Group : Recreation and Entertnimmet Category: Theatre Owner: Andinia code: Code 2: Code 3: Current use: Antique store Tomer theatre Tomer theatre Statement of Constructed in 1937, the former Dunedoo Theatre is a good example of an Art Deco style theatre building significance: Constructed of face brickwork with a high, stepped parapet and rendered Ant Deco fine motifs. It is located on a correr site and is a prominent building within the stretescape. Hatterie and the apprecisation on the GM. The gala opening by Councillor S. Yeo was attended by a very large crowd. Anay events were soon held in the theatre with a grand annual concert by the pupils of the St. Joseph's Convent, Dunedoo very any posed awary in May, 1942. He was born in Offringen, Switzerland in 1854, and worked as a blacksmith and wheelyright. He came to Australia in 1884, and took got an interest in the later and and and owned as a blacksmith and wheelyright. He came to Australia in 1854, and aud ourde or australy for the streestere. Ner out an target the thedit is licence until 1970. It is currently run as an antique strut. Joseph's Australia in 1854, and worked as	Location.	62 Bolaro Street Dunedo	₩ 20 44	warrumbungie	
StateNSWCounty: Lincolnther/former namesImage: State	Address:	62 Bolaro Street		Planning: Northern	
StateNSWCounty: LincolnDitter/former namesVirea/group/completsGroup ID:Aboriginal areaWiraljuriCurtilage/boundary:Item typeBuiltGroup: Recreation and EntertainmentCategory: TheatreOwner:Code 2:Code 3:Current useAntique storeCode 3:Code 3:Former usesformer theatreFormer tressGroup: Recreation and EntertainmentCategory: TheatreStatement ofConstructed in 1937, the former Dunedoo Theatre is a good example of an Art Deco style theatre building constructed of face brickwork with a high, stopped parapet and rendered Art Deco fin motifs. It is located on a correr site and is a prominent building within the streestcape.Historical noteThe former Regal Theatre was opend on Thursday 7th October, 1937. In attendance was Mr. H. Glen, a correr site and is a prominent building within the streestcape.Historical noteThe former Regal Theatre was opend on Thursday 7th October, 1937. Films shown at the theatre of "Loce, 1/fe and Laughter" at the theatre on Tuesday, 14th Decomber, 1937. Films shown at the theatre of "Loce, 1/fe and Laughter" at the theatre on Tuesday, 14th Decomber, 1937. Films shown at the theatre on Australia in 1884, and took up an interest in the land and owned various properties for investment (Mudgee Guardian, 28th May, 1942).There:Name endite silence until 1970. It is currently run as an antiques store.Divideout court of the of the Regal Theatre and readient of Binnaway passed away in May, 1942. He was been in Offringen, Switzerfand in 1884, and worked as a blacksmith and wheelwrighth. He came to Australia in 1884, and took u	uburb/nearest town:	Dunedoo 2844			
Deterformer name: interformer name: Area/group/complex: Group interformer name: Aboriginal area: Viradjuri Correliage/boundary: Built Rent ny: Built Built Group: Recreation and Entertainment Andmin code: Code 2: Corrent us: Andmin code: Corrent us: Code 3: Corrent us: Code 1: Statement of Gonstructed in 1937, the former Dunedoo Theatre is a good example of an Art Deco style theatre building onstructed of face brickwork with a high, stepped parapet and rendered Art Deco style theatre building onstructed on face brickwork with a high, stepped parapet and rendered Art Deco style theatre building onstructed for face brickwork with a high, stepped parapet and rendered Art Deco style theatre building onstructed for face brickwork with a high, stepped parapet and rendered Art Deco style theatre building onstructed for face brickwork with a high, stepped parapet and rendered Art Deco style theatre building onstructed for face brickwork with a high, stepped parapet and rendered Art Deco fin motifs. It is located on a correr stile and is a prominent building within the streetscape. Bittorical nots: Hormer Regal Theatre was opened on Thursday 7th October, 1937. Finatendance was Mr. H. Glen, a da alaughter" at the theatre on Tuseday, 14th December, 1937. Finatendance was and the parapet fast in the theatre on Tuseday, 14th December, 1937. Finatendance was and anal to do the presented "Love, 14th December, 1937. Finatendance was and anal to do the presented "Love, 14th December, 1937. Finatendance was and anal to do the anal analytic at the theatre on Tuseday, 14th December, 1937. Finatendance and was and to do the analytic at the theatre on Tuseday, 14th December, 1937. Finatendance </td <td>Local govt area:</td> <td>Warrumbungle</td> <td></td> <td>Parish: Bolaro</td> <td></td>	Local govt area:	Warrumbungle		Parish: Bolaro	
verkejroup/ompionelise Group ID: Aboriginal are: Viradjuri: Curtilage/bounduri Built Group: Recreation and Entertainment Category: Theatre Moniton code: Code 2: Code 3: Code 3: Current ve: Admine code: Code 1: Code 3: Statement do: Constructed on In937, the former Duneeloo Theater is a good example of an Art Deco style theatre building significance: Constructed on face brickwork with a high, stepped parapet and rendered Art Deco fin monifs. It is located on an for provenau: Statement do: Constructed on face brickwork with a high, stepped parapet and rendered Art Deco fin monifs. It is located on an of provenau: Many events were soon held in the theatre with a grand annual concert by the pupils of the St. Joseph's Convent, Dunedoo occurring on the 6th of December and the Dunedoo Musical and Dramatic Ubup resented "Son Francesco' starring Clark Gable and "The Perfect Specimen' starring Errori Flynn. Albert Zimmerli, owner of the Regal Theatre, and resident of Binanway passed away in May, 1942. He was born in of Ofringen, Switzerland in 1854, and worked as a blacksmith and wheel-wright. He came to Australia in 1884, and worked as a blacksmith and wheel-wright. He came to Australia in 1884, and worked us a blacksmith and wheel-wright. He came to Australia in 1884, and worked us a blacksmith and wheel-wright. He came to Australia in 1884, and worked us a blacksmith and wheel-wright. He came to Australia in 1884, and worked us a blacksmith and wheel-wright. He came to Australia in 1884, and worked us a blacksmith		NSW		County: Lincoln	
Aboriginal area: Wirdjuri Curtilage/boundary: Built Group: Recreation and Entertainment Category: Theatre Owner: Admin codes: Code 2: Code 3: Admin codes: Antique store Code 3: Code 3: Sessed significance: Icoral to the theatre Code 3: Code 3: Sessed significance: Costructed in 1937, the former Dunedoo Theatre is a good example of an Art Deco style theatre building significance: Constructed of face brickwork with a high, stepped parapet and rendered Art Deco fin motifs. It is located on a corner site and is a prominent building within the stretescape. Historrical notes: The former kegal Theatre was opened on Thrusday. Th October, 1937. In attendance was Mr. H. Glen, a of provenance: representative from M.G.M. The gala opening by Councillor S. Yeo was attended by a very large crowd. Many events were soon held in the theatre with a grand annual concert by the pupils of the St. Joseph's Convent, Dunedoo occurring on the 6th of December and the Dunedoo Musical and Dramatic Uub presented "Love, Life and Langther" at the theatre on Tuscday. It the Dunedoo Musical and Dramatic Uub presented "Love, Life and Langther" at the theatre on Tuscday. It the Dunedoo Musical and Dramatic Uub presented "Love, Life and Langther" at the theatre on Tuscday. It the Dunedoo Musical and Dramatic Uub presented "Love, Life and Langther" at the theatre on Tuscday. It the Dunedoo Musical and Dramatic Uub presented "Love, Life and Langther" at the theatre on Tuscday. It the Dunedoo Musical and Dramatic Uub presented "Love, Li				C B	
uritidage.oundary: Item type: Built Group: Recreation and Entertainment Category: Theatre Owner: Code 2: Code 3: Code 3:<		TT 7' 1' '		Group ID:	
Item type: Built Group: Recreation and Entertainment Category: Theatre Owner: Admin codes: Code 2: Code 3: Current us: Antique store Endorsed significance: Constructed in 1937, the former Dunedoo Theatre is a good example of an Art Deco style theatre building significance: Statement of significance: Constructed in 1937, the former Dunedoo Theatre is a good example of an Art Deco style theatre building within the streetscape. Historical notes: The former Regal Theatre was opened on Thursday 7th October, 1937. In attendance was Mr. H. Glen, a correr stread is a prominent building within the streetscape. Historical notes: The former Regal Theatre was opened on Thursday 7th October, 1937. In attendance was Mr. H. Glen, a correr stread to the 6th of December and the Dunedoo Musical and Dramatic Club presented "Love, Life and Laughter" at the theatre on Tuesday, 14th December, 1937. Films shown at the theatre at the time included 'San Francisco' string Clark Gable and 'The Perfect Specimen' starring Errol Flynn. Albert Zimmerli, owner of the Regal Theatre, and resident of Binnaway passed away in May, 1942. He was born in Offringen, Switzerland in 1854, and worked as a blacksmith and wheedwright. He came to Australia in 1884, and took up an interest in the land and owned various properties for investment (Mudgee Guardian, 28th May, 1942). Theme: National theme State theme Local theme Disigner: Builde: State theme Local theme </td <td>0</td> <td>wiradjuri</td> <td></td> <td></td> <td></td>	0	wiradjuri			
Owner: Code 2: Code 3: Current use: Antique store Former use: former theatre sessed significance: Local Statement of constructed in 1937, the former Dunedoo Theatre is a good example of an Art Deco style theatre building significance: Statement of constructed in 1937, the former Dunedoo Theatre is a good example of an Art Deco fin motifs. It is located on a corner site and is a prominent building within the streetscape. Historical notes The former Regal Theatre was opened on Thursday 7th October, 1937. In attendance was Mr. H. Glen, a of provenance: of provenance: The former Regal Theatre was opened on Thursday, 14th December, 1937. Films shown at the theatre at the time included 'san Francisco' starring Clark Gable and The Perfect Specimen' starring Errol Flynn. Albert Zimmerli, owner of the Regal Theatre, and resident of Binnaway passed away in May, 1942. He was born in Oftringen, Switzerland in 1854, and worked as a blacksmith and wheelwright. He came to Australia in 1884, and took up an interest in the land and owned various properties for investment (Mudgee Guardian, 28th May, 1942). Protein: State theme Local theme Designer: State theme Local theme State theme Isolan theme Yare More Markee Marke					
Admin codes: Code 2: Code 3: Current use: Antique store Server use: Former use: Server use: Constructed in 1937, the former Dunedoo Theatre is a good example of an Art Deco style theatre building significance: Sessed significance: Constructed in 1937, the former Dunedoo Theatre is a good example of an Art Deco style theatre building significance: Historical notes: The former Regal Theatre was opened on Thursday 7th October, 1937. In attendance was Mr. H. Glen, a orpersentative from M.G.M. The gala opening by Courbillor S. Yeo was attended by a very large crowd. Many events wers soon held in the theatre with a grand annual concert by the pupils of the St. Joseph's Convent, Dunedoo cecurring on the 6th of December and the Dunedoo Musical and Dramatic Club presented "Love, Life and Laughter" at the theatre on Tuesday, 14th December, 1937. Films shown at the theatre at the time included 'San Francisco' starring Clark Gable and "The Perfect Specimen' starring Errol Flynn. Albert Zimmerli, owner of the Regal Theatre, and resident of Binnaway passed away in May, 1942. He was born of thr Ortsingen, Switzerland in 1854, and worked as a blacksmith and wheelwright. He came to Australia in 1884, and took up an interest in the land and owned various properties for investment (Mudgee Guardian, 28th May, 1942). Presentative Yar Complete: Circ in No Prosical descriptio: 1937 Yar Complete: Circ in No Paisdial descriptio: Instorned treade: AZ' (standing for Albert Zimmerli, who was the or		Built	Group: Recreation and Entert	ainment Category: Theatre	
Current use:Antique storeFormer uses:former theatresessed significance:LocalSessed significance:Constructed in 1937, the former Dunedoo Theatre is a good example of an Art Deco style theatre building significance:Statement of significance:Constructed in 1937, the former Dunedoo Theatre is a good example of an Art Deco style theatre building significance:Historical notesThe former Regal Theatre was opened on Thursday 7th October, 1937. In attendance was Mr. H. Glen, a of provenaceof provenace:The former Regal Theatre was opened on Thursday 7th October, 1937. In attendance was Mr. H. Glen, a of provenace:and Laughter? at the theatre on Tuesday, 14th December, 1937. Films shown at the theatre at the time included 'San Francisco' starring Clark Gable and 'The Perfect Specimen' starring Errol Flynn.Albert Zimmertli, owner of the Regal Theatre, and resident of Binnawap passed away in May, 1942. He was born in Oftringen, Switzerland in 1854, and worked as a blacksmith and wheelwright. He came to Australia in 1884, and took up an interest in the land and owned various properties for investment (Mudgee Guardian, 28th May, 1942).The Regal Theatre held its licence until 1970. It is currently run as an antiques store.Prosigner: Builder:State themeLocal themeState themeLocal themeState themeIbis former picture theatre, now an antique furniture store, is a large Intervar period Art Deco style building with a high stepped parapet with rendered and pained attached fins to the front façade. There are a few letters in relief on the parapet fins that read 'XZ' (standing for Albett Zimmerli who as the original owner) and '1					
Former uses:former theatreassessed significance:LocalEndorsed significance:Statement of significance:Constructed in 1937, the former Dunedoo Theatre is a good example of an Art Deco style theatre building constructed of face brickwork with a high, stepped parapet and rendered Art Deco in motifs. It is located on a correr site and is a prominent building within the streetscape.Historical node:Many events were soon held in the theatre with a grand annual concert by the pupils of the St. Joseph's Convent, Dunedoo occurring on the 6th of December and the Dunedoo Musical and Dramatic Club presented "Love, Life and Laughter" at the theatre on Tuesday, 14th December, 1937. Films shown at the theatre at the time included 'San Francisco' starring Clark Gable and "The Perfect Specimen' starring Errol Flynn.Albert Zimmerfl, owner of the Regal Theatre, and resident of Binnawap passed away in May, 1942. He was born and took up an interest in the land and owned various properties for investment (Mudgee Guardian, 28th May, 1942).Theme:Net Regal Theatre held its licence until 1970. It is currently run as an antiques store.Builder:Nisformer picture theatre, now an antique furniture store, is a large Intervar period Art Deco style building with a high stepped parapet with rendered and painted attached fins to the forti façade. There are a few letters in relief on the parapet firs that read 'A2' (standing for Albert Zimmerfl were are afew letters in relief on the parapet firs that read 'A2' (standing for Albert Zimmerfl were streed and painted attached firs to the forti façade. There are a few letters in relief on the parapet firs that read 'A2' (standing for Albert Zimmerfl who start eriginal on the side and relief on the parapet firs that read 'A2' (standing for Albert Zimmerfl who start erigi	Admin codes:		Code 2:	Code 3:	
sessed significance: Local Endorsed significance: sessed significance: Constructed in 1937, the former Dunedoo Theatre is a good example of an Art Deco fin motifs. It is located on a corner site and is a prominent building within the streetscape. Historical notes The former Regal Theatre was opened on Thursday 7th October, 1937. In attendance was Mr. H. Glen, a of provenance: of provenance: The former Regal Theatre was opened on Thursday 7th October, 1937. In attendance was Mr. H. Glen, a tepresentative from M.G.M. The gala opening by Councillor S. Yeo was attended by a very large crowd. Many events were soon held in the theatre with a grand annual concert by the pupils of the St. Joseph's Convent, Dunedoo occurring on the 6th of December and the Dunedoo Musical and Dramatic Club presented "Love, Life and Laughter" at the theatre on Tuesday, 14th December, 1937. Films shown at the theatre at the time included 'San Francisco' starring Clark Gable and The Perfect Specimen' starring Errol Flynn. Albert Zimmerli, owner of the Regal Theatre, and resident of Binnaway passed away in May, 1942. He was born in Oftringen, Switzerland in 1854, and worked as a blacksmith and wheelwright. He came to Australia in 1884, and took up an interest in the land and owned various properties for investment (Mudgee Guardian, 28th May, 1942). Vear startet National theme State theme Local theme Designer: Nition former picture theatre, now an antique furniture store, is a large Interwar period Art Deco style building with a high stepped parapet with rendered and painted attached fins to the forton façade. There are a few letters in relief on					
Statement of significance:Constructed in 1937, the former Dunedoo Theatre is a good example of an Art Deco style theatre building constructed of face brickwork with a high, stepped parapet and rendered Art Deco fin motifs. It is located on a corner site and is a prominent building within the streetscape.Historical notes of provenance:The former Regal Theatre was opened on Thursday 7th October, 1937. In attendance was Mr. H. Glen, a representative from M.G.M. The gala opening by Councillor S. Yeo was attended by a very large crowd.Many events were soon held in the theatre with a grand annual concert by the pupils of the St. Joseph's Convent, Dunedoo occurring on the 6th of December and the Dunedoo Musical and Dramatic Club presented "Love, Life and Laughter" at the theatre on Tuesday, 14th December, 1937. Films shown at the theatre at the time included 'San Francisco' starring Clark Gable and The Perfect Specimen' starring Errol Flynn.Albert Zimmerli, owner of the Regal Theatre, and resident of Binnaway passed away in May, 1942. He was born in Oftringen, Switzerland in 1854, and worked as a blacksmith and wheelwright. He came to Australia in 1884, and took up an interest in the land and owned various properties for investment (Mudgee Guardian, 28th May, 1942).Themes:National themeState themeLocal themeDesigner:Image: Builder:Circa: NoPhysical description:This former picture theatre, own antique furniture store, is a large Interwar period Art Deco style building with a high stepped parapet with rendered and painted attached fins to the front façade. There are a few letters in relief on the parapet fins that read 'AZ' (standing for Albert Zimmerli who was the original owner) and '1937' opposite. Beneath is a modern buil nosed verandah cladi neorurgated steel with	Former uses:	former theatre			
significance ignificance corner site and is a prominent building within the streetscape.The former free and is a prominent building within the streetscape.Historical notes of provenanceThe former Regal Theatre was opened on Thursday 7th October, 1937. In attendance was Mr. H. Glen, a representative from M.G.M. The gala opening by Councillor S. Yeo was attended by a very large crowd.Many events were soon held in the theatre with a grand annual concert by the pupils of the St. Joseph's Convent, Dunedoo occurring on the 6th of December and the Dunedoo Musical and Dramatic Club presented "Love, Life and Lauphter" at the theatre on Tuesday, 14th December, 1937. Films shown at the theatre at the time included 'San Francisco' starring Clark Gable and The Perfect Specimen' starring Errol Flynn.Albert Zimmerli, owner of the Regal Theatre, and resident of Binnaway passed away in May, 1942. He was born in Oftringen, Switzerland in 1854, and worked as a blacksmith and wheelwright. He came to Australia in 1884, and took up an interest in the land and owned various properties for investment (Mudgee Guardian, 28th May, 1942).ThemeseNational themeState themeLocal themeLocal themeDesigner: Builder:Year started1937Year started1937Year completed: AZ' (standing for Albert Zimmerli who was the original owner) and '1937' opposite. Beneath is a modern bull nosed verandah clad in corrugate steel with stripped pattern. The walls are face brickwork laid in stretcher bond, with a header course along the top of the front façade. At the sides a much darker brick is used and the guarde fines that former given and '1937' opposite. Beneath is a modern bull nosed verandah clad in corrugate steel with stripped pattern. The walls are face brickwork laid in str	ssessed significance:	Local	Er	ndorsed significance:	
Historical notes of provenance:The former Regal Theatre was opened on Thursday 7th October, 1937. In attendance was Mr. H. Glen, a representative from M.G.M. The gala opening by Councillor S. Yeo was attended by a very large crowd.Historical notes of provenance:Many events were soon held in the theatre with a grand annual concert by the pupils of the St. Joseph's Convent, Dunedoo occurring on the 6th of December and the Dunedoo Musical and Dramatic Club presented "Love, Life and Laughter" at the theatre on Tuesday, 14th December, 1937. Films shown at the theatre at the time included 'San Francisco' starring Clark Gable and 'The Perfect Specimen' starring Errol Flynn.Albert Zimmerli, owner of the Regal Theatre, and resident of Binnaway passed away in May, 1942. He was born in Oftringen, Switzerland in 1854, and worked as a blacksmith and wheelwright. He came to Australia in 1884, and took up an interest in the land and owned various properties for investment (Mudgee Guardian, 28th May, 1942).ThemesisNational themeState themeLocal themeDesigner: Builder:Image: State themeCirca: NoPhysical descriptionThis former picture theatre, now an antique furniture store, is a large Interwar point facade. There are a few letters in relief on the parapet with rendered and painted attached fins to the front facade. There are a few letters in relief on the parapet fins that read 'AZ' (stading for Albert Zimmerli who was the original owner) and '1937' opposite. Beneath is a modern bull nosed verandah clad in corrugated steel with stripped pattern. The walls are face brickwork laid in stretcher bond, with a header course along the top of the front facade. At the sides a much darker brick is used and the walls contain attached piers at regular intervals. Large timber framed plate glass windows		constructed of face brick	work with a high, stepped parapet and		
Dunedoo occurring on the 6th of December and the Dunedoo Musical and Dramatic Club presented "Love, Life and Laughter" at the theatre on Tuesday, 14th December, 1937. Films shown at the theatre at the time included 'San Francisco' starring Clark Gable and 'The Perfect Specimen' starring Errol Flynn.Albert Zimmerli, owner of the Regal Theatre, and resident of Binnaway passed away in May, 1942. He was born in Oftringen, Switzerland in 1854, and worked as a blacksmith and wheelwright. He came to Australia in 1884, and took up an interest in the land and owned various properties for investment (Mudgee Guardian, 28th May, 1942).Themes:National themeState themeLocal themeDesigner:Image: Circa: NoBuilder:State themeCirca: NoPhysical description:This former picture theatre, now an antique furniture store, is a large Interwar period Art Deco style building with a high stepped parapet with rendered and painted attached fins to the front façade. There are a few letters in relief on the parapet fins that read 'AZ' (standing for Albert Zimmerli who was the original owner) and '1937' opposite. Beneath is a modern bull nosed verandah clad in corrugated steel with stripped pattern. The walls are face brickwork laid in stretcher bond, with a header course along the top of the front façade. At the sides a much darker brick is used and the walls contain attached piers at regular intervals. Large timber framed plate glass windows are located on the front form the form façade. At the sides a much darker brick is used and the walls contain attached piers at regular intervals. Large timber framed plate glass windows are located on the front ferent far formed plate glass windows are located on the front form far formed plate glass windows are located on the front form the for form far form far formed plate gla		The former Regal Theat	re was opened on Thursday 7th October		
in Oftringen, Switzerland in 1854, and worked as a blacksmith and wheelwright. He came to Australia in 1884, and took up an interest in the land and owned various properties for investment (Mudgee Guardian, 28th May, 1942). The Regal Theatre held its licence until 1970. It is currently run as an antiques store. Themes: National theme State theme Local theme Designer: Builder: Year started: 1937 Year completed: Circa: No Physical description: This former picture theatre, now an antique furniture store, is a large Interwar period Art Deco style building with a high stepped parapet with rendered and painted attached fins to the front façade. There are a few letters in relief on the parapet fins that read 'AZ' (standing for Albert Zimmerli who was the original owner) and '1937' opposite. Beneath is a modern bull nosed verandah clad in corrugated steel with stripped pattern. The walls are face brickwork laid in stretcher bond, with a header course along the top of the front façade. At the sides a much darker brick is used and the walls contain attached piers at regular intervals. Large timber framed plate glass windows are located on the front elevation. The main roof is a straight gable, clad in corrugated iron.		Dunedoo occurring on the and Laughter" at the the	he 6th of December and the Dunedoo M atre on Tuesday, 14th December, 1937.	usical and Dramatic Club presented "Love, Life Films shown at the theatre at the time included	
Themes:National themeState themeLocal themeDesigner:		in Oftringen, Switzerlan and took up an interest i	d in 1854, and worked as a blacksmith a	and wheelwright. He came to Australia in 1884,	ı
Designer:Builder:Year started:1937Year completed:Circa: NoPhysical description:This former picture theatre, now an antique furniture store, is a large Interwar period Art Deco style building with a high stepped parapet with rendered and painted attached fins to the front façade. There are a few letters in relief on the parapet fins that read 'AZ' (standing for Albert Zimmerli who was the original owner) and '1937' opposite. Beneath is a modern bull nosed verandah clad in corrugated steel with stripped pattern. The walls are face brickwork laid in stretcher bond, with a header course along the top of the front façade. At the sides a much darker brick is used and the walls contain attached piers at regular intervals. Large timber framed plate glass windows are located on the front elevation. The main roof is a straight gable, clad in corrugated iron.Physical conditionGood		-	its licence until 1970. It is currently run	as an antiques store.	
Builder:Year started:1937Year completed:Circa: NoPhysical description:This former picture theatre, now an antique furniture store, is a large Interwar period Art Deco style building with a high stepped parapet with rendered and painted attached fins to the front façade. There are a few letters in relief on the parapet fins that read 'AZ' (standing for Albert Zimmerli who was the original owner) and '1937' opposite. Beneath is a modern bull nosed verandah clad in corrugated steel with stripped pattern. The walls are face brickwork laid in stretcher bond, with a header course along the top of the front façade. At the sides a much darker brick is used and the walls contain attached piers at regular intervals. Large timber framed plate glass windows are located on the front elevation. The main roof is a straight gable, clad in corrugated iron.Physical conditionGood	Themes	National theme	State theme	Local theme	
Year started:1937Year completed:Circa: NoPhysical description:This former picture theatre, now an antique furniture store, is a large Interwar period Art Deco style building with a high stepped parapet with rendered and painted attached fins to the front façade. There are a few letters in relief on the parapet fins that read 'AZ' (standing for Albert Zimmerli who was the original owner) and '1937' opposite. Beneath is a modern bull nosed verandah clad in corrugated steel with stripped pattern. The walls are face brickwork laid in stretcher bond, with a header course along the top of the front façade. At the sides a much darker brick is used and the walls contain attached piers at regular intervals. Large timber framed plate glass windows are located on the front elevation. The main roof is a straight gable, clad in corrugated iron.Physical conditionGood	Designer:				
 Physical description: This former picture theatre, now an antique furniture store, is a large Interwar period Art Deco style building with a high stepped parapet with rendered and painted attached fins to the front façade. There are a few letters in relief on the parapet fins that read 'AZ' (standing for Albert Zimmerli who was the original owner) and '1937' opposite. Beneath is a modern bull nosed verandah clad in corrugated steel with stripped pattern. The walls are face brickwork laid in stretcher bond, with a header course along the top of the front façade. At the sides a much darker brick is used and the walls contain attached piers at regular intervals. Large timber framed plate glass windows are located on the front elevation. The main roof is a straight gable, clad in corrugated iron. Physical condition Good 	Builder:				
 with a high stepped parapet with rendered and painted attached fins to the front façade. There are a few letters in relief on the parapet fins that read 'AZ' (standing for Albert Zimmerli who was the original owner) and '1937' opposite. Beneath is a modern bull nosed verandah clad in corrugated steel with stripped pattern. The walls are face brickwork laid in stretcher bond, with a header course along the top of the front façade. At the sides a much darker brick is used and the walls contain attached piers at regular intervals. Large timber framed plate glass windows are located on the front elevation. The main roof is a straight gable, clad in corrugated iron. Physical condition 	Year started:	1937 Y	ear completed:	Circa: No	
Physical condition Good	Physical description:	This former picture theat with a high stepped parap relief on the parapet fins opposite. Beneath is a me face brickwork laid in str darker brick is used and	re, now an antique furniture store, is a lapet with rendered and painted attached f that read 'AZ' (standing for Albert Zin odern bull nosed verandah clad in corru- retcher bond, with a header course along the walls contain attached piers at regula	ins to the front façade. There are a few letters in immerli who was the original owner) and '1937' gated steel with stripped pattern. The walls are g the top of the front façade. At the sides a much ar intervals. Large timber framed plate glass	
	-			· - · ·	
	Date: 25/10/2018		Full report	Haritaga Division Office of Environment and Haritaga	Pa

This report was produced using the State Heritage Inventory application provided by the Heritage Division, Office of Environment and Heritage

SHI number 1390110 Study number

Warrumbungle

Item name: Regal Theatre (former)

Location: 62 Bolaro Street Dunedoo 2844

Physical condition:				
Archaeological potential level:				
-				
Archaeological potential Detail:				
Modification dates:				
	0			
	- Continue to maintain b	building in good order. I research this place's history.		
		g of this building shall be taken as being the title of the Lot of	land that it stan	ds on.
	Management category			
		-		
Further comments:				
Criteria a):	The former Regal Thea	tre is an important element of the mid 20th century built herit	age of Dunedoo	
[Historical	1.1.0 101.1.0 1.0 But 1.1.0 U			•
significance]				
Criteria b): [Historical				
association				
significance]				
6				
Criteria c):		tre is a good example of an Inter-war Art Deco theatre buildir		
[Aesthetic/	brickwork with a steppe	ed parapet with rendered and painted vertical fins, a typical A	rt Deco design n	notif.
Technical				
significance]				
Criteria d):	The former Regal Thea	tre was a centre for community entertainment and activity in	Dunedoo from t	he time of
[Social/Cultural		least 1970. It has continued to operate as a retail business.		
significance]				
Criteria e): [Research				
significance]				
8 1				
Criteria f):				
[Rarity]				
Criteria g):	The former Regal Theat	tre is representative of the cinemas/theatre halls constructed in	n small country f	owns in the
[Representative]			j ·	
ntactness/Integrity:				
References:	Author	Title		Year
Keterences.	Autor	The		I cai
.			.	
Studies:	Author Hickson & Cameron	Title Cooleb Shire Community Deced Heritage Study	Number	Year
	Peter Duggan	Coolah Shire Community Based Heritage Study Warrumbungle Shire Community Based Heritage Study		2004 2018
		manumoundie onne Community Daseu Hemage Sluuy		
	i eter Duggun			2018

This report was produced using the State Heritage Inventory application provided by the Heritage Division, Office of Environment and Heritage

Warrumbungle

Item name: Regal Theatre (former)

Location: 62 Bolaro Street Dunedoo 2844

Parcels:	Parcel code	Lot number D	Section number	Plan code DP	Plan number 412966	
Latitude:	-32.016267			Longitude:	149.395997	
Location validity:				Spatial accuracy:		
Map name:				Map scale:		
AMG zone:			Easting:		Northing:	
Listing:	Name		Title Heritage study		Number	ListingDate 08/09/2005
Data entry:	Data first entered:	19/10/2004	Data updated:	25/10/2018	Statu	s: Completed

SHI number 1390110 Study number

Item name: Regal Theatre (former)

Location: 62 Bolaro Street Dunedoo 2844

Warrumbungle

Image:



Caption:	Former Theatre - bolaro Street Dunedoo
Copy right:	B.J. Hickson
Image by:	B.J. Hickson
Image date:	22/09/2004
Image number:	
Image url:	http://www.environment.nsw.gov.au/maritimeheritageapp/resources/Heritage/shi/139/139 0110b1.jpg
Thumbnail url:	http://www.environment.nsw.gov.au/maritimeheritageapp/resources/Heritage/shi/139/t_13 90110b1.jpg
r	



SHI number 1390110 Study number

Item name: Regal Theatre (former)

Location: 62 Bolaro Street Dunedoo 2844

Warrumbungle

Caption:	Internal view of former theatre, now used as an Antiques store.
Copy right:	B.J. Hickson
Image by:	B.J. Hickson
Image date:	22/09/2004
Image number:	
Image url:	http://www.environment.nsw.gov.au/maritimeheritageapp/resources/Heritage/shi/139/139
	0110b2.jpg
Thumbnail url:	http://www.environment.nsw.gov.au/maritimeheritageapp/resources/Heritage/shi/139/t_13
	90110b2.jpg



Caption:	Former Regal Theatre, view looking south east
Copy right:	Warrumbungle Shire Council
Image by:	Peter Duggan
Image date:	15/02/2016
Image number:	
Image url:	http://www.environment.nsw.gov.au/maritimeheritageapp/resources/Heritage/shi/WebAP
	P/34536746a54285846d18acab160b31d0471.JPG
Thumbnail url:	http://www.environment.nsw.gov.au/maritimeheritageapp/resources/Heritage/shi/WebAP
	P/Thumb_test34536746a54285846d18acab160b31d0471.JPG

SHI number 1391197 Study number

Warrumbungle

Item name: Rocky Glen School Site

Location: 586 Borah Creek Road Rocky Glen 2357

Address:	586 Borah Creek Road		Planning: Northern
Suburb/nearest town:	Rocky Glen 2357		
Local govt area: State:	•		Parish: Borah County: White
Other/former names:			
Area/group/complex:			Group ID:
Aboriginal area:	Gamilaroi		
Curtilage/boundary:			
Item type:	Built	Group: Education	Category: School - State (public)
Owner:			
Admin codes:		Code 2:	Code 3:
Current use:	Open space		
Former uses:	Public School		
Assessed significance:	Local Endorsed significance:		
	The Rocky Glen School site is a surviving element of the former Village of Rocky Glen and is representative of the soldier settlement of the area after World War I. It also contains a tree planted as a memorial to a local airman killed in World War II and is representative of the actions taken by small communities to memorialise community members lost in war.		
	The school site has a moderate level of local historical, historical association and social significance.		

Item name: Rocky Glen School Site

SHI number 1391197 Study number

Location:	586 Borah Creek Road Rocky	y Glen 2357	Warrumbungle		
	iron roof, 20x12x8 foot in on out. The teacher was to be ac	Rocky Glen was in 1883. The building was ne room. The condition of the building was ecommodated at Mr Thomas Hill's house of artment for £4 annually for 2 years.	s described as good when repairs carried		
	Rocky Glen's second school During 1885 Thomas Hill had built a new school under tender from the Education Department on Portion 3 in the village of Rocky Glen. This operated until 1894 when it closed due to lack of pupils. In 1905 the education department was again petitioned to open a school at Rocky Glen. A new building was commissioned and built in a week on portion 16 Parish Borah County White, three miles down the Borah Creek Road. This school closed as a public school in 1919 but remained in use by the community and lessons were still carried out there by teachers employed by the families.				
	In 1936 the school was cut in Education department by Ma	n half and moved to part of Portion 20 Par armaduke Phillip Langdale.	rish Borah County White, leased to the		
	Kurrajong Tree as a memoria site is the garden planted by p		g with the flag pole .All that remains on the e garden comes to life with Irises, Jonquils		
	References; NSW Departmen Coonabarabran Historical So Personal history of Marmadu Personal history of Dorathy H Other research by Jewel Toyn	ike Phillip Langdale Batho ne Langdale			
Themes:	National theme9. Phases of Life	State theme Events	Local theme		
Designer:	Unknown				
Builder:	Unknown				
Year started:	1936 Year o	completed:	Circa: Yes		
Physical description:	The principal features of the s A Kurrajong tree planted in 1	is an open site located immediately to the site are: 943 as a memorial to airman and former p le cypress trunk and erected to the west of	pupil Peter John Keay;		
Physical condition level:		flower each year in the former school yas	rd.		
Physical condition:	The surviving features of the	site are in fair condition for their age.			
Archaeological potential level:		bed and is considered to have moderate to	o low archaeological potential.		
Archaeological potential Detail: Modification dates:	Removal of the school building	ng. y defined by a fence and gate constructed	of timber and wire, all since removed.		

SHI number 1391197 Study number

	Item name:	Rocky Glen School Sit	e		
	Location:	586 Borah Creek Road F	Rocky Glen 2357		Warrumbungle
	management:	re-set in the ground. A sm	t of the site should focus on mainter all plaque or memorial should be en assistance of the Department of Ve Managem	rected on or near the site to indicat terans Affairs could be sought in t	te the significance
	Further comments:				
	Criteria a): [Historical significance]	-	site is a surviving element of the for the area after World War I. It has a p		•
	,	-	ite contains a tree planted as a mem erate level of local historical associa		orld War II. It is
	Criteria c): [Aesthetic/ Technical significance]	The site has little aestheti	c significance.		
	Criteria d): [Social/Cultural significance]	The Rocky Glen School	site has a moderate level of local so	cial significance.	
	Criteria e): [Research significance]	The site has little technica	al/research significance.		
	Criteria f): [Rarity]	The site is one of numero low level of rarity.	ous surviving school sites in the Wa	rrumbungle Shire area. It is consid	dered to have a
	Criteria g): [Representative]	The Rocky Glen School s	ite is representative of former gove	rnment school sites in the area.	
I	ntactness/Integrity:	The site and its memorials	s have a moderate level of integrity.		
	References:	Author Toynton, J.	Title Notes on the history	of Rocky Glen School	Year 2006
	Studies:	Author Ray Christison Peter Duggan	Title Coonabarabran Shire (former) He Warrumbungle Shire Community		er Year 2006 2018
	Parcels:	Parcel code Lot nu 20	imber Section number	Plan codePlan nuDP757085	mber
	Latitude:	-31.069969		Longitude: 149.554629	
	Location validity:			Spatial accuracy:	
	Map name:	Mullaley		Map scale: 1:50 000	

Full report

This report was produced using the State Heritage Inventory application provided by the Heritage Division, Office of Environment and Heritage

Item name: Rocky Glen School Site Location: 586 Borah Creek Road Rocky Glen 2357 Warrumbungle AMG zone: 88351 & IV Easting: 437 Northing: 596 Listing: Name Title Heritage study Number ListingDate Data entry: Data first entered: 01/11/2007 Data updated: 26/10/2018 Status: Completed

SHI number 1391197 Study number

Item name: Rocky Glen School Site

Location: 586 Borah Creek Road Rocky Glen 2357

Warrumbungle

Image:



Rocky Glen School Site, view looking north east
Warrumbungle Shire Council
Peter Duggan
07/03/2018
http://www.environment.nsw.gov.au/maritimeheritageapp/resources/Heritage/shi/WebAP P/345fef4b5df6c7b45b68ec21dd79e5ba396.JPG
http://www.environment.nsw.gov.au/maritimeheritageapp/resources/Heritage/shi/WebAP P/Thumb_test345fef4b5df6c7b45b68ec21dd79e5ba396.JPG

SHI number 1391197 Study number

Item name: Rocky Glen School Site

Location: 586 Borah Creek Road Rocky Glen 2357

Warrumbungle



 Caption:
 Memorial Kurrajong tree and cypress flagpole in the yard of the former Rocky Glen School, c.2006

 Copy right:
 Warrumbungle Shire Council

 Image by:
 Ray Christison

 Image date:
 Image unber:

 Image url:
 http://www.environment.nsw.gov.au/maritimeheritageapp/resources/Heritage/shi/139/139 1197b1.JPG

 Thumbnail url:
 http://www.environment.nsw.gov.au/maritimeheritageapp/resources/Heritage/shi/139/t_13 91197b1.JPG

SHI number 1391197 Study number

Item name: Rocky Glen School Site

Location: 586 Borah Creek Road Rocky Glen 2357

Warrumbungle



Caption:	Rocky Glen School Site, c.2006
Copy right:	Warrumbungle Shire Council
Image by:	Ray Christison
Image date:	
Image number:	
Image url:	http://www.environment.nsw.gov.au/maritimeheritageapp/resources/Heritage/shi/139/139 1197b2.JPG
Thumbnail url:	http://www.environment.nsw.gov.au/maritimeheritageapp/resources/Heritage/shi/139/t_13 91197b2.JPG
····	

SHI number 1391197 Study number

Item name: Rocky Glen School Site

Location: 586 Borah Creek Road Rocky Glen 2357

Warrumbungle



Rocky Glen School Site, c.2006
Warrumbungle Shire Council
Ray Christison
http://www.environment.nsw.gov.au/maritimeheritageapp/resources/Heritage/shi/139/139 1197b3.JPG
http://www.environment.nsw.gov.au/maritimeheritageapp/resources/Heritage/shi/139/t_13 91197b3.JPG

Warrumbungle

Item name: Rotherwood Homestead Group

Location: 84 Bounty Creek Road Coolah 2843

Address:	84 Bounty Creek Road			Planning: N	orthern
Suburb/nearest town:	Coolah 2843				
Local govt area: State: Other/former names:	e			Parish: R County: B	
Area/group/complex:	Rotherwood Group			Group II	D: 1391109
Aboriginal area:	Gamilaroi				
Curtilage/boundary:					
Item type:	Built	Group:	Farming and Grazing	Category: Homeste	ad Complex
Owner:					
Admin codes:		Code 2:		Code 3:	
Current use:	Residental homestead / Patoral s	station			
Former uses:	Residential homestead / Pastora	l station			
Assessed significance:	Local		Endorsed s	ignificance:	
	An historically significant home One of the oldest properties in the Richmond in 1846 and subseque	he Coolah	area, with the homestead proba	bly built by George B	owman of
	A number of outbuildings and st	tructures	have high significance as very ra	are colonial period farr	n infrastructure

A number of outbuildings and structures have high significance as very rare colonial period farm infrastructure such as the convict gaol, whipping tree and convict built dry stone walls.

SHI number 1390151 Study number Heritage Day 6

Item name: Rotherwood Homestead Group

Location: 84 Bounty Creek Road Coolah 2843

Warrumbungle

Historical notes 'Rotherwood' is one of the oldest properties in the Coolah area. The original buildings were constructed to last, of provenance: even today the eighteen inch wide slabs to part of the homesteads walls are as solid as when erected over 170 years ago. Old parish maps show the original owner of 'Rotherwood' as Alexander Ellison Dare, He was born in 1807, a son of Captain John Dare of the Merchant Service. In 1824 A. E. Dare was a Captain's clerk on the East Indian Company ship 'London'. Later he became a ships purser, and at the age of 23 years in 1830 he travelled to Van Dieman's Land, where he was involved in the whaling industry, before moving to Sydney in 1832.

On 21st July, 1834 A. E. Dare applied for the purchase of 730 acres of land on the upper Talbragar River near Doolagunmulla, an aboriginal name for the Rotherwood area. His selection was bounded on the north-west and south by properties owned by Richard King and on the east by the Talbragar River where Major George Druitt had a large holding. The existing 'Rotherwood' homestead stands on the north-eastern portion of the grant on a rise above the junction of Bounty Creek and the Talbragar River.

In August, 1836, Mr. Dare wrote;

'In July last year by the recommendation of an acquaintance I came to this part of the country and selected the land I am now living on, which lies N.N.W. from Sydney, distant 250 miles, and 150 miles from Maitland, a small town at the head of navigation on the Hunter River. In December I became the purchaser of 750 acres at five shillings per acre. I bought a dray and seven bullocks which brought up all the necessary articles for commencing - such as tools, provisions, etc., and four assigned servants and two freemen. I arrived on my land in the middle of February - of course you are to understand it was forest land where the sound of an axe had never been heard. My first business was to rig a tent which we did with a few forked sticks and the tarpaulin of my dray and under this all my goods were stowed and I lived in it for the first six months of my arrival - my men lived under the dray.

The first annoyance I had was the straying of my working bullocks. As we were unacquainted with the surrounding country it was ten days before they were found which put a stop to work as nothing can be done without them. On their recovery we went to work to build two huts which were constructed of trees split into stout slabs and roofed with large sheets of bark. In one of these my men lived and the other for myself. My hut was 14 feet by 12 feet with a fire space 5 feet square, which provided a blazing log fire. In one corner of the hut is a beef cask, in another a flour hogshead, in another a stretcher for a bed, a case for a table, and around piled boxes, tools and all the thousand and one necessaries of a new settler.'

Due to a drought, Mr. Dare was forced to sell 'Rotherwood' to the adjoining owner Major George Druitt. In 1836. Major Druitt and a friend, Richard Scougall had taken up a lease of land at 'Elderslie' on the Hunter where they grazed sheep and cattle and grew wheat. Druitt had become the Chief Engineer of the Colony in 1817. His work involved supervision of the construction of all public works in Sydney, Liverpool and Newcastle. In 1821 he was granted 3,000 acres at the land which now forms part of Mount Druitt, Sydney and was promised a further 3,000 acres in recognition of additional services he had performed as Chief Engineer. Six years later this grant had been confirmed on the upper Talbragar River east of the 'Rothenwood' grant. Three months after taking possession, Druitt drew plans for a substantial dwelling and marked the position on which the forge, convict hut and other buildings were to be constructed. Druitt's grant was known as 'Walter Park' and the first dwelling was probably constructed near the present 'Yarrawonga' homestead. Before 1837 he had acquired an additional 149 acres of land which was additional to the 'Rotherwood' property.

On the completion of their education, first George junior and later Edward, joined with great enthusiasm in their father's activities and began their journeys to the interior to instruct, manager and control the 27 convicts and free labour of the affairs of the Talbragar Estate. The highly improved properties, then regarded as the finest in the Colony, had now erected upon it a large single cottage with flagged verandah. The labourers were now accommodated in three huts and the blacksmith had his forge. On one large railed stockyards and two wheat paddocks of about 30 acres were enclosed with a three rail fence. This was followed with the digging of a well near the homestead.

Having borrowed heavily for the additional purchases Druitt placed his Talbragar Estate on the market in 1840 when it was bought by Robert Anderson of Singleton and Charles Steele of Port Macquarie. They were unable to

SHI number 1390151 Study number Heritage Day 6

Item name: Rotherwood Homestead Group

Location: 84 Bounty Creek Road Coolah 2843

Warrumbungle

meet the mortgage payments and the property, 'Rotherwood' was again advertised for sale in the Sydney Morning Herald, 15th March, 1844.

The property was purchased by George Bowman of Richmond in 1846 at five shillings and three pence per acre. During his life time George Bowman had interests in 'Archerfield', 'Oaklands', 'Strown', 'Arrowfield', 'Balmoral', 'Grampian Hill', 'Terri H Hi', 'Maiden Head', 'Rotherwood' and 'Merotherie' Stations, the latter two being situated near Coolah.

Andrew Bowman, son of George, took up the management of 'Rotherwood' Station in 1871. He was born at Richmond in 1830. After studying at the Sydney University he graduated with a B.A. and an M.A. While he was in charge, 'Rotherwood' carried 25,000 pure Merino sheep and was awarded prizes at the Australian and Philadelphia Exhibitions. Andrew Laing Bowman, born in May, 1886 at Muswellbrook was the eldest son of Andrew and Catherine S. Bowman (nee Laing). His pastoral experience began as a jackeroo on his father's 'Rotherwood', 'Gyarran' and 'Mungi Bandi' estates. He later became manager of 'Rotherwood', and in 1923 took over a portion of that property and named it 'Yarrawonga'. At that time it had an area of 21,000 acres and was carrying 500 head of cattle, 18,000 sheep and 80 horses.

'Rotherwood', containing 15,679 acres, was sold in 1929, on behalf of Hunter E. Bowman, to Keith Glasson of Dubbo and Kelvin Scott of Narromine for 100,000 pounds. Later the property was acquired by Messrs. Perry and Sons, western graziers of Nevertire and Warren, owners of 'Belaringar' and 'Gunningbar' stations. On 28th October, 1945 the Rotherwood Pastoral Company Ply. Ltd. sold 4,707 acres to Ivan Cholmondly Martin and 4,981 acres to Paul Barton Martin.

Themes: National theme

Themes:	National theme	State theme
	3. Economy	Pastoralism
	4. Settlement	Accommodation
	9. Phases of Life	Persons
	2. Peopling	Convict
Designer:		

Builder:

Year started: 1846

Year completed:

Circa: No

Local theme

SHI number 1390151 Study number Heritage Day 6

Item name: Rotherwood Homestead Group

Location: 84 Bounty Creek Road Coolah 2843

Warrumbungle

Physical description: ROTHERWOOD HOMESTEAD

The Rotherwood Homestead which is located on a high stoney knoll has been built in 3 main stages. The original house, c.1845, still exists within the newer additions. Slab walls of ironbark still form the walls of some of the house living rooms, as do the stone chimneys, fireplaces and end walls. This simple styled Colonial stone residence was symmetrical in appearance with a verandah across the front. With stone quoining at each corner, a central door and timber framed double hung windows, one to each side of the door. The roof was high pitched and hipped, and broke to form a verandah roof along the front. Around the 1920s a major addition was built introducing decorative gables facing out towards the view and the valley, but leaving the original house intact. This was extended again in recent years with the new additions on each end of the existing house and again sympathetic to the earlier building especially the 1920s additions. The more recent additions are clad in horizontal boarding. The whole is set within an extensive home garden, which contains a tennis court in the front area.

ROTHERWOOD CONVICT GAOL

This building was the original convict lock-up on the property. It still has bars on the windows. The walls are composed of vertical timber slabs with main posts at corners and each side of windows. The roof is hipped and clad today in corrugated iron, although most likely originally clad in shingles. Some alterations have occurred such as the partial enclosure of a verandah, but this building remains essentially intact. The goal is located close by the Homestead and is located within the homestead garden. It was previously converted for use as a meat house.

CONVICT BUILT WALLS

The Rotherwood homestead, goal and shearing shed are sited on a rocky knoll. There are a number of convict built dry stone walls on this hillside and on the flats below Rotherwood. They are generally retaining type walls, forming steps in the landscape, approximately 1 metre in height, of dry stone construction, using the local natural stone that is prevalent near the homestead and adjacent paddocks.

WHIPPING TREE

Former whipping tree is approximately 4m tall. It is now dead and is supported with a post through it.

Physical condition level:

Physical condition: Good for the homestead.

 Poor for the convict gaol, convict built walls and whipping tree.

 Archaeological potential level:

 Archaeological potential Detail:

 Modification dates:

 Additions to the homestead in recent decades have been sympathetically carried out allowing the earlier buildings to still be recognised.

 Recommended
 - Continue to maintain buildings in good order.

 management:
 - The curtilage or setting of this place or building that this refers to, shall be taken as being the homestead and the outbuildings as described and the landscaped gardens surrounding it including the convict built walls.

 Management:
 Management category

Further comments:

Date:

Criteria a): [Historical significance]

SHI number 1390151 Study number Heritage Day 6

Item name: Rotherwood Homestead Group

	Location:	84 Bounty Creek Roa	ad Coolah 284	43		Warrum	bungle
		Associative significant of generations.	nce with Georg	ge Bowman, and the Bow	man family who retair	ed the property for a	a number
	Criteria c): [Aesthetic/ Technical significance]						
	Criteria d): [Social/Cultural significance]						
	Criteria e): [Research significance]	Nineteenth to early T The Rotherwood con	wentieth Cent vict gaol and v	trate the practices of worl ury. whipping tree demonstrate			
	Criteria f): [Rarity]		ally rare c.184	6 stone and timber slab ho g the convict gaol (lock-u	-		-
	Criteria g): [Representative]						
]	Intactness/Integrity:						
	References:	Author Roy Cameron		Title Rotherwood			Year 2004
	Studies:	Author Hickson & Cameron Peter Duggan		Shire Community Based I bungle Shire Community	• •	Number Heritage Day 6	Year 2004 2018
	Parcels:	Parcel code Lo 31	ot number	Section number	Plan code DP	Plan number 226028	
	Latitude:	-31.864942			Longitude: 1	49.951904	
	Location validity:				Spatial accuracy:		
	Map name:				Map scale:		
	AMG zone:			Easting:		Northing:	
	Listing:	Name		Title Heritage study			ListingDate 08/09/2005
	Data entry:	Data first entered: 04	4/11/2004	Data updated:	25/10/2018	Status	Completed

SHI number 1390151 Study number Heritage Day 6

Item name: Rotherwood Homestead Group

Location: 84 Bounty Creek Road Coolah 2843

Warrumbungle

Image:



Caption:	Rotherwood Homestead - front view. The chimneys of the first building still visible after a number of sympathetic additions.
Copy right:	B.J. Hickson
Image by:	B.J. Hickson
Image date:	02/11/2004
Image number:	
Image url:	http://www.environment.nsw.gov.au/maritimeheritageapp/resources/Heritage/shi/139/139
	0151b1.jpg
Thumbnail url:	http://www.environment.nsw.gov.au/maritimeheritageapp/resources/Heritage/shi/139/t_13 90151b1.jpg



SHI number 1390151 Study number Heritage Day 6

Warrumbungle

Item name: Rotherwood Homestead Group

Location: 84 Bounty Creek Road Coolah 2843

Caption:	Rotherwood Homestead - Circa 1920s photograph after the first major additons were added
Copy right:	B.J. Hickson
Image by:	B.J. Hickson
Image date:	02/11/2004
Image number:	
Image url:	http://www.environment.nsw.gov.au/maritimeheritageapp/resources/Heritage/shi/139/139 0151b2.jpg
Thumbnail url:	http://www.environment.nsw.gov.au/maritimeheritageapp/resources/Heritage/shi/139/t_13 90151b2.jpg

Image:



Caption:	Rotherwood Homestead - early photograph of the first buildings at Rotherwood. In the background LHS the roof of the Lock-up or gaol can be seen and the shearing shed.
Copy right:	B.J. Hickson
Image by:	B.J. Hickson
Image date:	02/11/2004
Image number:	
Image url:	http://www.environment.nsw.gov.au/maritimeheritageapp/resources/Heritage/shi/139/139
	0151b3.jpg
Thumbnail url:	http://www.environment.nsw.gov.au/maritimeheritageapp/resources/Heritage/shi/139/t_13 90151b3.jpg



Caption: Rotherwood Homestead - Mr George Bowman and 1 son Andrew with women of the house, possibly his wife is one of them. Image circa 1845.

SHI number 1390151 Study number Heritage Day 6

Warrumbungle

Item name: Rotherwood Homestead Group

Location: 84 Bounty Creek Road Coolah 2843

11 8	B.J. Hickson B.J. Hickson 02/11/2004
Image number:	
Image url:	http://www.environment.nsw.gov.au/maritimeheritageapp/resources/Heritage/shi/139/139 0151b4.jpg
Thumbnail url:	http://www.environment.nsw.gov.au/maritimeheritageapp/resources/Heritage/shi/139/t_13 90151b4.jpg




Caption:	Rotherwood Homestead, original wing
Copy right:	Warrumbungle Shire Council
Image by:	Peter Duggan
Image date:	06/03/2018
Image number:	
Image url:	http://www.environment.nsw.gov.au/maritimeheritageapp/resources/Heritage/shi/WebAP P/345a754648f0f9340818871a08d6263c6f2.JPG
Thumbnail url:	http://www.environment.nsw.gov.au/maritimeheritageapp/resources/Heritage/shi/WebAP P/Thumb_test345a754648f0f9340818871a08d6263c6f2.JPG
Image:	

SHI number 1390151 Study number Heritage Day 6

Item name: Rotherwood Homestead Group

Location: 84 Bounty Creek Road Coolah 2843

Warrumbungle



Caption:	Rotherwood convict gaol
Copy right:	Warrumbungle Shire Council
Image by:	Peter Duggan
Image date:	06/03/2018
Image number:	
Image url:	http://www.environment.nsw.gov.au/maritimeheritageapp/resources/Heritage/shi/WebAP
Thumbnail url:	P/345841d126bc3ba4490a77ae213f8b39679.JPG http://www.environment.nsw.gov.au/maritimeheritageapp/resources/Heritage/shi/WebAP P/Thumb_test345841d126bc3ba4490a77ae213f8b39679.JPG

SHI number 1390151 Study number Heritage Day 6

Item name: Rotherwood Homestead Group

Location: 84 Bounty Creek Road Coolah 2843

Warrumbungle



Caption:	Rotherwood convict built walls
Copy right:	Warrumbungle Shire Council
Image by:	Peter Duggan
Image date:	06/03/2018
Image number:	
Image url:	http://www.environment.nsw.gov.au/maritimeheritageapp/resources/Heritage/shi/WebAP
	P/34547a5fe76828a4d8aa97ad31580ac94ba.JPG
Thumbnail url:	http://www.environment.nsw.gov.au/maritimeheritageapp/resources/Heritage/shi/WebAP
	P/Thumb_test34547a5fe76828a4d8aa97ad31580ac94ba.JPG

SHI number 1390151 Study number Heritage Day 6

Item name: Rotherwood Homestead Group

Location: 84 Bounty Creek Road Coolah 2843

Warrumbungle



Caption:	Rotherwood whipping tree
Copy right:	Warrumbungle Shire Council
Image by:	Peter Duggan
Image date:	06/03/2018
Image number:	
Image url:	http://www.environment.nsw.gov.au/maritimeheritageapp/resources/Heritage/shi/WebAP
Thum ha a 1 and	P/34525ca4625b22c459abcb60574c6924ca3.JPG http://www.environment.nsw.gov.au/maritimeheritageapp/resources/Heritage/shi/WebAP
i numbhall uri:	P/Thumb_test34525ca4625b22c459abcb60574c6924ca3.JPG

SHI number 1390149 Study number Heritage Day 6

Warrumbungle

Item name: Rotherwood Private Cemetery

Location: 84 Bounty Creek road Coolah 2843

	84 Bounty Creek road			Plannin	g: Northern
Suburb/nearest town:	Coolah 2843				
Local govt area: State:	-				h: Rotherwood y: Bligh
Other/former names:	110 W			Count	y. Digi
Area/group/complex:				Gro	up ID:
Aboriginal area:	Gamilaroi				
Curtilage/boundary:					
Item type:	Landscape	Group:		Category: Cer	metery/Graveyard/Burial Ground
Owner:					
Admin codes:		Code 2:		Code 3:	
Current use:	Private cemetery				
Former uses:	Private cemetery				
Assessed significance:	Local		En	dorsed significance:	
significance: Historical notes	Statement of significance:Two very different graves from very different eras and walks of life, picturesque location overlooking a rural vale. Historical and social si torical notestorical notesThere are two graves at Rotherwood side by side. One grave is that o provenance:Infantry Battalion in WWII. He died aged 36 years on the 21st of Oc		ial significance to connect hat of Paul B. Martin, a Ca	ions and descendants.	
	The other grave is that of 'An immigrated from Northern Ir		-		Gowan. They had
	Chapter I of 'What is in a nan 'Mine is usually regarded as a really an old Irish name. Offi	a Scottish na	me. In Scotland there w	vas a Clan McGowan in th	-
	Nearer to the present time Mi his brothers he was interested Presbyterian Minister in Irela for many years. My brother F conduct a service for him in the service conducted by my bro	l in a flour m and was the I Rev. F .H. M the pulpit of	nill. A brother was a Pr Rev. R. J. H. McGowar cGowan was well acqu	esbyterian Minister. A gra a, minister of the Ashfield ainted with him and he inv	ndson of that Presbyterian Church vited my brother to
	In 1841 my grandfather was Ireland and came to Australia In Maitland he was Manager crashed and the investment d Cassilis. His wife died there	a. of a property isappeared.	y nearby. He invested s With his family he wen	everal hundred pounds in t as Manager of Rotherwo	a land boom which od Station near
Themes:	National theme 9. Phases of Life	-	State theme Birth and Death	Loc	al theme
Designer:					
Builder:					
Year started:	1849 Voor (completed:	1040		Circa: Yes

This report was produced using the State Heritage Inventory application provided by the Heritage Division, Office of Environment and Heritage

SHI number 1390149 Study number Heritage Day 6

		IICITta
Item name:	Rotherwood Private Cemetery	
Location:	84 Bounty Creek road Coolah 2843	Warrumbungle
Physical description	There are two graves located together on a slope not far from the Rotherwood H Paul B. Martin who was a Captain in the 2/13th Infantry Battalion in WWII. He of October 1949.	
	The other grave is that of 'Ann Jane McGowan, who departed this life 22 April large sandstone ledger, level with the ground, with the words carved into its top wrought iron fleur-de-lis picket style balustrade. The corner posts and centres of the rails are supported on small formed sandstor	o surface. It is fenced with a
Physical condition level		
Physical condition Archaeologica potential level		prevent runoff affecting site.
Archaeologica potential Detail: Modification dates:		
	 Encourage active recording of information for cemeteries and isolated graves. With assistance from council and conservation advice carry out urgent repairs to The curtilage or setting of this place shall be taken as being the place as describ around it. 	
Management:	Management category Management name	
Further comments:		
Criteria a): [Historical significance]	The graves are part of the history of Rotherwood Station, an early pastoral prope	erty in the district.
Criteria b): [Historical association significance]		
Criteria c): [Aesthetic/ Technical significance]		
Criteria d): [Social/Cultural significance]	The site has social significance to family descendants.	
Criteria e): [Research significance]		
Criteria f): [Rarity]		

SHI number 1390149 Study number Heritage Day 6

Item name: Rotherwood Private Cemetery

Location: 84 Bounty Creek road Coolah 2843

Warrumbungle

Criteria g): [Representative]

Intactness/Integrity:

References:	Author Rev. H.T.McGowa	an	Title What's in a name			Year
Studies:	Author Hickson & Camer Peter Duggan		e lah Shire Community Based l rumbungle Shire Community		Number Heritage Day 6 dy	Year 5 2004 2018
Parcels:	Parcel code	Lot number 31	Section number	Plan code DP	Plan number 226028	
Latitude: Location validity:	-31.863634			Longitude: Spatial accuracy:	149.951943	
Map name:				Map scale:		
AMG zone:			Easting:		Northing:	
Listing:	Name		Title Heritage study		Number	ListingDate 08/09/2005
Data entry:	Data first entered:	04/11/2004	Data updated:	25/10/2018	Status	: Completed

SHI number 1390149 Study number Heritage Day 6

Item name: Rotherwood Private Cemetery

Location: 84 Bounty Creek road Coolah 2843

Warrumbungle

Image:



Caption:	Rotherwood Private Cemetery - the graves are situated with an outlook up the valley.
Copy right:	B.J. Hickson
Image by:	B.J. Hickson
Image date:	02/11/2004
Image number:	
Image url:	http://www.environment.nsw.gov.au/maritimeheritageapp/resources/Heritage/shi/139/139
	0149b1.jpg
Thumbnail url:	http://www.environment.nsw.gov.au/maritimeheritageapp/resources/Heritage/shi/139/t_13
	90149b1.jpg

Image:



Caption: Rotherwood Private Cemetery - the grave of Ann Jane McGowan with descendant Noel Gilbert.
 Copy right: B.J. Hickson
 Image by: B.J. Hickson

SHI number 1390149 Study number Heritage Day 6

Warrumbungle

Item name: Rotherwood Private Cemetery

Location: 84 Bounty Creek road Coolah 2843

Image date: 02/11/2004

Image number:

Image number:	
Image url:	http://www.environment.nsw.gov.au/maritimeheritageapp/resources/Heritage/shi/139/139
	0149b2.jpg
Thumbnail url:	http://www.environment.nsw.gov.au/maritimeheritageapp/resources/Heritage/shi/139/t_13
	90149b2.jpg

Image:



Caption:	Rotherwood Private Cemetery - Sacred to the memory of Ann Jane McGowan - 1849.
Copy right:	B.J. Hickson
Image by:	B.J. Hickson
Image date:	02/11/2004
Image number:	
Image url:	http://www.environment.nsw.gov.au/maritimeheritageapp/resources/Heritage/shi/139/139
	0149b3.jpg
Thumbnail url:	http://www.environment.nsw.gov.au/maritimeheritageapp/resources/Heritage/shi/139/t_13
	90149b3.jpg
T	

SHI number 1390149 Study number Heritage Day 6

Item name: Rotherwood Private Cemetery

Location: 84 Bounty Creek road Coolah 2843

Warrumbungle



Caption: Rotherwood Private Cemetery - Two graves 100 years apart:

Copy right:	B.J. Hickson
Image by:	B.J. Hickson
Image date:	02/11/2004
Image number:	
Image url:	http://www.environment.nsw.gov.au/maritimeheritageapp/resources/Heritage/shi/139/139
	0149b4.jpg
Thumbnail url:	http://www.environment.nsw.gov.au/maritimeheritageapp/resources/Heritage/shi/139/t_13
	90149b4.jpg
Image:	

SHI number 1390149 Study number Heritage Day 6

Item name: Rotherwood Private Cemetery

Location: 84 Bounty Creek road Coolah 2843

Warrumbungle



Caption:	Grave of Ann Jane McGowan
Copy right:	Warrumbungle Shire Council
Image by:	Peter Duggan
Image date:	06/03/2018
Image number:	
Image url:	http://www.environment.nsw.gov.au/maritimeheritageapp/resources/Heritage/shi/WebAP
Thumbnail url:	P/3455c536e5fbfef435db5dc92e9a2813f95.JPG http://www.environment.nsw.gov.au/maritimeheritageapp/resources/Heritage/shi/WebAP P/Thumb_test3455c536e5fbfef435db5dc92e9a2813f95.JPG

SHI number 1390149 Study number Heritage Day 6

Item name: Rotherwood Private Cemetery

Location: 84 Bounty Creek road Coolah 2843

Warrumbungle



Caption:	Grave of Paul B. Martin				
Copy right:	Warrumbungle Shire Council				
Image by:	Peter Duggan				
Image date:	06/03/2018				
Image number:					
Image url:	http://www.environment.nsw.gov.au/maritimeheritageapp/resources/Heritage/shi/WebAP				
	P/345d25811309d0e4f6fb81ba03640882dce.JPG				
Thumbnail url:	http://www.environment.nsw.gov.au/maritimeheritageapp/resources/Heritage/shi/WebAP				

۶G ritageapp/resources/Heritage/shi/WebAP P/Thumb_test345d25811309d0e4f6fb81ba03640882dce.JPG

Item name: Royal Hotel

Location:	corner Renshaw and Bullinda S	Streets Binnaway 2395		Warrumbungle		
Address:	corner Renshaw and Bullinda	Streets	Planning:	Northern		
Suburb/nearest town:	Binnaway 2395					
Local govt area: State:	Warrumbungle NSW		Parish: County:	Binnaway Napier		
Other/former names:						
Area/group/complex:			Group	ID:		
Aboriginal area:	Gamilaroi					
Curtilage/boundary:						
Item type:	Built	Group: Commercial	Category: Hotel			
Owner:						
Admin codes:		Code 2:	Code 3:			
Current use:	Hotel					
Former uses:	Hotel					
Assessed significance:	Local		Endorsed significance:			
	The Royal Hotel stands as marker of the development that occurred in Binnaway after the coming of the railway in 1917. It also marks the shift of the central business district of the town from Myall to Renshaw Streets. The hotel was also the location for scenes of "The Shiralee" filmed in 1956. It is an intact example of Edwardian era design influenced by the features of the Federation Filigree style and stands as a landmark feature of the Binnaway central business district.					
	The Royal Hotel has a high level of local historical, aesthetic and social significance. It also has a moderate level of historical association significance and a high level of rarity, representativeness and integrity. The Royal Hotel, Binnaway was constructed in 1918. Its first licencee was Mr E. Sheehan who operated the hotel in partnership with his wife.					
	The hotel was built in an era when 'the use of steam, and later electricity to operate tools such as the bandsaw, the jigsaw and the lathe made it possible for pieces of wood of many shapes and sizes to be made quickly, easily, relatively cheaply and in large quantities'. Its interior and exterior detailing reflect the design influences of this era with verandah detailing carrying on the filigree style commonly applied to public houses in the late 19th and early 20th centuries.					
	The building reflects the intense period of growth experienced in Binnaway after the coming of the railway in 1917. Its location in Renshaw Street is also a marker of the shift of the central business district of Binnaway from Myall Street to Renshaw Street.					
	In 1938 the owners of the Royal Hotel applied to Council to undertake additions and alterations to the value of £3,000. These were approved on 19 September 1938. (Coonabarabran Shire Council 1938)					
	The hotel was featured in the 1956 feature film of the novel 'The Shiralee':					
	Filming of the movie "Shiralee" by the Ealing Film Unit began in Binnaway on 19 August, 1956. For some scenes, A. Magick and Co's office turned into "O'Hara's Stock and Station Agency", and Jack Hodges' shop was changed into Cheetham's General Store". Other scenes were shot in the main street and on the main street and on the river bank adjacent to the town at Guy Douglas' sawmill. The figth scene took place in the bar of the Royal Hotel. The Coonabarabran Times printed a supplement for the occasion called the "Nulla Nulla Times. Peter Finch played the lead role. (Bull 1986:101)					

Item name:	Royal Hotel					
Location:	corner Renshaw and Bullinda Streets Bin	naway 2395	Warrumbungle			
Themes	National theme4. Settlement3. Economy	State theme Towns, suburbs and villages Commerce	Local theme			
Designer:	Unknown	commerce				
_	Unknown					
Year started:	1918 Year completed:	1918	Circa: No			
	The hotel is a landmark structure occupyir was constructed in Edwardian style with a		ets, Binnaway. The building ring geometric brackets			
	The interior of the hotel features a large public bar that has been opened out to incorporate former saloon and ladies bars. The upstairs accommodation is accessed via a wooden stairway featuring a geometric lily motif. Internal timberwork retains its original varnish finishes. Fanlights above the bar area windows and doorways feature a geometric rosebud design. These Arts and Crafts Style designs appear to reflect the influence of early 20th century Scottish designer George Mackintosh.					
Physical condition level:						
-	Physical condition: The property and its structures are generally in very good condition. Archaeological potential level:					
potential Detail:	Archaeological potential Detail: Modification dates: Extension of hotel - 1938 Opening of walls between downstairs bar areas and extension of the bar – circa 2005					
management:	Replacement of first floor verandah balustrade c.2010s - The building should be managed in a way that ensures its ongoing structural and aesthetic integrity. - The ongoing management of the building should focus on maintenance of the existing fabric to ensure that it is weatherproof and free of destructive pests. Replacement of building fabric, if required, should ideally be undertaken with elements of matching materials and profiles.					
Management:	Management category	Management name				
Further comments:						
Criteria a): [Historical significance]	The Royal Hotel stands as marker of the development that occurred in Binnaway after the coming of the railway in 1917. It also marks the shift of the central business district of the town from Myall to Renshaw Streets. The hotel was also the location for scenes of "The Shiralee" filmed in 1956. It has a high level of local historical significance.					
,	The hotel has associations with the filming historical association significance.	of the movie "The Shiralee". It has a mode	rate level of local			
Criteria c):	The Royal Hotel is a landmark feature of the	ne Binnaway central business district. It is a	lso an intact example of			

Criteria c): The Royal Hotel is a landmark feature of the Binnaway central business district. It is also an intact example of
 [Aesthetic/ Edwardian era design influenced by the features of Federation Filigree style buildings. It has a high level of
 Technical local aesthetic significance.

significance]

SHI number 1391200 Study number

Item name: Royal Hotel

	Location:	corner Renshaw and Bullinda Streets Binnaway 2395					nbungle	
	Criteria d): [Social/Cultural significance]	The Royal Hotel significance.	The Royal Hotel has long associations with the community of Binnaway. It has a high level of local soc significance.					
	Criteria e): [Research significance]	The Royal Hotel is considered to have a low level of technical/research significance.						
	Criteria f): [Rarity]		The hotel is rare example of an intact Edwardian era hotel within the Warrumbungles Shire. It has a high of local significance in this regard.					
	Criteria g): [Representative]			nark hotel buildings const design influences. It has	•		egard.	
]	Intactness/Integrity:	The Royal Hotel re	etains a high level	l of integrity.				
	References:	AuthorTitleBull, R.Binnaway on the CastlereaghCoonabarabran Shire CouncilMinutes of Ordinary Meeting of Council 13 September 1938				Year 1986 1938		
	Studies:		Title Coonaba	urabran Shire (former) He bungle Shire Community	eritage Study	Number	Year 2006 2018	
	Parcels:	Parcel code	Lot number 13 and 14	Section number 1	Plan code DP	Plan number 7934		
	Latitude:	-31.552483			Longitude:	149.378334		
	Location validity:				Spatial accuracy:			
	Map name:	Binnaway			Map scale:	1:50 000		
	AMG zone:	8734-N		Easting: 256		Northing: 67		
	Listing:	Name		Title Heritage study		Number	ListingDate	
	Data entry:	Data first entered:	01/11/2007	Data updated:	25/10/2018	Statu	s: Completed	

SHI number 1391200 Study number

Item name: Royal Hotel

Location: corner Renshaw and Bullinda Streets Binnaway 2395

Warrumbungle



Caption:	Royal Hotel
Copy right:	Warrumbungle Shire Counil
Image by:	Peter Duggan
Image date:	18/10/2016
Image number:	
Image url:	http://www.environment.nsw.gov.au/maritimeheritageapp/resources/Heritage/shi/WebAP P/34518fac854b02e49d3a03555fc56225217.JPG
Thumbnail url:	http://www.environment.nsw.gov.au/maritimeheritageapp/resources/Heritage/shi/WebAP P/Thumb_test34518fac854b02e49d3a03555fc56225217.JPG
Image:	

SHI number 1391200 Study number

Item name: Royal Hotel

Location: corner Renshaw and Bullinda Streets Binnaway 2395

Warrumbungle



Caption:	Royal Hotel, looking south west, c.2006
Copy right:	Warrumbungle Shire Council
Image by:	Ray Christison
Image date:	
Image number:	
Image url:	http://www.environment.nsw.gov.au/maritimeheritageapp/resources/Heritage/shi/139/139 1200b1.JPG
Thumbnail url:	http://www.environment.nsw.gov.au/maritimeheritageapp/resources/Heritage/shi/139/t_13 91200b1.JPG
Image:	

SHI number 1391200 Study number

Item name: Royal Hotel

Location: corner Renshaw and Bullinda Streets Binnaway 2395

Warrumbungle



Caption:	Leadlight detail above external door of the public bar, Royal Hotel, c.2006
Copy right:	Warrumbungle Shire Council
Image by:	Ray Christison
Image date:	
Image number:	
Image url:	http://www.environment.nsw.gov.au/maritimeheritageapp/resources/Heritage/shi/139/139 1200b2.JPG
Thumbnail url:	http://www.environment.nsw.gov.au/maritimeheritageapp/resources/Heritage/shi/139/t_13 91200b2.JPG
-	


SHI number 1391200 Study number

Page 7 of 7

Item name: Royal Hotel

Location: corner Renshaw and Bullinda Streets Binnaway 2395

Warrumbungle



Caption:	Staircase balustrade detail, Royal Hotel, c.2006
Copy right:	Warrumbungle Shire Council
Image by:	Ray Christison
Image date:	
Image number:	
Image url:	http://www.environment.nsw.gov.au/maritimeheritageapp/resources/Heritage/shi/139/139 1200b3.JPG
Thumbnail url:	http://www.environment.nsw.gov.au/maritimeheritageapp/resources/Heritage/shi/139/t_13 91200b3.JPG

SHI number 1391201 Study number

Warrumbungle

Item name: Royal Hotel

Location: 53-57 John Street Coonabarabran 2357

Address:	53-57 John Street			Planning:	Northern
Suburb/nearest town:	Coonabarabran 2357				
Local govt area: State: Other/former names:	NSW			Parish: County:	Coonabarabran Gowen
Area/group/complex:				Group	ID:
Aboriginal area:	Gamilaroi				
Curtilage/boundary:					
Item type:	Built	Group: Cor	nmercial	Category: Hotel	
Owner:					
Admin codes:		Code 2:		Code 3:	
Current use:	Hotel				
Former uses:	Hotel				
Assessed significance:	Local		Endorsed	significance:	
	The Royal Hotel is an important element of the landscape of the Coonabarabran central business district. The site has hosted public houses since the 1860s. The current hotel represents a continuity of use for a period of over 150 years. The hotel is a signature feature of the Coonabarabran central business district. It is also the only surviving example of a Federation era hotel in Coonabarabran. Modern reconstructions and modifications have reduced the design presentation of the building. It has a high level of local historical, historical association and social significance. It is also considered to have a moderate local level of aesthetic significance, rarity, representativeness and integrity.				

SHI number 1391201 Study number

Item name: Royal Hotel

Location: 53-57 John Street Coonabarabran 2357

Warrumbungle

	 s The site of the Royal Hotel in John Street, Coonabarabran has hosted a number of hotels since the establishmet of the town. Robert and Anna Maria Nelson established their Court House Hotel and a store on land owned by William Field in John Street south of the newly constructed Coonabarabran Court House in the 1860s. The hot has been described as a "roughly built" structure. Robert Nelson died in 1867 and Anna Maria had the licence transferred to her name. In 1868 she took out a slaughtering licence and had a billiard table installed at the hot 						
	transferred to Edward Swords who establi						
	A new Court House Hotel was built by Joseph Gifford in 1875. Gifford purchased the land from William Field Jnr. for £15. The hotel was operated by Dorothea McKinnon who subsequently purchased the property in 1877 for £120. According to Pickette and Campbell the building was an impressive place which featured a billiard room and theatre. In 1878 McKinnon sold the property to Edward Lyons for £700. McKinnon's solicitor, Anthony Brough, held a substantial mortgage over the property which he transferred to Samuel De Sissa (or De Lissa). De Lissa was a wholesale merchant grocer of Barrack Street, Sydney who appears to have speculated heavily in land in western New South Wales. He had previously purchased property in Hill End during the 1872 gold boom.						
	McHugh. McHugh changed the name to t	879 and sold the property to Yearinan statihe Telegraph Hotel, considering its closer9. He sold the property to John Lee in thatal Hotel in its current form.	proximity to the post and				
	A photograph from the 1950s shows the u windows. The hotel verandahs have been	upper storey of the verandah enclosed with reconstructed in the late 20th Century.	fibro cladding and small				
Themes	National theme4. Settlement	State theme Towns, suburbs and villages	Local theme				
Dosignom	3. Economy Unknown	Commerce					
_	Unknown						
Year started:	Year completed:	1912	Circa: No				
	The Royal Hotel appears to have been con brick façade surmounted by a central pedia frontage at ground floor level is decorated	structed in a simplified Federation Filigree ment. The hotel building is constructed of	e style. It features a painted				
Physical condition level:							
Physical condition: Archaeological potential level:							
Archaeological potential Detail: Modification dates:	The verandah has been reconstructed in re steel tube posts, steel railings and a green	-	e insertion of square section				
	In 2005 the façade of the hotel was painted a beer promotion.	d in a unsympathetic yellow, white and bla	ick colour scheme as part of				

SHI number 1391201 Study number

1	Item name:	Royal Hotel					
	Location:	53-57 John Street Coonabarabran 2357					nbungle
		The building should be managed in a way which ensures its ongoing structural and aesthetic integrity. The ongoing management of the building should focus on maintenance of the existing fabric to ensure that it is weatherproof and free of destructive pests. Replacement of building fabric, if required, should ideally be undertaken with elements of matching materials and profiles.					
	Management:	Management cat		Manageme	nt name		
	Further comments:						
	Criteria a): [Historical significance]	The site of the Royal Hotel has hosted public houses since the 1860s. The current hotel represents a continuity of use for a period of over 150 years. The hotel is considered to have high local historical significance.					
	[Historical	late Nineteenth Co	Hotel establishments were operated on this site by various prominent early citizens of Coonabarabran during the late Nineteenth Century. The property has also has associations with the early development of the central section of the John Street central business district. It has high local historical association significance.				
	[Aesthetic/	surviving example	The Royal Hotel is a signature feature of the Coonabarabran central business district. It is also the only surviving example of a Federation era hotel in Coonabarabran. Modern reconstructions and modifications have reduced the design presentation of the building. It has a moderate level of local aesthetic significance.				
	Criteria d): [Social/Cultural significance]	The Royal Hotel significance.	has long associatio	ons with the community of	ECoonabarabran. It ha	as a high level of lo	ocal social
	Criteria e): [Research significance]	The Royal Hotel is considered to have a low level of technical/research significance.					
	Criteria f): [Rarity]			leration era hotels construe an and has a moderate leve		-	s the only
	Criteria g): [Representative]	-	sentative of Federa	ation era hotel design. It ha	as a moderate level of	local significance	in this
1	ntactness/Integrity:	The Royal Hotel r	etains a moderate	level of integrity.			
	References:	Author Pickette, J. & Can	npbell, M.	Title Coonabrabran as it wa	s in the Beginning		Year 1982
	Studies:	Author Ray Christison Peter Duggan		rabran Shire (former) Heri bungle Shire Community F		Number	Year 2006 2018
	Parcels:	Parcel code LOT LOT	Lot number 1 13	Section number	Plan code DP DP	Plan number 1051321 596845	
	Latitude:	-31.274727			Longitude: 14	49.277973	
	Location validity:			S	Spatial accuracy:		
ì							

This report was produced using the State Heritage Inventory application provided by the Heritage Division, Office of Environment and Heritage

SHI number 1391201 Study number

Warrumbungle

Item name: Royal Hotel

Location: 53-57 John Street Coonabarabran 2357

Location				, and mound to
Map name:			Map scale:	
AMG zone:		Easting:	Northing:	
Listing:	Name	Title Heritage study	Number	ListingDate
Data entry:	Data first entered: 01/11/2007	Data updated: 15/10	0/2018	Status: Completed
Image:				
	но.		ROYAL	
		HOTEL ROYAL		TORIA RITTER
		PUBLIC BAR		

Caption:	Royal Hotel, looking east, c.2005
Copy right:	Warrumbungle Shire Council
Image by:	Ray Christison
Image date:	
Image number:	
Image url:	http://www.environment.nsw.gov.au/maritimeheritageapp/resources/Heritage/shi/139/139 1201b1.JPG
Thumbnail url:	http://www.environment.nsw.gov.au/maritimeheritageapp/resources/Heritage/shi/139/t_13 91201b1.JPG

Warrumbungle

Item name: Royal Hotel

Location: 76-80 Bolaro Street Dunedoo 2844

Address:	76-80 Bolaro Street		Planning:	Northern
Suburb/nearest town:	Dunedoo 2844			
Local govt area: State: Other/former names:	-		Parish: County:	
Area/group/complex:			Group	ID:
Aboriginal area:	Wiradjuri			
Curtilage/boundary:				
Item type:	Built	Group: Commercial	Category: Hotel	
Owner:				
Admin codes:		Code 2:	Code 3:	
Current use:	Bed and breakfast			
Former uses:	Hotel			
Assessed significance:	Local		Endorsed significance:	
			motifs. Visually imposing, attract reet of Dunedoo. Important part o	

Item name: Royal Hotel

Location: 76-80 Bolaro Street Dunedoo 2844

Warrumbungle

Historical notes The Royal Hotel was opened in 1911, the first licensee being W Shepherd. Susequent licensees up until World of provenance: War II were, W. D. Smith 1919, A. E. Garling, 1921 to 1923: E. Maquire 1924: J. H. Clifton- 1925: R. A. Fleming, 1937: R. J. Doyle, 1938 and 1939 and J. A. Jenner, 1940.

The Royal Hotel in 1935 was burnt to the ground along with the newsagency, barber shop, billiard room, baker shop, confectionery shop and the stock and station agency. The hotel and most of the adjoining shops were rebuilt. The new Royal Hotel still operates today.

Mudgee Guardian of 22nd July, 1935 reported:

Disastrous Fire at Dunedoo

'The most disastrous fire in the whole history of Dunedoo occurred last Saturday. The Royal Hotel a big old fashioned building, was the first to go and so quickly did the flames spread that practically nothing was saved except a few personal belongings of the inmates The heat was terrific and the crowds which thronged Bolaro Street were forced back to the railway fence on the other side of the street. Soon after the hotel caught fire, the wind, which had been blowing strongly from the north, suddenly veered to the east and it was soon apparent that the whole of the block comprising R. A. Roth's general store, Miss Harvey's drapery, J. Reid's bakers shop, and A. R. Dawson's new agency were doomed.

Willing hands carried the stock from Miss Harvey's and Dawson's business premises, but it was absolutely impossible to salvage anything from Roth's and Reid's. The glare from the fire lit up the scene for miles forming a never-to-be-forgotten scene, awe-inspiring and terrifying. A band of willing workers concentrated on saving Barlett's butcher shop next door to Dawson's news agency and the bake house at the rear of Reid's baker's shop. The latter caught fire time and time again, but being built with iron walls and lined with fibro, it withstood the fierce heat although the roofing timber was charred under the eaves and the window sashes burned out.

The whole of the buildings destroyed were of weatherboard with the exception of Roth's bulk store which was built of iron but contained a large quantity of produce and general goods, and West's blacksmith shop. The latter building was of iron, but being in close proximity to the hotel (on the eastern side) all of the timber work was destroyed. During the height of the fire the high tank stand in the hotel yard caught alight and the big 3, 000 gallon tank at the top came tumbling down to the ground from a height of over 20 feet with a thunderous crash that shook the earth and resounded through the night.

In less than an hour after the fire started the hotel was completely gutted and the next block of shops went equally as quickly once the fire got a good hold. At about 3 a.m. up came a storm, too late of being any assistance in subduing the flames, but sufficient to add confusion to chaos, for the goods which littered the street became subject to another danger, viz. that of being ruined by the rain and the water which flowed beneath the scattered piles of drapery, tobacco, etc. Lorries were requisitioned to take the goods away, but not before a lot of stuff had been ruined.

It is difficult at this stage to estimate the damage but it will run into possibly 15,000 pounds. it was a night of terror for those directly affected by the fire, many of whom never returned to their beds, but walked about disconsolate, till the grey wet morning broke. Some are covered in their loss by insurance some are not. Mr. Harry Evans is a heavy loser, not a penny of insurance had been taken out on his household furniture and effects.

The street presents a melancholy appearance now, where once was a busy section of the shopping Centre of the town. All day long on Saturday a curious crowd halted opposite the desolation to gaze at the gaunt chimneys and smouldering embers. For more than a hundred yards there is nothing to be seen but burnt and blacked debris, all that remained after the conflagration had subsided.'

Unlike the present two storey hotel, the first Royal Hotel building was comprised of only a ground floor. A 1925 photograph shows it was much longer than the existing structure, with a front awning over its own land and a horse hitching rail nearby.

Following the fire Harold Charles Waters was granted a temporary licence to carry on in temporary premises until March, 1936. Tenders were called for new premises in September 1935 by architect V. J. Davis of

Item name:	Royal Hotel		
Location:	76-80 Bolaro Street Dunedoo 2844		Warrumbungle
	O'Connell Street, Sydney. Other example: Hotel, Byron Bay.	s of his work include the Grand Hotel, Bega	a and the Great Northern
	The Royal Hotel closed as a pub c.2008 a	nd now functions as a bed and breakfast.	
Themes	• National theme 8. Culture	State theme Leisure	Local theme
	4. Settlement	Accommodation	
Designer:	V. J. Davis, architect		
Builder:			
Year started:	Year completed:	1935	Circa: Yes
Physical description:	the verandah the walls rise to form a parage motifs and in the centre there is a rendered framed with exposed rafters and Art Deco battens and handrail. The face brickwork of of the parapet. At the rear a similar verand are generally timber framed double hung s	the has a generous two storeyed verandah faci bet which is decorated with brick piers capped square with the words 'Royal Hotel' in reli- style shaped brackets. The balustrade is con- of the hotel is laid in stretcher bond with a s- lah to the front verandah is constructed acro sashes in pairs on the ground floor. Door op th doors with fan lights above on the ground pattern in the ceilings.	ed with fluted rendered ef. The verandah is timber mposed of wide timber oldier course along the top ss the full façade. Windows enings to Bolaro Street
Physical condition level:			
Physical condition: Archaeological potential level:			
Archaeological potential Detail: Modification dates:			
management:	 Continue to maintain building in good ord Continue to record and research this place The curtilage or setting of this building sh 		and that it stands on.
Management:	Management category	Management name	
Further comments:			
Criteria a): [Historical significance]	-	g on this site since 1911. The original, one he hotel stands as a marker of the developm	-
Criteria b): [Historical association significance]			
Criteria c): [Aesthetic/ Technical significance]	• •	olaro Street, Dunedoo. It is a good example or verandah and parapet with Art Deco moti	-

Page 3 of 7

Item name: Royal Hotel

Location	: 76-80 Bolaro Stre	eet Dunedoo 28	44		Warru	mbungle
Criteria d)	:					
[Social/Cultura	1					
significance]					
Criteria e)						
[Research						
significance						
Criteria f)	:					
[Rarity	1					
Criteria g) [Representative	-	s representative	of Interwar period country	hotels.		
Intactness/Integrity	:					
References	: Author		Title			Year
	Roy Cameron		Thematic History of	the Coolah Shire		2004
Studies	: Author	Title			Number	Year
	Hickson & Came		n Shire Community Based I		Day 3 222nd	
	Peter Duggan	Warru	mbungle Shire Community	Based Heritage Stu	dy	2018
Parcels	· Parcel code	Lot number	Section number	Plan code	Plan number	
	LOT	1	3	DP	335461	
Latitude	: -32.01623			Longitude:	149.394667	
Location validity	:			Spatial accuracy:		
Map name	:			Map scale:		
AMG zone	:		Easting:		Northing:	
Listing	: Name		Title		Number	ListingDate
			Heritage study			08/09/2005
Data entry	: Data first entered:	19/10/2004	Data updated:	18/10/2018	Statu	s: Completed

SHI number 1390107 Study number nd September 2004

Item name: Royal Hotel

Location: 76-80 Bolaro Street Dunedoo 2844

Warrumbungle

Image:



Caption:	View of the Royal Hotel in Bolaro Street, Dunedoo.
Copy right:	B.J. Hickson
Image by:	B.J. Hickson
Image date:	22/09/2004
Image number:	
Image url:	http://www.environment.nsw.gov.au/maritimeheritageapp/resources/Heritage/shi/139/139 0107b.jpg
Thumbnail url:	http://www.environment.nsw.gov.au/maritimeheritageapp/resources/Heritage/shi/139/t_13 90107b.jpg
Imaga	

SHI number 1390107 Study number nd September 2004

Item name: Royal Hotel

Location: 76-80 Bolaro Street Dunedoo 2844

Warrumbungle



Caption:	Dunedoo Royal Hotel, north elevation		
Copy right:	Warrumbungle Shire Council		
Image by:	Peter Duggan		
Image date:	18/10/2016		
Image number:			
Image url:	http://www.environment.nsw.gov.au/maritimeheritageapp/resources/Heritage/shi/WebAP		
	P/345365016e697e14acb8d629f295750cda5.JPG		
Thumbnail url:	http://www.environment.nsw.gov.au/maritimeheritageapp/resources/Heritage/shi/WebAP		
	P/Thumb_test345365016e697e14acb8d629f295750cda5.JPG		

SHI number 1390107 Study number nd September 2004

Item name: Royal Hotel

Location: 76-80 Bolaro Street Dunedoo 2844

Warrumbungle



Caption:	Dunedoo Royal Hotel, view looking south east		
Copy right:	Warrumbungle Shire Council		
Image by:	Peter Duggan		
Image date:	15/02/2016		
Image number:			
Image url:	http://www.environment.nsw.gov.au/maritimeheritageapp/resources/Heritage/shi/WebAP		
	P/345deb7a19e11e947cc84a7a98ba6f4e946.JPG		
Thumbnail url:	http://www.environment.nsw.gov.au/maritimeheritageapp/resources/Heritage/shi/WebAP		

ail url: http://www.environment.nsw.gov.au/maritimeheritageapp/resources/Heritage/shi/WebAP P/Thumb_test345deb7a19e11e947cc84a7a98ba6f4e946.JPG

SHI number 1391202 Study number

Warrumbungle

Item name: Rural Bank (former)

Location: 39 John Street Coonabarabran 2357

Address:	39 John Street		Planning: Northern
uburb/nearest town:	Coonabarabran 2357		
Local govt area: State:	-		Parish: Coonabarabran County: Gowen
Other/former names:			
Area/group/complex:			Group ID:
Aboriginal area:	Gamilaroi		
Curtilage/boundary:			
Item type:	Built	Group: Commercial	Category: Bank
Owner:			
Admin codes:		Code 2:	Code 3:
	Offices and studios		
Former uses:			
Assessed significance:	Local	En	ndorsed significance:
Historical notes	 e: building with an attached residence. It has an impressive presence and is considered to have a high level of lo aesthetic significance. The bank is a strong physical expression of the mid twentieth century prosperity and growth of Coonabarabran. It has a moderate level of local historical, social and technical/research significance. The bank building also has a high level of integrity and a moderate level of representativeness. es The site of the former Rural Bank on the corner of John and Cassilis Streets remained a vacant block until the early 20th century. Brain Bros. established a garage and Ford dealership on this site in February 1920 (Coonabarabran DPS Local & Family History Society, p13). The first petrol pump in Coonabarabran was installed on this site in 1925 at a cost of £480. Brain Bros also installed the first radio in the town at this site. With a loudspeaker it " attracted a large audience of listeners on Saturday afternoons, awaiting the results of the races." (Coonabarabran DPS Local & Family History Society, p14). When construction activity was bein undertaken two unidentified bodies were found buried in the site. The bodies were partly decomposed and we relocated into new graves. (Morrissey, 1980) Brain Bros moved their garage and dealership to its present location in 1927 (Coonabarabran DPS Local & Family History Society, p14). The site then remained vacant until purchased by the Rural Bank in 1939, with tenders called for in April of 1 year. The tender of Martin & Stewart of Hurstville was accepted in July and construction of the bank buildin, was carried out in the later half of 1939. The first manager was Mr A. G. Muir, previously at West Wyalong. Prior to constructing its new premises the Rural Bank ran an agency from out of the Commonwealth Bank. 		of the mid twentieth century prosperity and rical, social and technical/research significance. rate level of representativeness. ssilis Streets remained a vacant block until the ealership on this site in February 1920 re first petrol pump in Coonabarabran was installed the first radio in the town at this site. on Saturday afternoons, awaiting the results of ty, p14). When construction activity was being e. The bodies were partly decomposed and were their garage and dealership to its present Society, p14). k in 1939, with tenders called for in April of that d in July and construction of the bank building Mr A. G. Muir, previously at West Wyalong.
Thomas	of the building. This was ap Council, 1939).	proved by Council at its meeting of	14 November 1939 (Coonabarabran Shire
i nemes:	National theme 3. Economy	State theme Commerce	Local theme
	4. Settlement	Towns, suburbs and v	villages
n ·			
Designer:			
_	Unknown	completed: 1939	Circa: No

This report was produced using the State Heritage Inventory application provided by the Heritage Division, Office of Environment and Heritage

SHI number 1391202 Study number

Item name:	Rural Bank (former)	
Location:	39 John Street Coonabarabran 2357	Warrumbungle
Physical description	style of architecture. It is a two storey cavity brick concealed behind a high parapet. Two double heigh	is constructed on a corner block in the Inter-War Art Deco building with a hipped roof clad in glazed terracotta tile at columns address the entry corner. Trachyte steps lead to the provides access to the former bank managers residence.
	-	to motifs including: horizontal recessed banding to the ta plaques, geometric leadlight glazing to the entry fanlight,
Physical condition level:		r and window joinery, timber counter, timber staircase, timber proom and geometric patterned pressed metal ceilings.
Physical condition	The property and its structures are generally in ver-	good condition.
Archaeologica potential level		aeological potential.
Archaeological potential Detail: Modification dates:		
		us on maintenance of the existing fabric to ensure that it is nent of building fabric, if required, should ideally be
Management:	Management category N	lanagement name
Further comments:		
Criteria a): [Historical significance]		k is a strong physical expression of the mid twentieth he site also has associations with the beginnings of the Brain al historical significance.
Criteria b): [Historical association significance]	The bank building has little historical association si	gnificance.
Criteria c): [Aesthetic/ Technical significance]	The bank is a handsome example of an Inter-War A residence. It has an impressive presence, in concert Commonwealth Bank, is considered to have a high	with the neighbouring Inter-War Art Deco style
Criteria d): [Social/Cultural significance]	As an expression of the commercial development of moderate level of local social significance.	f Coonabarabran in the mid 20th century the bank has a
Criteria e): [Research significance]	The bank is a relatively intact example of its kind a technical/research significance.	nd is considered to have a moderate level of local

Page 2 of 10

SHI number 1391202 Study number

	Item name:	Rural Bank (for	mer)				
	Location:	39 John Street Co	oonabarabran 235	7		Warrun	ıbungle
ĺ	Criteria f): [Rarity]	The bank is consi	dered to have a lo	w level of rarity.			
	Criteria g): [Representative]		•	ative of the many former vel of representativeness.		exist in smaller comm	unities. It
]	Intactness/Integrity:	The former Rural I banking chamber.	Bank has a high le	evel of integrity, includin	g the retention of the	e original counter in th	e former
	References:			Title			Year
		Coonabarabran Sh		Coonabarabran Shire			1939 1995
				P. A Pictorial Guide to y F Coonabarabran Distr			
		Morrissey, T.		Memories of Coonab		y Notes. Journal of the	1980
	Studies:	Author Ray Christison	Title	rabran Shire (former) He	ritage Study	Number	Year 2006
		Peter Duggan		bungle Shire Community		dy	2018
	Damaala		.		D 1 1		
	r ai ceis.	Parcel code LOT	Lot number 2	Section number	Plan code DP	Plan number 339408	
	Latitude:	-31.275203			Longitude:	149.278187	
	Location validity:				Spatial accuracy:		
	Map name:				Map scale:		
	AMG zone:			Easting:		Northing:	
	Listing:	Name		Title Heritage study		Number	ListingDate
	Data entry:	Data first entered:	01/11/2007	Data updated:	27/10/2018	Status	: Completed

SHI number 1391202 Study number

Item name: Rural Bank (former)

Location: 39 John Street Coonabarabran 2357

Warrumbungle

Image:



Caption:	Rural Bank (former), view looking north east		
Copy right:	Warrumbungle Shire Council		
Image by:	Peter Duggan		
Image date:	15/12/2015		
Image number:			
Image url:	http://www.environment.nsw.gov.au/maritimeheritageapp/resources/Heritage/shi/WebAP P/345200dce9219e74a16b23e9837efb9a55f.jpg		
Thumbnail url:	http://www.environment.nsw.gov.au/maritimeheritageapp/resources/Heritage/shi/WebAP P/Thumb_test345200dce9219e74a16b23e9837efb9a55f.jpg		

SHI number 1391202 Study number

Item name: Rural Bank (former)

Location: 39 John Street Coonabarabran 2357

Warrumbungle



Caption:	Rural Bank (former), west elevation		
Copy right:	Warrumbungle Shire Council		
Image by:	Peter Duggan		
Image date:	18/10/2016		
Image number:			
Image url:	http://www.environment.nsw.gov.au/maritimeheritageapp/resources/Heritage/shi/WebAP		
	P/345375b74fdec604b16bbd623cf41cd0786.JPG		

P/345375b74fdec604b16bbd623cf41cd0786.JPG Thumbnail url: http://www.environment.nsw.gov.au/maritimeheritageapp/resources/Heritage/shi/WebAP P/Thumb_test345375b74fdec604b16bbd623cf41cd0786.JPG

SHI number 1391202 Study number

Item name: Rural Bank (former)

Location: 39 John Street Coonabarabran 2357

Warrumbungle



Caption:	Rural Bank (former), south elevation
Copy right:	Warrumbungle Shire Council
Image by:	Peter Duggan
Image date:	20/11/2017
Image number:	

Image url: http://www.environment.nsw.gov.au/maritimeheritageapp/resources/Heritage/shi/WebAP P/3454c9a44b05fd74b319eaa92582b814b38.JPG

Thumbnail url: http://www.environment.nsw.gov.au/maritimeheritageapp/resources/Heritage/shi/WebAP P/Thumb_test3454c9a44b05fd74b319eaa92582b814b38.JPG

SHI number 1391202 Study number

Item name: Rural Bank (former)

Location: 39 John Street Coonabarabran 2357

Warrumbungle




Caption:	Rural Bank (former), detail of trachyte base at entry, c.2005
Copy right:	Warrumbungle Shire Council
Image by:	Ray Christison
Image date:	
Image number:	
Image url:	http://www.environment.nsw.gov.au/maritimeheritageapp/resources/Heritage/shi/139/139 1202b3.JPG
Thumbnail url:	http://www.environment.nsw.gov.au/maritimeheritageapp/resources/Heritage/shi/139/t_13 91202b3.JPG
Image	

SHI number 1391202 Study number

Item name: Rural Bank (former)

Location: 39 John Street Coonabarabran 2357

Warrumbungle



Caption:	Rural Bank (former), corner detail, c.2005
Copy right:	Warrumbungle Shire Council
Image by:	Ray Christison
Image date:	
Image number:	
Image url:	http://www.environment.nsw.gov.au/maritimeheritageapp/resources/Heritage/shi/139/139 1202b2.JPG
Thumbnail url:	http://www.environment.nsw.gov.au/maritimeheritageapp/resources/Heritage/shi/139/t_13 91202b2.JPG
Imaga	

SHI number 1391202 Study number

Item name: Rural Bank (former)

Location: 39 John Street Coonabarabran 2357

Warrumbungle



Caption:	Rural Bank (former), detail of facade
Copy right:	Warrumbungle Shire Council
Image by:	Ray Christison
Image date:	
Image number:	
Image url:	http://www.environment.nsw.gov.au/maritimeheritageapp/resources/Heritage/shi/139/139 1202b5.JPG
Thumbnail url:	http://www.environment.nsw.gov.au/maritimeheritageapp/resources/Heritage/shi/139/t_13 91202b5.JPG
Image:	

SHI number 1391202 Study number

Item name: Rural Bank (former)

Location: 39 John Street Coonabarabran 2357

Warrumbungle



Copy right:	Rural Bank (former), detail of carved inset motif, c.2005 Warrumbungle Shire Council Ray Christison
Image date:	
Image number:	
Image url:	http://www.environment.nsw.gov.au/maritimeheritageapp/resources/Heritage/shi/139/139 1202b4.JPG
Thumbnail url:	http://www.environment.nsw.gov.au/maritimeheritageapp/resources/Heritage/shi/139/t_13 91202b4.JPG

SHI number 1390054 Study number Day 1

Warrumbungle

Item name: Sacred Heart Church and Grotto

Location: 9-11 Church Street Coolah 2843

Address:	9-11 Church Street			Planning: Northern
Suburb/nearest town:	Coolah 2843			
Local govt area: State: Other/former names:	e			Parish: Coolah County: Napier
Area/group/complex:				Group ID:
Aboriginal area:	Gamilaroi			
Curtilage/boundary:				
Item type:	Complex / Group	Group:	Religion	Category: Church
Owner:				
Admin codes:		Code 2:		Code 3:
Current use:	Childrens library			
Former uses:	Church			
Assessed significance:	Local			Endorsed significance:
	A fine Federation period Gothic style stone church building is grouped with other related religious buildings including a grotto that served as a WWI memorial to local soldiers who had lost their lives. The church has great architectural merit with fine details such as squared random rubble stone walls, lancet windows, terracotta tiled plaque to the shaped front gable end and at the apex of the roof is an elaborate stone cross in fleuron style.			

It is a place of great social and spiritual value to the local and regional community.

SHI number 1390054 Study number Day 1

Item name: Sacred Heart Church and Grotto

Location: 9-11 Church Street Coolah 2843

Warrumbungle

Historical notes When the first Catholic settlers carne to the Coolah area or where in the town the first Mass was celebrated is a matter of conjecture. Tradition has it that Father O'Reilly was the first priest to service Coolah on his rounds from Merriwa, an established parish in 1874. The Merriwa Baptismal Book of that period records many baptisms of Coolah residents.

Coolah remained in the Parish of Merriwa from 1892 to 1910 when it was then attached to the Gulgong Parish. Father J. Barry was parish priest travelling by horse buggy. From 1911 to 1916 Coolah was part of the Coonabarabran Parish. In 1917 Coolah was again attached to the Gulgong Parish until it was joined with the Dunedoo Parish from 1922 to 1955. In 1956 it became an independent parish with Father John Scanlon (1956-1960) and Father Patrick Kelly (1961-1976), two well remembered priests.

Early Catholic Church services were held for several years in the card parlour of the 'Commercial Hotel' or the 'Top Pub' as it was then called. Sometime between 1885 and 1890 the first Catholic Church was built in the style of the day with weather board lining and a bark roof, on land secured from a publican named Wallace, now part of the grounds of the Coolah Central School. Masses were held quarterly.

The foundation stone for a new Catholic Church was laid by the Right Rev. Bishop Dunne on 9th July, 1905. Within 12 months the Church had been built on its present site, on one acre of land donated by E.J. Scully. It was opened on 10th June, 1906 by the Very Rev. Monsignor Long, Vicar-General of the Diocese of Bathurst, with Father Barry of Coonabarabran as his assistant. The Church was described in the Mudgee Guardian on 21st June, 1906 as follows:

'The church is a handsome structure of white sandstone occupying a commanding position in the township of Coolah, presenting a charming appearance of red roof contrasting with white walls. The exterior is of local sandstone, built up in rock-faced work supported on concrete foundation sufficiently strong to last for ages. The roof of Wunderlich tiles is painted with oxide of Iron of a terra cotta colour. The Interior presents a chaste appearance, the nave being 29 ft, the chancel 12ft by 8 ft of which the vestry is 10 ft by 9 feet. The ceiling, seats and fittings are of polished kauri pine, whilst the chancel rail is highly polished cedar, supported by elaborate brass standards. A richly worked arch divides the nave from the chancel, and the altar is of block design by Louis Gill, of Sydney. The windows are of cathedral glass of variegated tints with ruby margins.

The total cost of the edifice will be about 600 pounds, and the town of Coolah may be congratulated upon having such a fine ecclesiastical building in its midst. The architect was Mr. R.H. Hardwick, of Mudgee, and the edifice was erected by Mr. J. S. Nutt, a Mudgee contractor, who built the Havillah and Wollar Churches to Mr. Hardwick's designs. All these buildings have given every satisfaction, and are architectural triumphs, whilst the work of contractor Nutt is in all cases of the highest order.

On the right hand side of the main entrance there is a tablet upon which is inscribed : 'Foundation stone laid by the Right Rev. Bishop Dunne, July 9, 1905.' This shows that the building has been erected within a year. The land upon which it stands was donated by Mr. E. J. Scully, and comprises an acre on one of the best sites in Coolah.'

Stone for the church was quarried on the Coolah Common by B. Harvey, J. Newcomb and Mr. Ridout. The stone work for the construction of the Church was done by John Quigley. Before the completion of the building 400 pounds had been contributed to the cost of constructing the Church, leaving 200 pounds to be raised.

Erected next to the Church is a small building called the 'Calvary Grotto'. This structure was erected in about 1919 as a memorial to local soldiers who lost their lives in the 1914-18 War.

A new Sacred Heart Church was erected on land almost opposite to the old church and was blessed by the Most Rev. A. R. E. Thomas on Sunday 23rd May, 1982.

SHI number 1390054 Study number Day 1

Location: 9	0-11 Church Street Coolah 2843		Warrumbungle
Themes:	National theme 8. Culture	State theme Religion	Local theme Country Church
	7. Governing	Defence	Memorial WWI
	8. Culture	Religion	Grotto
Designer:	R. H. Hardwick		
Builder:	J. S. Nutt		
Year started:	1906Year completed:	1919	Circa: No
Physical description: A beautiful stone church which faces the street with a bold shaped gable end. At the top of each apex of the is an elaborate stone cross with each end of the cross finishing in fleuron style. The facade towards the street a central timber framed boarded door and to each side a tall lancet arched window. Above the door is a three pointed roundel window.		e. The facade towards the street has	
	The gable above is further decorated with constructed of squared random rubble sto is broken by small dormer roof vents. At sacristy. Inside the church is completely r former sanctuary has been screened off w	ne with attached stone buttresses. The the rear side is a small projecting gas elined with a lowered ceiling of plas	ne roof is clad in corrugated steel. It ble and door leading to the former sterboard. The rear sacristy and
	This whole area is situated in relation to t	he Sacred Heart School.	
	Beside the church on the southern side is brickwork on a high dado of coursed rand the grotto on the eastern side. Within this the side walls are small lancet window op originally clad in diamond pattern asbesto ends. The roof also has a short central spi Grotto accommodates a sculpture of Jesus the foot of the Cross.	dom rubble stone. A large, open, land arched opening is a delicate wrough beings secured with barred screens. os shingles, since replaced with corru re in flat steel sheeting with a cross	eet archway defines the entry into it iron screen and palisade gate. On It has a high pitched gable roof igated steel, with exposed rafter above. Within the interior, the
Physical condition level:			
Physical condition: Archaeological potential level:	Good		
Archaeological potential Detail: Modification dates:	The building no longer serves the purpose	e of a church and has been refurbish	ed as a children's library.
Recommended - management: - -	The grotto had repairs made to cracks in t Continue to maintain building in good or Continue to record and research this plac The curtilage or setting of the church and	der. e's history. l grotto, for purposes of listing where	e applicable shall be taken as
	being the place as described and an area of Management category	Management name	
urther comments:			
Criteria a): [Historical			

This report was produced using the State Heritage Inventory application provided by the Heritage Division, Office of Environment and Heritage

SHI number 1390054 Study number Day 1

	Item name:	Sacred Heart Church and Grotto			
	Location:	9-11 Church Street Coc	olah 2843		Warrumbungle
	Criteria b): [Historical association significance]				
	Criteria c): [Aesthetic/ Technical significance]	overlooking Coolah. Co	ch and Grotto are a fine group of eccle instructed of local rubble stone and fac tscape.		
	Criteria d): [Social/Cultural significance]	It is a place of great soc	ial and spiritual value to the local and	regional community.	
	Criteria e): [Research significance]				
	Criteria f): [Rarity]				
	Criteria g): [Representative]				
1	ntactness/Integrity:				
	References:	Author Roy Cameron	Title Coolah Roman Cathol	lic Church	Year 2005
	Studies:	Author Hickson & Cameron Peter Duggan	Title Coolah Shire Community Based H Warrumbungle Shire Community I	eritage Study Day	mber Year 7 1 2004 2018
	Parcels:	Parcel code Lot n 12	number Section number		number 171590
	Latitude:	-31.826734		Longitude: 149.7107	58
	Location validity:		5	Spatial accuracy:	
	Map name:			Map scale:	
	AMG zone:		Easting:	North	ng:

Data entry: Data first entered:

Listing: Name

Data updated: 27/10/2018

Status: Completed

Number

ListingDate

08/09/2005

Title

Heritage study

SHI number 1390054 Study number Day 1

Item name: Sacred Heart Church and Grotto

Location: 9-11 Church Street Coolah 2843

Warrumbungle

Image:



Caption:	Sacred Heart Church (original) and Grotto
Copy right:	B.J. Hickson
Image by:	B.J. Hickson
Image date:	08/09/2004
Image number:	
Image url:	http://www.environment.nsw.gov.au/maritimeheritageapp/resources/Heritage/shi/139/139 0054b2.jpg
Thumbnail url:	http://www.environment.nsw.gov.au/maritimeheritageapp/resources/Heritage/shi/139/t_13 90054b2.jpg
-	


SHI number 1390054 Study number Day 1

Page 6 of 8

Item name: Sacred Heart Church and Grotto

Location: 9-11 Church Street Coolah 2843

Warrumbungle



Caption:	Sacred Heart church grotto
Copy right:	B.J. Hickson
Image by:	B.J. Hickson
Image date:	08/09/2004
Image number:	
Image url:	http://www.environment.nsw.gov.au/maritimeheritageapp/resources/Heritage/shi/139/139 0054b1.jpg
Thumbnail url:	http://www.environment.nsw.gov.au/maritimeheritageapp/resources/Heritage/shi/139/t_13 90054b1.jpg
Image:	

SHI number 1390054 Study number Day 1

Item name: Sacred Heart Church and Grotto

Location: 9-11 Church Street Coolah 2843

Warrumbungle



Caption:	Sacred Heart Church
Copy right:	Warrumbungle Shire Council
Image by:	Peter Duggan
Image date:	05/12/2017
Image number:	
Image url:	http://www.environment.nsw.gov.au
	P/345620dbbc5f3ce45ebbc660482
Thumbnail url:	http://www.environment.nsw.gov.au

http://www.environment.nsw.gov.au/maritimeheritageapp/resources/Heritage/shi/WebAP
 P/345620dbbc5f3ce45ebbc6604823b0ff2be.JPG
 http://www.environment.nsw.gov.au/maritimeheritageapp/resources/Heritage/shi/WebAP


il url: http://www.environment.nsw.gov.au/maritimeheritageapp/resources/Heritage/shi/WebAl P/Thumb_test345620dbbc5f3ce45ebbc6604823b0ff2be.JPG

SHI number 1390054 Study number Day 1

Item name: Sacred Heart Church and Grotto

Location: 9-11 Church Street Coolah 2843

Warrumbungle



Caption:	Sacred Heart church grotto, view of front
Copy right:	Warrumbungle Shire Council
Image by:	Peter Duggan
Image date:	05/12/2017
Image number:	
Image url:	http://www.environment.nsw.gov.au/maritimeheritageapp/resources/Heritage/shi/WebAP P/345dfadf52e61384dcf96341fd8a2fec600.JPG
Thumbnail url:	http://www.environment.nsw.gov.au/maritimeheritageapp/resources/Heritage/shi/WebAP P/Thumb_test345dfadf52e61384dcf96341fd8a2fec600.JPG
	P/Thumb_(est3450120152e013640Ci9634110622iec600.3PG

SHI number 5066674 Study number

Warrumbungle

Item name: Sacred Heart Convent and School (former)

Location: 13 Church Street Coolah 2843

Address: 13 Church Street Planning: Northern Suburb/nearest town: Coolah 2843 Parish: Coolah Local govt area: Warrumbungle Parish: Coolah State: NSW County: Napier Other/former names: Coolah Convent Group ID: Atrea/group/complex: Group: Group ID: Aboriginal area: Gamilaroi Category: Convent/Nunner Owner: Code 2: Code 3:			
Local govt area: Warrumbungle Parish: Coolah State: NSW County: Napier Other/former names: Coolah Convent Group ID: Atrea/group/complex: Gamilaroi Group ID: Aboriginal area: Gamilaroi Gamilaroi Curtilage/boundary: Item type: Built Group: Religion Owner: Variation (Convent/Nunner) Convent/Nunner			
State: NSW County: Napier Other/former names: Coolah Convent Area/group/complex: Group ID: Aboriginal area: Gamilaroi Curtilage/boundary: Item type: Built Group: Religion Owner: Convent/Nunner			
Aboriginal area: Gamilaroi Curtilage/boundary: Item type: Built Group: Religion Owner:			
Curtilage/boundary: Item type: Built Group: Religion Category: Convent/Nunner Owner:			
Item type: Built Group: Religion Category: Convent/Nunner Owner: Owner: Owner: Owner: Owner: Owner: Owner:			
Owner:			
	у		
Admin codes: Code 2: Code 3:			
Current use: Private residence			
Former uses: Convent and school			
Assessed significance: Local Endorsed significance:			
 Statement of The former Sacred Heart Convent and School is a good example of an Interwar period bungalow style big significance: It was officially opened and blessed by the Rev. Dr. O'Farrell C.M., Bishop of Bathurst, on 20 February and served as a convent and school run by the Sisters of Saint Joseph of the Sacred Heart, first establish Mary McKillop in Penola, South Australia in 1866. 	It was officially opened and blessed by the Rev. Dr. O'Farrell C.M., Bishop of Bathurst, on 20 February, 1921 and served as a convent and school run by the Sisters of Saint Joseph of the Sacred Heart, first established by		

SHI number 5066674 Study number

Warrumbungle

Item name: Sacred Heart Convent and School (former)

Location: 13 Church Street Coolah 2843

Historical notes The convent and school was formally opened and blessed by the Right Reverend Dr. O'Farrell C.M., Bishop of of provenance: Bathurst, on 20 February, 1921. The Rev. Fathers E. P. O'Donnell, P. P. and D. M. O'Reilly of Gulgong and Rev. Father Doran of Coonabarabran assisted. It was the third convent and school in the parish of Gulgong. Dr. O'Farrell had previously opened the Monte Sant' Angelo convent in Dunedoo the previous Sunday. 70 students were already in attendance and the structure and furnishings had cost 1800 pounds. (Freeman's Journal, 24 February, 1921) The Mudgee Guardian of 2 October, 1919 describes the building: 'Situated as it is on a small hill which commands an excellent view of the greater part of the town, the convent is rapidly approaching completion. When handed over the building will prove a notable addition to the architecture of Coolah. The building is of stone, quarried locally, and erected by Messrs. Bush and Trainor, who have the contract for the stonework. According to the plan supplied by Mr. W. J. Sproule, the front entrance is up a flight of steps on to a 7ft. verandah. The reception room, 10ft. x 12ft., is entered from an 8ft. porch. A 5ft. hall leads to the community room on the left, this room having the dimensions of 15ft. x 12ft. Both of these rooms have fire places. On the right is the oratory, 10ft. x 14ft. A 4ft. passage then leads to the rear of the building. On the left is a kitchen of 12ft. x 10ft. Included In the kitchen is the necessary fire place, whilst an pantry, sink, and cupboard are fitted up on three sides of the wall. There is also a serving window let into the community room. Continuing down the passage a bathroom and scullery are provided, and adjoining them is a cubicle, 7ft x 10ft. On the northern side ... are three additional cubicles, each 7ft. x 10ft., and these will be occupied by the teaching sisters. On the northern side a wide verandah extends from the community room to the end of the building. Mr. W. J. Gildea is the contractor for the woodwork required in connection with the building, and the work is proceeding apace under his direction. When finished the convent building will present a very neat appearance, and in keeping with the church and Calvary erected alongside.' It appears the construction was delayed and the teaching staff, comprising of four sisters of St. Joseph, were to temporarily reside in a house near the hospital and scholastic operations were to commence in the church (Mudgee Guardian, 15 January, 1920). The delay was due to the inconvenience in procuring the necessary timber to finish off the woodwork. The primary school was opened on Monday 24 January, 1921 and held in the church with a large enrolment of pupils. In addition to primary education tuition was given in commercial subjects, in music and singing. The school and convent were run by the sisters from 1921 until 1981. The Sisters of St. Joseph were established in Penola, South Australia by Mary McKillop who was dedicated to the education of poor children in distant districts. It was the first religious institute to be established by an Australian. It was established within the Bathurst Diocese at Perthville in 1872 with a convent and had 24 children on the roll. By 1927, the year of its golden jubilee in the diocese, the order had grown to twenty two convents within the Bathurst Diocese where one hundred and twenty eight sisters taught 1,762 children. (National Advocate, 30 Dec, 1927) Themes: National theme State theme Local theme Designer: W. J. Sproule **Builder:** Year started: 1919 Year completed: 1921 Circa: No

This report was produced using the State Heritage Inventory application provided by the Heritage Division, Office of Environment and Heritage

SHI number 5066674 Study number

Item name: Sacred Heart Convent and School (former)

Location: 13 Church Street Coolah 2843

Warrumbungle

Physical description:	The former Sacred Heart Convent and School is a good example of an Interwar period bungalow style building constructed of coursed random rubble stonework with a hipped and gabled roof clad in corrugated iron. There is a wide 'wrap-around' verandah with a hipped roof supported on paired timber posts set on sandstone piers to the south eastern corner of the building addressing both Church Street and Charles Street, which has been partially enclosed with lattice screening. There are timber slatted valances extending between verandah posts to the northern side. Two street facing gabled bays project forward on the southern and eastern sides. Windows are typically timber framed casement sashes with arched top rails, each sash is divided into two panes. Later weatherboard additions are located to the rear, western end of the building.
Physical condition level:	
Physical condition: Archaeological potential level:	
Archaeological potential Detail: Modification dates:	
management:	 Continue to maintain building in good order. Continue to record and research this place's history. The curtilage or setting of this building shall be taken as being the title of the Lot of land that it stands on.
	Management category Management name
Further comments:	
Criteria a): [Historical significance]	
	The former convent has association with the Sisters of Saint Joseph of the Sacred Heart, which was established by Mary McKillop in Penola, South Australia in 1866.
Criteria c): [Aesthetic/ Technical significance]	The former Sacred Heart Convent is a good example of an Interwar period bungalow style building constructed of coursed random rubble stonework with a hipped and gabled roof clad in corrugated iron.
Criteria d): [Social/Cultural significance]	The former convent has a high level of social significance at a local level. It was developed through community action and represents the aspirations of the Catholic community of Coolah.
Criteria e): [Research significance]	
Criteria f): [Rarity]	
Criteria g): [Representative]	

SHI number 5066674 Study number

Item name: Sacred Heart Convent and School (former)

Location: 13 Church Street Coolah 2843

Warrumbungle

Intactness/Integrity:

References:	Author Cameron, R. Coolah Historical	Society	Title Around the Black St Sacred Heart Conver		cal notes	Year 1993 2018
Studies:	Author Peter Duggan	Title Warrumb	oungle Shire Community	Based Heritage Stu	Number dy	Year 2018
Parcels:	Parcel code	Lot number 11	Section number	Plan code DP	Plan number 1171590	
Location validity:	-31.827065			Spatial accuracy:	149.710758	
Map name: AMG zone:			Easting:	Map scale:	Northing:	
Listing:	Name		Title Heritage study		Number	ListingDate
Data entry:	Data first entered:	10/11/2018	Data updated:	18/11/2018	Statu	s: Completed

SHI number 5066674 Study number

Item name: Sacred Heart Convent and School (former)

Location: 13 Church Street Coolah 2843

Warrumbungle

Image:



Copy right:	Sacred Heart Convent, view of entrance porch Coolah Historical Society Noel Gilbert
Image number:	
C	http://www.environment.nsw.gov.au/maritimeheritageapp/resources/Heritage/shi/WebAP P/3453da0867a950647bea72fcc4e1a4d8b7f.jpg http://www.environment.nsw.gov.au/maritimeheritageapp/resources/Heritage/shi/WebAP P/Thumb_test3453da0867a950647bea72fcc4e1a4d8b7f.jpg

SHI number 5066674 Study number

Item name: Sacred Heart Convent and School (former)

Location: 13 Church Street Coolah 2843

Warrumbungle




Caption:	Sacred Heart Convent, view looking north west
Copy right:	Warrumbungle Shire Council
Image by:	Peter Duggan
Image date:	05/12/2017
Image number:	
Image url:	http://www.environment.nsw.gov.au/maritimeheritageapp/resources/Heritage/shi/WebAP
	P/345a4d3c65db1e94478bf584fb277e08400.JPG
Thumbnail url:	http://www.environment.nsw.gov.au/maritimeheritageapp/resources/Heritage/shi/WebAP
	P/Thumb_test345a4d3c65db1e94478bf584fb277e08400.JPG

SHI number 5066674 Study number

Item name: Sacred Heart Convent and School (former)

Location: 13 Church Street Coolah 2843

Warrumbungle



Caption:	Sacred Heart Convent, detail of the north elevation, view looking south west
Copy right:	Warrumbungle Shire Council
Image by:	Peter Duggan
Image date:	05/12/2017
Image number:	
Image url:	http://www.environment.nsw.gov.au/maritimeheritageapp/resources/Heritage/shi/WebAP
	P/3451942057d8e774fd694435ef631680651.JPG
Thumbnail url:	http://www.environment.nsw.gov.au/maritimeheritageapp/resources/Heritage/shi/WebAP

http://www.environment.nsw.gov.au/maritimeheritageapp P/Thumb_test3451942057d8e774fd694435ef631680651.JPG

SHI number 1391203 Study number

Warrumbungle

Item name: Savoy Theatre (former)

Location: 54 Dalgarno Street Coonabarabran 2357

has a high level of integrity.

Address:	54 Dalgarno Street		Planning:	Northern
Suburb/nearest town:	Coonabarabran 2357			
Local govt area: State:	NSW		Parish: County:	Coonabarabran Gowen
Other/former names:	Hi Fi Fashion			
Area/group/complex:			Group	ID:
Aboriginal area:	Gamilaroi			
Curtilage/boundary:				
Item type:	Built G	roup: Recreation and Entertainment	Category: Cinem	na
Owner:				
Admin codes:	Co	ode 2:	Code 3:	
Current use:	Retail			
Former uses:	Cinema			
Assessed significance:	Local	Endorsed sig	gnificance:	
	The former Savoy Theatre is a very good example of Inter-war Art Deco design. Its landmark Modern design features make it a unique element of the streetscapes of Coonabarabran's central business district. It is part of the surviving body of work of recognised cinema design specialists Guy Crick and Bruce Furse who were active in the 1930s. The theatre building is an important element of the mid 20th century built heritage of Coonabarabran. It is one example of the extensive development that took place in the town during the 1930s and 1940s.			
	-	of state historical association significant ficance and a moderate level of local his		

Date: 27/10/2018 Full report
This report was produced using the State Heritage Inventory application provided by the Heritage Division, Office of Environment and Heritage

SHI number 1391203 Study number

Item name: Savoy Theatre (former)

Location: 54 Dalgarno Street Coonabarabran 2357

Warrumbungle

Historical notes The Club Hall was constructed on the site of the current Savoy Theatre in Dalgarno Street, Coonabarabran in of provenance: 1914. This building was a large theatre and public hall constructed in face brick with Edwardian style features. It was a venue for concerts and was very popular. Ted Morrissey recalled that there was always a packed house, with tickets costing 1/- at the back and 2/- at the front. Morrissey recalled the minstrel group who were regular performers at the theatre:

> Jim Morrissey was a comedian, Horace Harper (Bubbles) a singer, Mary Douglas the excellent pianist, Alf Macguire the chief comedian, Ted Morrissey (aged 13 or 14) used to sing solos. Father Lonergan would always play for him. Horace Shorton, a draper, was also a singer. (Morrissey)

The Club Hall was demolished in 1939 to make way for the Savoy Theatre. Approval for this demolition was given by Coonabarabran Shire Council at its meeting of 24 October 1938 (Coonabarabran Shire Council, 1938). The property was owned at the time by Mrs S. A. Bonnington who also owned the Royal Hotel in John Street. In 1939 Mrs Bonnington commissioned cinema architects Guy Crick and Bruce W. Furse of Angel Place, Sydney to design a new cinema. Guy Crick and Bruce Furse developed an architectural practice specialising in cinema design in the 1930s. Following the principles of the Modern movement and examples of German architects Schöffler, Schlönblach and Jacobi, and Erich Mendelsohn Crick and Furse designed many cinemas in New South Wales and collaborated on the design of cinemas in other states. Their designs included the interior of the Metro (formerly Minerva) Theatre, Kings Cross, The Savoy Theatre, Katoomba, Kings Theatres, Ashfield, Chatswood, Epping, Marrickville and Rose Bay, and Piccadilly Theatre, North Adeliade. (Thorne, pp.196-197)

Plans for the cinema were submitted to Council and approved in 1939, however construction was delayed by the outbreak of World War II. Construction of the new cinema was finally completed in 1941. Construction was undertaken by a specialist builder from Newcastle and internal plasterwork was done by local tradespeople. A gala opening was held on 28 May 1941. The programme included a screening of the movies 'The Wizard of Oz' and 'The Fargo Kid'. A short film 'The Hidden Master" and the Australian News were also screened.

The cinema operated until well into the late 20th century. It was built with a Tallowwood floor that provided an excellent dance floor. It was also used for roller skating. Prior to the erection of the Shire Hall in 1970 the Savoy Theatre was the principal public hall in Coonabarabran.

The Sunshine Café, located across the street next door to Robert Neilson and Co.'s store, was a Greek café which serviced the cinema trade. Patrons would cross the road at intermission to buy drinks and treats from the café.

Despite having discontinued the screening of films the building's owners have retained the projection equipment and dress circle seating in place. The building currently houses a fabric, sewing and patchwork supply business, Hi Fi Fashions, operated by Enid Weekes. Enid and her husband had previously operated the cinema.

Themes:	National theme 8. Culture		State theme Leisure	Local theme
	3. Economy		Commerce	
Designer:	Guy Crick & Bruce W.	Furse		
Builder:	Crampton, Newcastle			
Year started:	1939	Year completed:	1941	Circa: No
· ·	The Savoy Theatre is a powerful example of Art Deco cinema design, featuring the following typical characteristics of this style: Emphatic vertical piers; Stepped skyline; banded motif on the front façade.			
	The exterior of the buil scheme.	ding has been retai	ned in almost "as built" condition and reta	ins its original colour
Physical condition				
level:				

Page 3 of 9

Item name:	Savoy Theatre (former)	
Location:	54 Dalgarno Street Coonabarabran 2357	Warrumbungle
Physical condition	The cinema building appears to be generally in very good condition. Interna staircase, dress circle and projection equipment are still in place and intact.	
	The block contains footings of the former Club Hall building. It is consider potential.	ed to have moderate archaeological
Archaeologica potential level		
Archaeological potential Detail:		
Modification dates:	Modification of interior to house retail business, including installation of fa	lse ceiling and internal walls.
	The building should be managed in a way that ensures its ongoing structural The ongoing management of the building should focus on maintenance of th weatherproof and free of destructive pests. Replacement of building fabric, i undertaken with elements of matching materials and profiles.	he existing fabric to ensure that it is
Management:	Management category Management name	
Further comments:		
Criteria a): [Historical significance]	The former Savoy Theatre is an important element of the mid 20th century one example of the extensive development that took place in the town durin a moderate level of local historical significance.	
	The building is part of the surviving body of work of recognised cinema des Furse who were active in the 1930s. It has a moderate state level historical a	
Criteria c): [Aesthetic/ Technical significance]	The former Savoy Theatre is a very good example of Inter-war Art Deco de features make it a unique element of the streetscapes of Coonabarabran's ce level of local aesthetic significance.	
Criteria d): [Social/Cultural significance]	The Savoy Theatre was a centre for community celebration and activity in Construction until the 1970s. It continues to operate as a retail business and significance.	
Criteria e): [Research significance]	The former Savoy Theatre has little technical/research significance.	
Criteria f): [Rarity]	The building is one of few surviving examples of the work of architects Gu moderate state level of rarity.	y Crick and Bruce Furse. It has a
Criteria g): [Representative]	The former Savoy Theatre is representative of the cinemas designed by Guy representative of cinema design in the 1930s. It has a moderate state level of	
Intactness/Integrity:	The former theatre has been modified internally but retains most of its origin level of integrity.	nal fittings and features. It has a high

I

SHI number 1391203 Study number

Item name: Savoy Theatre (former)

Location: 54 Dalgarno Street Coonabarabran 2357

	_					
References:	Author		Title			Year
	Morrissey, T.		Coonabarabran DPS	Archives PDF Files	- Minstrels	
	Thorne, R.		Palaces of Pleasure:	Cinema Design In F	erson, M & Nilsson, N	2001
	Apperly, R., Irving	g, R. & Reynolds, P.	A Pictorial Guide to	Identifying Australi	an Architecture	1995
	Guy Crick & Bruc	e W. Furse	Savoy Theatre, Coon	abarabran		1939
	Coonabarabran Sh	ire Council	Coonabarabran Shire	Council Minute Bo	ok	1938
			Savoy Theatre Gala	Opening Programme	2	1941
Studies:	Author	Title			Number	Year
	Ray Christison	Coonabarat	bran Shire (former) He	ritage Study		2006
	Peter Duggan	Warrumbur	ngle Shire Community	Based Heritage Stu	dy	2018
Parcels:	Parcel code	Lot number	Section number	Plan code	Plan number	
		2		DP	657419	
Latitude:	-31.273775			Longitude:	149.276645	
Location validity:				Spatial accuracy:		
Map name:				Map scale:		
AMG zone:			Easting:		Northing:	
Listing:	Name	-	`itle leritage study		Number	ListingDate
Data entry:	Data first entered:	02/11/2007	Data updated:	27/10/2018	Status	Completed

SHI number 1391203 Study number

Item name: Savoy Theatre (former)

Location: 54 Dalgarno Street Coonabarabran 2357

Warrumbungle

Image:



Caption:	Savoy Theatre, north elevation
Copy right:	Warrumbungle Shire Council
Image by:	Peter Duggan
Image date:	18/10/2016
Image number:	
Image url:	http://www.environment.nsw.gov.au/maritimeheritageapp/resources/Heritage/shi/WebAP
	P/345a748b8cc31134e8483adae3c10e2fda8.JPG
Thumbnail url:	http://www.environment.nsw.gov.au/maritimeheritageapp/resources/Heritage/shi/WebAP
	P/Thumb_test345a748b8cc31134e8483adae3c10e2fda8.JPG

SHI number 1391203 Study number

Item name: Savoy Theatre (former)

Location: 54 Dalgarno Street Coonabarabran 2357

Warrumbungle



Caption:	Norther facade of the former Savoy Theatre, c.2006
Copy right:	Warrumbungle Shire Council
Image by:	Ray Christison
Image date:	
Image number:	
Image url:	http://www.environment.nsw.gov.au/maritimeheritageapp/resources/Heritage/shi/139/139 1203b1.JPG
Thumbnail url:	http://www.environment.nsw.gov.au/maritimeheritageapp/resources/Heritage/shi/139/t_13 91203b1.JPG
Image:	

SHI number 1391203 Study number

Item name: Savoy Theatre (former)

Location: 54 Dalgarno Street Coonabarabran 2357



Caption:	Former Savoy Theatre, detail of vertical fins, c.2006
Copy right:	Warrumbungle Shire Council
Image by:	Ray Christison
Image date:	
Image number:	
Image url:	http://www.environment.nsw.gov.au/maritimeheritageapp/resources/Heritage/shi/139/139 1203b3.JPG
Thumbnail url:	http://www.environment.nsw.gov.au/maritimeheritageapp/resources/Heritage/shi/139/t_13 91203b3.JPG
Image:	

SHI number 1391203 Study number

Item name: Savoy Theatre (former)

Location: 54 Dalgarno Street Coonabarabran 2357

Warrumbungle




Caption:	Decorative plasterwork in ceiling of Savoy Theatre foyer, c.2006
Copy right:	Warrumbungle Shire Council
Image by:	Ray Christison
Image date:	
Image number:	
Imaga unh	http://www.opviropmont.psw.gov.gu/maritimohoritagoopp/rosourcos/Horit/

Image url:	http://www.environment.nsw.gov.au/maritimeheritageapp/resources/Heritage/shi/139/139
	1203b5.JPG
Thumbnail url:	http://www.environment.nsw.gov.au/maritimeheritageapp/resources/Heritage/shi/139/t_13 91203b5.JPG

SHI number 1391203 Study number

Item name: Savoy Theatre (former)

Location: 54 Dalgarno Street Coonabarabran 2357



Caption:	Rear of the former Savoy Theatre viewed from Timor Lane, c.2006
Copy right:	Warrumbungle Shire Council
Image by:	Ray Christison
Image date:	
Image number:	
Image url:	http://www.environment.nsw.gov.au/maritimeheritageapp/resources/Heritage/shi/139/139 1203b6.JPG
Thumbnail url:	http://www.environment.nsw.gov.au/maritimeheritageapp/resources/Heritage/shi/139/t_13 91203b6.JPG

SHI number 5066606 Study number

Warrumbungle

Item name: Seed Shed on 'Unique'

Location: 534 Morriseys Road Bugaldie 2357

Address:	534 Morriseys Road		Planning: Northern
Suburb/nearest town:	Bugaldie 2357		
Local govt area: State: Other/former names:	6		Parish: County:
Area/group/complex:			Group ID:
Aboriginal area:	Gamilaroi		
Curtilage/boundary:			
Item type:	Built Group:	Farming and Grazing	Category: Shed
Owner:			
Admin codes:	Code 2:		Code 3:
Current use:	Storage		
Former uses:	Seed shed		
Assessed significance:	Local	Endorsed si	gnificance:
	The seed shed on Unique is a rare example Italian POWs. The shed walls and roof i allow air movement over the seeds. The the ability to demonstrate seed production	s clad in corrugated iron with pive shed, along with remaining seed of	ting vents along both the long sides to extraction equipment on the site, has

SHI number 5066606 Study number

Item name: Seed Shed on 'Unique'

Location: 534 Morriseys Road Bugaldie 2357

Warrumbungle

Historical notes History notes by Peter Morrissey: of provenance:

Robert John (Jack) Morrissey came to the 40 acre block at the top of Yearinan Valley he called La Perouse Gardens with Happy the horse and a sulky of supplies on 1st August 1923. The block had been drawn in a land ballot by his younger stepsister Kathleen Hagen. Jack inherited the block when Kathleen still in her early twenties had died of consumption (tuberculosis). La Perouse Gardens had abundant natural spring water and Jack, inspired by the Chinese market gardener in Coonabarabran Joe Lee On, wanted to grow fruit and vegetables. Jack started with a bag tent and through hard work eventually established a homestead and with his wife Jesse raised 7 children there.

The Seed Shed at Unique, Morrissey's Road Coonabarabran NSW was built in about 1944, during the period of the Second World War. At that time the property (then known as La Perouse) was owned by Robert John (Jack) Morrissey. Jack and the Morrissey family still working on the farm (Ted, Bob, Rita, Tess and Joan) with farm workers Joe Halter and Claude Maguire produced fresh fruit and vegetables; and was one of the few properties at the time producing vegetable seeds (mainly tomato seeds). This work was considered vital for the War effort as vegetable seed could no longer be easily imported from overseas and fresh fruit and vegetables were needed to supply troop convoys passing through Coonabarabran.

The Government requested the farm to increase production but due to War enlistments there was a shortage of farm workers. The Army offered Land Army girls or Italian prisoners of war (POWs) as extra workers. The farm opted for the Italians and received four Italian POWs: Sergeant Nicosia Emmanuel and Corporal Salvatore Vedda from the regular army; and Privates Puglesisi Dominco and Massima Natalino who were army conscripts.

The POWs were not slave labour. They had to be given full board and lodging and paid the Award wage (to the War Department). The Italians were given the use of a farm house and had their main meals with the Morrissey family. They became part of the little community on the farm and were remembered very fondly by the Morrissey family. The POWs assisted with all aspects of the growing of the fruit and vegetable crops. When the work was not as busy during periods such as Winter time, the Italians were involved with the construction of roads and sheds.

The Italians assisted with the construction of the seed shed. It was built near the tomato seed extracting equipment (the squasher) and used to dry and store seed. The shed was constructed using round ironbark supporting poles with round bush cypress pine rafters. Sawn cypress pine timber was used to attach the army surplus, camouflage-painted, corrugated-iron roofing and cladding. Large tilting vents were placed along both the long sides to allow air movement to dry seeds.

Wet tomato seed from the squasher was labelled and spread on the concrete floor to dry. The seed was raked several times each day until dry enough to place in canvas bags. The bags were stacked on platforms made of empty metal 44-gallon drums to discourage vermin attack until ready to rail to Rumsey's Seeds in Sydney.

Themes:National themeState themeLocal theme

Designer:

Date:

Builder: Ted Morrissey with Italian POWs

Year started:	Year completed:	1944	Circa: Yes
t I	with sawn cypress battens. It is clad in condown, are large pivoting vents to allow air	g constructed of round Ironbark poles and round rugated iron to the walls and gabled roof. Along b movement to dry the seeds. The corrugated iron ad height. The floor is concrete to spread out seed	both long sides, low wall cladding stops
Physical condition level:	Fair		
Physical condition:			

SHI number 5066606 Study number

Warrumbungle

Item name: Seed Shed on 'Unique'

Location: 534 Morriseys Road Bugaldie 2357

Archaeologic: potential leve				
Archaeologica potential Detail Modification dates	d I:			
	÷	in. tting of this site shall be taken as being the woolshed plus 10 i cluding seed extracting equipment should be conserved on site		
Management:	Management categ			
Further comments:				
Criteria a): [Historical significance]	family produced free seeds (mainly tomat	inique was built in about 1944, during the period of the Second sh fruit and vegetables and was one of the few properties at the to seeds). This work was considered vital for the War effort as ported from overseas and fresh fruit and vegetables were need constant and results.	ne time producing versions vegetable seed cou	egetable Ild no
[Historical	The seed shed on Ur	nique is associated with the Morrissey family who drew the bl ith the Italian POWs who helped construct the shed and work		
Criteria c): [Aesthetic/ Technical significance]				
Criteria d): [Social/Cultural significance]				
Criteria e): [Research significance]		with remaining seed extraction equipment on the site, has the in the mid Twentieth Century.	ability to demonstr	ate seed
Criteria f): [Rarity]	The seed shed on U War II.	Inique is a rare intact example of a seed drying and storing sho	ed constructed durir	g World
Criteria g): [Representative]				
ntactness/Integrity:				
References:	Author Morrissey, P.	Title The seed shed		Year 2018
	Author	Title	Number	Year

SHI number 5066606 Study number

Item name: Seed Shed on 'Unique'

Location: 534 Morriseys Road Bugaldie 2357

Parcels:	Parcel code	Lot number 11	Section number	Plan code DP	Plan number 1085800	
Latitude:	-31.210605			Longitude:	149.150559	
Location validity:				Spatial accuracy:		
Map name:				Map scale:		
AMG zone:			Easting:		Northing:	
Listing:	Name	Т	itle		Number	ListingDate

Data entry: Data first entered: 04/10/2018

Data updated: 03/11/2018

Status: Completed

SHI number 5066606 Study number

Item name: Seed Shed on 'Unique'

Location: 534 Morriseys Road Bugaldie 2357

Warrumbungle

Image:



Caption:	Seed Shed on 'Unique', view looking west
Copy right:	Warrumbungle Shire Council
Image by:	Peter Duggan
Image date:	23/01/2018
Image number:	
Image url:	http://www.environment.nsw.gov.au/maritimeheritageapp/resources/Heritage/shi/WebAP
	P/345ac99feb251da4edabfe2190d0318401b.JPG
Thumbnail url:	http://www.environment.nsw.gov.au/maritimeheritageapp/resources/Heritage/shi/WebAP
	P/Thumb_test345ac99feb251da4edabfe2190d0318401b.JPG

SHI number 5066606 Study number

Item name: Seed Shed on 'Unique'

Location: 534 Morriseys Road Bugaldie 2357

Warrumbungle



Caption:	Seed Shed on 'Unique', view looking south west
Copy right:	Warrumbungle Shire Council
Image by:	Peter Duggan
Image date:	23/01/2018
Image number:	
Image url:	http://www.environment.nsw.gov.au/maritimeheritageapp/resources/Heritage/shi/WebAP
	P/345f4e6aa11c27b464eb130ecafdcea830a.JPG
Thumbnail url:	http://www.environment.nsw.gov.au/maritimeheritageapp/resources/Heritage/shi/WebAP P/Thumb_test345f4e6aa11c27b464eb130ecafdcea830a.JPG
	F/Thumb_test34314eoda11c27b404eb130ecal0Ceao30a.JPG

SHI number 5066606 Study number

Item name: Seed Shed on 'Unique'

Location: 534 Morriseys Road Bugaldie 2357



Caption:	Seed Shed on 'Unique', interior view looking south east
Copy right:	Warrumbungle Shire Council
Image by:	Peter Duggan
Image date:	23/01/2018
Image number:	
Image url:	http://www.environment.nsw.gov.au/maritimeheritageapp/resources/Heritage/shi/WebAP
	P/34557c1170cbdbf4dd9849131dce93b7197.JPG
Thumbnail url:	http://www.environment.nsw.gov.au/maritimeheritageapp/resources/Heritage/shi/WebAP
	P/Thumb_test34557c1170cbdbf4dd9849131dce93b7197.JPG
Image:	

SHI number 5066606 Study number

Item name: Seed Shed on 'Unique'

Location: 534 Morriseys Road Bugaldie 2357



Caption:	POWs building seed shed with Claude Macquire and Ted Morrissey
Copy right:	Peter Morrissey
Image by:	unknown
Image date:	
Image number:	
Image url:	http://www.environment.nsw.gov.au/maritimeheritageapp/resources/Heritage/shi/WebAP
	P/345e9d0b6ab053847179d2dc42ab01be342.jpg
Thumbnail url:	http://www.environment.nsw.gov.au/maritimeheritageapp/resources/Heritage/shi/WebAP
	P/Thumb_test345e9d0b6ab053847179d2dc42ab01be342.jpg
Image:	

SHI number **5066606** Study number

Item name: Seed Shed on 'Unique'

Location: 534 Morriseys Road Bugaldie 2357



Caption:	POWs spraying fruit with Joe Halter and Ted Morrisey
Copy right:	Peter Morrissey
Image by:	unknown
Image date:	
Image number:	
Image url:	http://www.environment.nsw.gov.au/maritimeheritageapp/resources/Heritage/shi/WebAP P/3456dd4ffd443674a8f816d0f67d8ad06a2.jpg
Thumbnail url:	http://www.environment.nsw.gov.au/maritimeheritageapp/resources/Heritage/shi/WebAP P/Thumb_test3456dd4ffd443674a8f816d0f67d8ad06a2.jpg
Image:	

SHI number **5066606** Study number

Item name: Seed Shed on 'Unique'

Location: 534 Morriseys Road Bugaldie 2357



-	POWs spraying fruit with Joe Halter and Ted Morrisey Peter Morrissey unknown
Image number:	
Image url:	http://www.environment.nsw.gov.au/maritimeheritageapp/resources/Heritage/shi/WebAP P/3456dd4ffd443674a8f816d0f67d8ad06a2.jpg
Thumbnail url:	http://www.environment.nsw.gov.au/maritimeheritageapp/resources/Heritage/shi/WebAP P/Thumb_test3456dd4ffd443674a8f816d0f67d8ad06a2.jpg

SHI number 1391205 Study number

Warrumbungle

Item name: St Andrew's Anglican Church

Location: 34-36 Lachlan Street Baradine 2396

			ç
Address:	34-36 Lachlan Street		Planning: Northern
Suburb/nearest town:	Baradine 2396		
Local govt area:	Warrumbungle		Parish: Baradine
State: Other/former names:	NSW		County: Baradine
Area/group/complex:	Comilani		Group ID:
Aboriginal area:	Gamilaroi		
Curtilage/boundary:	Duilt	Crown, Policion	Cotogony, Church
Item type:	Bullt	Group: Religion	Category: Church
Owner: Admin codes:		Code 2:	Code 3:
	Church	Code 2:	Code 3:
Current use: Former uses:			
			Endowed significance.
Assessed significance:		h has associations with the d	Endorsed significance: evelopment of the town of Baradine and with a number
	of Baradine district families,	including the Matthews and	Walton families who contributed to its construction. It eavour which led to its construction.
	It has a high level of local historical, historical association, aesthetic and social significance. It also has a moderate level of local technical/research significance. The church is also considered to have a high local level of representativeness and integrity. According to an early map of the township of Baradine the land on which the church was built was dedicated for this purpose in 1878. It was not until 1928 that the building was constructed. Early Anglican services were held in the back of an old hotel in Narren Street, then in the Union Church. On 15 December 1928 the foundation stone of St Andrew's was laid by Mrs Helen Matthews, the senior member of one of the earliest pioneering families in the Baradine area. The minister at the time was the Rev. W. J. Powell and the then Bishop of Armidale, the Rev. Wentworth Shields, was in attendance.		
	determined contractors Price work of Clarry and Eric Matt known local tradesmen who	and Lee laid the concrete an hews and the plumbing was did much work in the town a	tted its 50th year of service says that 'As far as could be d formed the walls etc.' The roof structure was the the work of Mac and Herb Walton. They were well t the time. Every item used inside the building, members of the community. The stained glass windows
	ceremony for the new church Cooper and Olive Carrow of ministers resident in that tow Diocese by common consent	b. Eleven months later the fir Kenebri. At that time Barad n. During World War II the of the Armidale and Bathur	d by Bishop Wentworth Shields, held a dedication st marriage to be celebrated there was that of Arthur ine was still a sub-district of Pilliga and was serviced by church became the responsibility of the Bathurst st Diocese. This decision was later reversed and the remained so until the present day.
	Council was formed and a vie congregation of sufficient size	carage and car found for the te to justify its continuance in the minister. Its members hav	f the parish, was appointed in 1950. A Parochial new incumbent, but while the church has always had a has never been large enough or wealthy enough to been sufficiently dedicated to keep it functioning d to pay a minister's stipend.

Location: 34-36 Lacklan Street Handnic 2396 Warnshungle Image: Scalar Register Regist	Item name:	St Andrew's Anglica	n Church		
8. Culture Religion Drigging: Unknown Build: Unknown Programmer of the programe of the programmer of the programmer of the	Location:	34-36 Lachlan Street B	aradine 2396		Warrumbungle
But et: Ukar started: 128. Yar started: 128. Yar started: 128. Yar started: 128. Yar started: Yar	Themes				Local theme
Year startistic1928Year complete:1929Crea: NoPhysical description:St Andrew's is a very simple, early Twentich Century church with a vestry on its northern side and entry porch at its western end. Three of the external walls are stucceed concrete and the vestbule end site ala in sustated weatherboards. The verient glabbre on its clab in corrugated galavinasid ion There of its supported by timber trasses of unusual configuration and the root is lined with eypress boards. The verient glabbre on its clab in corrugated galavinasid ion The root of its supported by timber trasses of unusual configuration and the root is lined with eypress boards. The verient glabbre on its clab in sustated glass windows of the apper feature the writers of the church reads:TO THE CLORY OF GOD THIS STONE WAS LAD BY HELEN M. MATTHEWS ISTINE TO E 1928Physical condition level:Physical condition level:Recommended level:Physical condition level:Recommended level:Modification dates:Management:Weatherpoor and fire of destructures are well maintained and in excellent condition.Archeoological potential Detail:Monagement:Weatherpoor and free of destructive pests. Replacement of building fabric, it required, should be undertaken with elements of matching materials and profiles.Further commenterItstorical significance:Significance:significance:significance:significance:significance:significance:significance:significance:significance:significance:significance:significance:<	Designer	: Unknown			
Physical description: St Andrew's is a very simple, carly Tventich Century church with a vestry on its northern side and entry porch at its western end. Three of the external walls are stuecoed concrete and the vestibule end is clad in runstated wentherboards. The ventice dig alloc nois its clad in comgutated galavanised iron. The roof is supported by timber trusses of unusual configuration and the roof is lined with cypress boards. The stained glass windows of the apse feature the writers of the four gospels, Matthew, Mark, Lake and John. The foundation stone of the church reads: TO THF: GLORY OF GOD THIS STONE WAS LAID BY HELEN M. MATTHEWS ISTH DEC 1928 For portery and its structures are well maintained and in excellent condition. Archaeological potential level: The property and its structures are well maintained and in excellent condition. Archaeological potential level: Nachaeological potential level; Archaeological significance at the origing management of the building should focus on maintenance of the existing fabric to ensure that it is management: weatherbroof and free of destructive pests. Replacement of building fabric, if required, should be undertaken with clements of matching materials and profiles. Management: As an element of the developing town of Baradine the St Andrew's Anglican Church has a high level of local listorical association significance. significance St Andrew's Anglican Church is a fine example of a mid 20th century regional style gothic building set in facence. significance St Andrew'	Builder	Unknown			
at its western end. Three of the external walls are stuccoed concrete and the vestibule end is clad in rusticated weatherboards. The vented gable roof is clad in corrugated galvanised iron. The roof is supported by timber trusses of unusual configuration and the roof is lined with cypress boards. The stained glass windows of the apse leature the writers of the four gospels, Matthew, Mark, Luke and John.The foundation stone of the church reads: TO THE GLORY OF GOD THIS STONE WAS LAID BY HELEN MATTHEWS ISTH DEC 1928Physical condition level:Physical condition level:The property and its structures are well maintained and in excellent condition. Archaeological potential level:Archaeological potential Detail:Recommended with elements of matching materials and profiles.ManagementKecommendet (Internation)Kecommendet with elements of matching materials and profiles.Management significanceCriteria p: (Historical significance)Criteria p: (Standerdit)Criteria p: (Astatherbar)Criteria p: (Astatherbar)Criteria p: (Astatherbar)Criteria p: (Standerbar)Criteria p: (Astatherbar)Standerw's Anglican Church is a significance.significance (significance)SignificanceSignificanceSignificanceSignificanceSignificanceSignificanceSignificanceSignificanceSignificanceSignificanceSignificanceSignificanceSignificanceSignificanceS	Year started:	1928	Year completed:	1929	Circa: No
TO THE GLORY OF GOD THIS STONE WAS LAID BY HELEN M. MATTHEWS ISTH DEC 1928Physical condition levelThe property and its structures are well maintained and in excellent condition.Archaeological potential levelThe property and its structures are well maintained and in excellent condition.Archaeological potential levelThe property and its structures are well maintained and in excellent condition.Archaeological potential levelThe ongoing management of the building should focus on maintenance of the existing fabric to ensure that it is management:Management:We authorproof and free of destructive pests. Replacement of building fabric, if required, should be undertaken with elements of matching materials and profiles.Further comments:An an element of the developing town of Baradine the St Andrew's Anglican Church has a high level of local historical significance.Significance:Significance.significance:Significance.significance:Significance.significance:Significance.significance:Significance.significance:Significance.significance:Significance.significance:Significance.significance:Significance.significance:Significance.significance:Significance.significance:Significance.significance:Significance.significance:Significance.significance:Significance.significance:Significance.significance:Significance.significance:Significance. </th <th>Physical description:</th> <th>at its western end. Thre weatherboards. The ver trusses of unusual confi</th> <th>e of the external w nted gable roof is c iguration and the ro</th> <th>alls are stuccoed con lad in corrugated ga pof is lined with cyp</th> <th>ncrete and the vestibule end is clad in rusticated lvanised iron. The roof is supported by timber ress boards. The stained glass windows of the apse</th>	Physical description:	at its western end. Thre weatherboards. The ver trusses of unusual confi	e of the external w nted gable roof is c iguration and the ro	alls are stuccoed con lad in corrugated ga pof is lined with cyp	ncrete and the vestibule end is clad in rusticated lvanised iron. The roof is supported by timber ress boards. The stained glass windows of the apse
THIS STONE WAS LAID BY HELEN M. MATTHEWS ISTIDEC 1928 Physical condition level Physical condition level Archaeological potential level Archaeological potential level Archaeological potential level Recommended The orgoing management of the building should focus on maintenance of the existing fabric to ensure that it is watherproof and free of destructive pests. Replacement of building fabric, if required, should be undertaken with elements of matching materials and profiles. Management Management attegory Managements Management of the developing town of Baradine the St Andrew's Anglican Church has a high level of local historical association Further comments: In echurch has associations with many Baradine district families, including the Matthews and Walton families (significance. significance. significance. Criteria bi; Mistorical association In sconstruction. For this reason it has a high level of local historical association significance. Criteria bi; Mistorical association St Andrew's Anglican Church is a fine example of a mid 20th century regional style gothic building set in mature grounds. It is considered to have a high level of acathetic significance at a local level. Technical significance Criteria o; Stocial/Culturu The church has a high level of social significance at a local level. It was developed through community action		The foundation stone o	f the church reads:		
Ivel:Physical conditio::The property and its structures are well maintained and in excellent condition.Archaeological potential level:Archaeological potential Detail:Modification dates:Recommended management:The ongoing management of the building should focus on maintenance of the existing fabric to ensure that it is weatherproof and free of destructive pests. Replacement of building fabric, if required, should be undertaken with elements of matching materials and profiles.Management:Management ategoryFurther comments:Criteria a) isignificance.(Fitstorical significance.Ifistorical significance.Significance: <t< th=""><th></th><th>THIS STONE WAS LA HELEN M. MATTHEV</th><th>AID BY</th><th></th><th></th></t<>		THIS STONE WAS LA HELEN M. MATTHEV	AID BY		
Archaeological potential level:Archaeological potential Detail:Modification dates:Modification dates:Modification dates:Management:weatherproof and free of destructive pests. Replacement of building fabric, if required, should be undertaken with elements of matching materials and profiles.Management:Management:Management:Further comments:Criteria a): 					
potential Detail:Modification dates:RecommendedThe ongoing management of the building should focus on maintenance of the existing fabric to ensure that it is weatherproof and free of destructive pests. Replacement of building fabric, if required, should be undertaken with elements of matching materials and profiles.Management:Management categoryManagement:Management categoryManagement:Management categoryManagement:Management categoryManagement:Management nameFurther comments:As an element of the developing town of Baradine the St Andrew's Anglican Church has a high level of local historical significance.Itilistorica: significance:The church has associations with many Baradine district families, including the Matthews and Walton families who participated in its construction. For this reason it has a high level of local historical association significance.Criteria c): significance:St Andrew's Anglican Church is a fine example of a mid 20th century regional style gothic building set in mature grounds. It is considered to have a high level of aesthetic significance at a local level.Criteria d): significance:The church has a high level of social significance at a local level. It was developed through community action and represents the aspirations of the Anglican community of Baradine.	Archaeological	1	uctures are well ma	aintained and in exc	ellent condition.
management:weatherproof and free of destructive pests. Replacement of building fabric, if required, should be undertaken with elements of matching materials and profiles.Management:Management categoryManagement nameFurther comments:As an element of the developing town of Baradine the St Andrew's Anglican Church has a high level of local historical significance.Criteria a): (Historical association significance]As an element of the developing town of Baradine the St Andrew's Anglican Church has a high level of local historical significance.Criteria b): (Historical association significance]The church has associations with many Baradine district families, including the Matthews and Walton families who participated in its construction. For this reason it has a high level of local historical association significance.Criteria c): (Aesthetic/ Technical significance]St Andrew's Anglican Church is a fine example of a mid 20th century regional style gothic building set in mature grounds. It is considered to have a high level of aesthetic significance at a local level. Technical significance]Criteria d): (Social/Cultural)The church has a high level of social significance at a local level. It was developed through community action and represents the aspirations of the Anglican community of Baradine.	potential Detail:				
ManagementManagement categoryManagement nameFurther comments:Criteria a): (Historical significance)As an element of the developing town of Baradine the St Andrew's Anglican Church has a high level of local historical significance.Criteria b): (Historical association significance)The church has associations with many Baradine district families, including the Matthews and Walton families who participated in its construction. For this reason it has a high level of local historical association significance.Criteria c): (Jesthetic/ Technical significance)St Andrew's Anglican Church is a fine example of a mid 20th century regional style gothic building set in mature grounds. It is considered to have a high level of aesthetic significance at a local level.Criteria d): (Social/Cultura)The church has a high level of social significance at a local level. It was developed through community action and represents the aspirations of the Anglican community of Baradine.	management:	weatherproof and free of	f destructive pests.	Replacement of bui	-
Criteria a): [Historical significance]As an element of the developing town of Baradine the St Andrew's Anglican Church has a high level of local historical significance.Criteria b): [Historical association significance]The church has associations with many Baradine district families, including the Matthews and Walton families who participated in its construction. For this reason it has a high level of local historical association significance.Criteria c): [Aesthetic/ Technical significance]St Andrew's Anglican Church is a fine example of a mid 20th century regional style gothic building set in mature grounds. It is considered to have a high level of aesthetic significance at a local level.Criteria d): [Social/CulturalThe church has a high level of social significance at a local level. It was developed through community action and represents the aspirations of the Anglican community of Baradine.					it name
[Historical significance]historical significance.Criteria b): [Historical associationThe church has associations with many Baradine district families, including the Matthews and Walton families who participated in its construction. For this reason it has a high level of local historical association significance]Criteria c): [Aesthetic/ Technical significance]St Andrew's Anglican Church is a fine example of a mid 20th century regional style gothic building set in mature grounds. It is considered to have a high level of aesthetic significance at a local level.Criteria d): [Social/Cultural]The church has a high level of social significance at a local level. It was developed through community action and represents the aspirations of the Anglican community of Baradine.	Further comments:				
[Historical association significance]who participated in its construction. For this reason it has a high level of local historical association significance.Criteria c): [Aesthetic/ Technical significance]St Andrew's Anglican Church is a fine example of a mid 20th century regional style gothic building set in mature grounds. It is considered to have a high level of aesthetic significance at a local level.Criteria d): [Social/Cultural]The church has a high level of social significance at a local level. It was developed through community action and represents the aspirations of the Anglican community of Baradine.	[Historical		veloping town of E	Baradine the St And	ew's Anglican Church has a high level of local
[Aesthetic/ Technical significance] mature grounds. It is considered to have a high level of aesthetic significance at a local level. Technical significance] The church has a high level of social significance at a local level. It was developed through community action [Social/Cultural] The church has a high level of social significance at a local level. It was developed through community action and represents the aspirations of the Anglican community of Baradine.	[Historical association	who participated in its c	•		
[Social/Cultural and represents the aspirations of the Anglican community of Baradine.	[Aesthetic/ Technical	-		-	
	[Social/Cultural	-	-		

	Item name:	St Andrew's An	glican Church				
	Location:	34-36 Lachlan Str	eet Baradine 239	6		Warrur	nbungle
				al to provide information r erate level of local technic			dings in
	Criteria f): [Rarity]			style church buildings conce in relation to rarity.	nstructed in the mi	d 20th century. It is co	onsidered
				rches built in the mid 20th ced towards its constructio			
]	Intactness/Integrity:	-	ican Church has a	high level of integrity.			
	References:	Author Hadfield, J.		Title St Andrews Anglican	Church		Year 2006
		Davies, P. & Staas	, R.	Church Buildings: Gu	idelines for their ca	are and conservation	1998
	Studies:	Author Ray Christison Peter Duggan		rabran Shire (former) Her bungle Shire Community I		Number dy	Year 2006 2018
	Parcels:	Parcel code	Lot number 7	Section number 13	Plan code DP	Plan number 758051	
	Latitude:	-30.948378			Longitude:	149.065263	
	Location validity:			\$	Spatial accuracy:		
	Map name:				Map scale:		
	AMG zone:			Easting:		Northing:	
	Listing:	Name		Title Heritage study		Number	ListingDate
	Data entry:	Data first entered:	05/11/2007	Data updated:	06/10/2018	Status	s: Completed

SHI number 1391205 Study number

Item name: St Andrew's Anglican Church

Location: 34-36 Lachlan Street Baradine 2396

Warrumbungle

Image:



Caption:	St Andrew's Anglican Church, view from Lachlan Street
Copy right:	Warrumbungle Shire Council
Image by:	Peter Duggan
Image date:	08/12/2017
Image number:	
Image url:	http://www.environment.nsw.gov.au/maritimeheritageapp/resources/Heritage/shi/WebAP
	P/34555824fb17aca45d39c5e65cacce8ed5b.JPG
Thumbnail url:	http://www.environment.nsw.gov.au/maritimeheritageapp/resources/Heritage/shi/WebAP
	P/Thumb_test34555824fb17aca45d39c5e65cacce8ed5b.JPG

SHI number 1391205 Study number

Item name: St Andrew's Anglican Church

Location: 34-36 Lachlan Street Baradine 2396

Warrumbungle



Caption:	St Andrew's Anglican Church, north elevation, c.2005
Copy right:	Warrumbungle Shire Council
Image by:	Ray Christison
Image date:	
Image number:	
Image url:	http://www.environment.nsw.gov.au/maritimeheritageapp/resources/Heritage/shi/139/139 1205b1.JPG
Thumbnail url:	http://www.environment.nsw.gov.au/maritimeheritageapp/resources/Heritage/shi/139/t_13 91205b1.JPG
Imagai	

SHI number 1391205 Study number

Item name: St Andrew's Anglican Church

Location: 34-36 Lachlan Street Baradine 2396

Warrumbungle



Caption:	St Andrew's Anglican Church, view looking south east, c.2005
Copy right:	Warrumbungle Shire Council
Image by:	Ray Christison
Image date:	
Image number:	
Image url:	http://www.environment.nsw.gov.au/maritimeheritageapp/resources/Heritage/shi/139/139 1205b2.JPG
Thumbnail url:	http://www.environment.nsw.gov.au/maritimeheritageapp/resources/Heritage/shi/139/t_13 91205b2.JPG
Image	

SHI number 1391205 Study number

Item name: St Andrew's Anglican Church

Location: 34-36 Lachlan Street Baradine 2396



St Andrew's Anglican Church, foundation stone, c.2005
Warrumbungle Shire Council
Ray Christison
http://www.environment.nsw.gov.au/maritimeheritageapp/resources/Heritage/shi/139/139 1205b3.JPG
http://www.environment.nsw.gov.au/maritimeheritageapp/resources/Heritage/shi/139/t_13 91205b3.JPG

SHI number 1391206 Study number

Item name: St Andrew's Presbyterian Church (former)

Location: 2	20-24 Bligh Street Baradine 239	6		Warrumbungle
Address:	20-24 Bligh Street		Planning:	Northern
Suburb/nearest town:	Baradine 2396			
Local govt area: State: Other/former names:	•			Baradine Baradine
Area/group/complex:			Group	ID:
Aboriginal area:	Gamilaroi			
Curtilage/boundary:				
Item type:	Built	Group: Religion	Category: Churc	h
Owner:				
Admin codes:		Code 2:	Code 3:	
Current use:	Private residence			
Former uses:	Church			
Assessed significance:	Local		Endorsed significance:	
	St Andrew's Presbyterian Church has associations with the development of the town of Baradine and with many Baradine district families, including the Gilchrist, Beasley, Greenhalgh, Richardson Magann, Wangmann, Underwood, Rogers, Treasure, Matthews and Bower families who all contributed to the construction of the building and its grounds. It is also representative of the high level of community endeavour which led to its construction.		Wangmann, truction of the	
	e		d social significance. It also has ch is also considered to have a hi	

SHI number 1391206 Study number

Item name: St Andrew's Presbyterian Church (former)

Location: 20-24 Bligh Street Baradine 2396

Warrumbungle

Historical notes It was on 16 May 1882 that the Coonabarabran district was first formed into a charge by the Presbyterian
 of provenance: Church. The Rev. James Lamont was inducted as its first minister. Baradine was one of the many preaching centres included this area. Early church services were held in private homes. The Presbyterian congregation in Baradine held regular services in the Union Church building after it was constructed some time around 1899.

The first step towards the construction of a dedicated Presbyterian Church was taken on 8 August 1932 when a congregational meeting was held to discuss the proposition to build a church. A committee, including Mr David Gilchrist, Fred Beasley, Roy Greenhalgh, Harold Richardson and the Misses Joan and Beth Beasley, was formed. Another congregational meeting in 19 March 1933 sought permission from the State Assembly of the Presbyterian Church to acquire 1.5 acres on which to erect the building. The purchase price was £125. At the time a fixed deposit with the Baradine branch of the CBC Bank was due for maturity. This was withdrawn and placed in an existing account with the Commonwealth Savings Bank titled Church Building Fund.

Sheoak for the pews was cut locally and milled by Wilbur Wangmann. An old Bible which had been in the Gilchrist family since 1869 was rebound and presented to the church. The Hymn Board was installed as a memorial from the Magann family and the communion table and chairs were a presentation from the Hatton family. Ishbel Kelly (McDonald) donated the fence and Jim Underwood has indicated that the floorboards were milled at his father's Rocky Creek sawmill. The solicitor Mr P. E. Rogers did the land transfer free of charge, Morley Treasure drew up the specifications for the building and Seth Matthews was the builder. Others who donated their expertise and time included Gwen Bower (Beasley), the town's leading gardener at the time who selected and nurtured the trees in the churchyard. The Presbyterian ladies organised and catered for flower shows and balls, and stocked many street stalls with cakes, plants and garden produce as the Progress Association would allow them to hold.

The foundation stone was laid on 19 July 1939 by the widow of Harold Richardson, one of the church's most enthusiastic supporters who died too soon to see the project completed. The opening and dedication took place in September 1940.

The bell was a gift from Scotland, first used at the Union Church in Baradine and installed at St Andrew's some years later.

Themes:	National theme 8. Culture		State theme Religion	Local theme
Designer:	Morley Treasure			
Builder:	Seth Matthews			
Year started:	1939	Year completed:	1940	Circa: No
cal description:	St Andrew's is built in	a Twentieth Centur	y Gothic Style. The finely buttressed brick	walls of the church are

Physical description: St Andrew's is built in a Twentieth Century Gothic Style. The finely buttressed brick walls of the church are constructed in Flemish bond. The lancet arches of the windows and the roundel in the gable end are highlighted with contrasting bricks. The vestibule is set within a squat tower-like structure almost reminiscent of Norman style churches. Windows are steel-framed with leaded glass inserts. The building is topped with a corrugated iron roof. The front steps include fine wrought iron railings.

A foundation stone set into the front wall has the following inscription:

TO THE GLORY OF GOD THIS FOUNDATION STONE WAS LAID BY MRS. H. RICHARDSON 19TH JULY 1939

The church is set on a corner block, the boundary of which is defined by a brick and wrought iron fence. This is very similar to the fence surrounding the Presbyterian church in Coonabarabran and seems to have been constructed at the same time as the front fence of the neighbouring Masonic Lodge. It may date from the 1950s.

SHI number 1391206 Study number

		St
Item name:	St Andrew's Presbyterian Church (former)	
Location:	20-24 Bligh Street Baradine 2396 Warrumb	ungle
Physical condition level		
	n : The property and its structures appear to be in good condition. The archaeological potential of the site is	\$
Archaeologica potential level		
Archaeologica potential Detail Modification dates:	1:	
	d The ongoing management of the building should focus on maintenance of the existing fabric to ensure that weatherproof and free of destructive pests. Replacement of building fabric, if required, should be undertain with elements of matching materials and profiles.	
Management:	Management category Management name	
Further comments:		
Criteria a): [Historical significance]	historical significance. Elements of the building such as the floors and timber furniture also have direct	of local
[Historical association	The church has associations with many Baradine district families, including the Gilchrist, Beasley, Green Richardson Magann, Wangmann, Underwood, Rogers, Treasure, Matthews and Bower families who all contributed to the construction of the building an its grounds. For this reason it has a high level of local historical association significance.	ıhalgh,
Criteria c): [Aesthetic/ Technical significance]	grounds. It is part of a community precinct set along Darling Street between Lachlan and Bligh Streets. It considered to have a high level of aesthetic significance at a local level.	
Criteria d): [Social/Cultural significance]	and represents the aspirations of the Presbyterian community of Baradine.	action
[Research	The church building has the potential to provide information regarding the construction of church building the mid 20th century. It also has the potential to provide information on timbers milled at Wangmann's M the Rocky Creek mill. It has a moderate level of local technical/research significance	
Criteria f): [Rarity]		idered
Criteria g): [Representative]	of the people of Baradine who worked towards its construction. It has a high level of local significance in	
ntactness/Integrity:	regard. St Andrew's Presbyterian Church has a high level of integrity.	
References:	Author Title	Year

Item name: St Andrew's Presbyterian Church (former) Location: 20-24 Bligh Street Baradine 2396 Warrumbungle Studies: Author Title Number Year Ray Christison Coonabarabran Shire (former) Heritage Study 2006 Warrumbungle Shire Community Based Heritage Study 2018 Peter Duggan Parcels: Parcel code Lot number Section number Plan code Plan number 1 9 DP 758051 Latitude: -30.947446 Longitude: 149.067456 Spatial accuracy: Location validity: Map name: Map scale: AMG zone: Easting: Northing: Listing: Name Title Number ListingDate Heritage study Data entry: Data first entered: 05/11/2007 Data updated: 28/10/2018 Status: Completed

Date: 28/10/2018 Full report This report was produced using the State Heritage Inventory application provided by the Heritage Division, Office of Environment and Heritage

SHI number 1391206 Study number

Item name: St Andrew's Presbyterian Church (former)

Location: 20-24 Bligh Street Baradine 2396

Warrumbungle

Image:



Caption:	St Andrew's Presbyterian Church Baradine
Copy right:	Warrumbungle Shire Council
Image by:	Peter Duggan
Image date:	08/12/2017
Image number:	
Image url:	http://www.environment.nsw.gov.au/maritimeheritageapp/resources/Heritage/shi/WebAP
	P/345e996e105cf3448ae95c0e34169a32237.JPG
Thumbnail url:	http://www.environment.nsw.gov.au/maritimeheritageapp/resources/Heritage/shi/WebAP P/Thumb_test345e996e105cf3448ae95c0e34169a32237.JPG

SHI number 1391206 Study number

Item name: St Andrew's Presbyterian Church (former)

Location: 20-24 Bligh Street Baradine 2396

Warrumbungle



Caption:	St Andrew's Presbyterian Church, Baradine viewed from the corner of Darling & Bligh
	Streets, c.2005
Copy right:	Warrumbungle Shire Council
Image by:	Ray Christison
Image date:	
Image number:	
Image url:	http://www.environment.nsw.gov.au/maritimeheritageapp/resources/Heritage/shi/139/139 1206b2.JPG
Thumbnail url:	http://www.environment.nsw.gov.au/maritimeheritageapp/resources/Heritage/shi/139/t_13 91206b2.JPG
T	

SHI number 1391206 Study number

Item name: St Andrew's Presbyterian Church (former)

Location: 20-24 Bligh Street Baradine 2396



Caption:	St Andrew's Presbyterian Church Baradine, foundation stone, c.2005
Copy right:	Warrumbungle Shire Council
Image by:	Ray Christison
Image date:	
Image number:	
Image url:	http://www.environment.nsw.gov.au/maritimeheritageapp/resources/Heritage/shi/139/139 1206b3.JPG
Thumbnail url:	http://www.environment.nsw.gov.au/maritimeheritageapp/resources/Heritage/shi/139/t_13 91206b3.JPG

SHI number 1391207 Study number

Warrumbungle

Item name: St Andrew's Presbyterian Church Coonabarbran

Location: 12 John Street Coonabarbran 2357

			() and angle
Address:	12 John Street		Planning: Northern
Suburb/nearest town:	Coonabarbran 2357		
Local govt area: State: Other/former names:	-		Parish: Coonabarabran County: Gowen
Area/group/complex:			Group ID:
Aboriginal area:	Gamilaroi		
Curtilage/boundary:			
Item type:	Built	Group: Religion	Category: Church
Owner:			
Admin codes:		Code 2:	Code 3:
Current use:	Church		
Former uses:	Church		
Assessed significance:	Local	J	Endorsed significance:
	high level of local histo with the practice of Pre its purchase the site on	rical significance. Elements of the buil sbyterianism in New South Wales over which the church is located has associa bran, including Robert Neilson. For thi	oing development of Coonabarabran and has a lding such as the pews also have direct associations r an extended period. Through their trusteeship of ations with a number of the prominent early s reason it has a moderate level of local historical
	post-war modernist chu district. They are also r part of the Coonabaraba	rch buildings of 1967 are evidence of t are examples of this style within the Co ran town centre. It is considered to have	ion period Gothic style building. The associated the ongoing practice of Presbyterianism in the ponabarabran district. The complex is a prominent e a high level of aesthetic significance at a local ents the aspirations of the Presbyterian community

The church is also considered to have a high local level of rarity and representativeness.

of Coonabarabran and has a high level of social significance.

SHI number 1391207 Study number

Item name:	St Andrew's Presbyterian C	Church Coonabarbran		
Location:	12 John Street Coonabarbran 2	357	Warrumbungle	
	The first clergyman to visit the Castlereagh region was the Presbyterian Rev. Colin Stewart who made regular visits from his home in the Lithgow Valley from 1839. As Stewart was under the patronage of Andrew Brown of Cooerwull it is not surprising that he included the Brown and Walker properties of the Castlereagh on his itinerary. It was on 16 May 1882 that the Coonabarabran district was first formed into a charge by the Presbyterian Church. The Rev. James Lamont was inducted as its first minister.			
		for a church in 1875. This was held u nder Ferguson and Thomas Deans. Ea	nder trust by Robert Neilson, James Muir, rly church services were held in the	
	A manse was built in the 1880s while the Reverend John Joy Thorpe was presiding over the congregation. It cost £2,500. A church building was constructed on the corner of John and Cassilis Streets in 1914 in a Federation Gothic style. This church was constructed at a cost of £750. In 1920 the original Methodist Church building was purchased and relocated next to the Presbyterian church to serve as a Sunday School and hall. (Binnaway Centenary Committee, p.24)			
		Pews from the original St Stephen's Presbyterian Church in Sydney were also purchased for use by the Presbyterian Church in Coonabarabran.		
	constructed in 1967. These are building. The foundation stone	in post-war modernist style and are l	Substantial extensions to the church were inked to the original gothic style church by His Excellency The Right Honourable	
Themes	National theme 8. Culture	State theme Religion	Local theme	
Designer:	Unknown			
Builder:	Unknown			
Year started:	1914 Year co	mpleted: 1967	Circa: No	
Physical description:		tion Gothic style church hall was cons	ex of buildings that were constructed in two structed in 1914. This brick building features	
	in 1967. A brick and wrought is plaque indicating that it was ere	ron memorial fence defines the street	odernist style buildings that were constructed boundaries of the site. This fence contains a eginald George Nash and to his memory".	
Physical condition level:				
Physical condition: Archaeological potential level:		are generally in very good condition.		
Archaeological potential Detail: Modification dates:		n 1914. Major modernist style extensi	ions constructed in 1967.	
management:	The ongoing management of the weatherproof and free of destruct	ctive pests. Replacement of building f tching materials and profiles. The fen	ace of the existing fabric to ensure that it is abric, if required, should ideally be	
Management:	Management category	Management nam	e	

SHI number 1391207 Study number

Item name: St Andrew's Presbyterian Church Coonabarbran

Location: 12 John Street Coonabarbran 2357 Warrumbungle **Further comments:** Criteria a): St Andrew's Presbyterian Church is representative on the ongoing development of Coonabarabran. It has a high [Historical level of local historical significance. Elements of the building such as the pews also have direct associations significance] with the practice of Presbyterianism in New South Wales over an extended period. Criteria b): Through their trusteeship of its purchase the site on which the church is located has associations with a number [Historical of the prominent early residents of Coonabarabran, including Robert Neilson. For this reason it has a moderate association level of local historical association significance. significance] Criteria c): St Andrew's Presbyterian Church is a good example of a modestly executed Federation Gothic style building. [Aesthetic/ The associated post-war modernist church buildings of 1967 are evidence of the ongoing practice of Technical Presbyterianism in the district. They are also rare examples of this style within the Coonabarabran district. The significance] complex is a prominent part of the Coonabarabran town centre. It is considered to have a high level of aesthetic significance at a local level. Criteria d): The church has a high level of social significance at a local level. It was developed through community action [Social/Cultural and represents the aspirations of the Presbyterian community of Coonabarabran. significance] Criteria e): The church building has the potential to provide information regarding the construction of church buildings in **[Research** the early and later 20th century. It has a moderate level of local technical/research significance significance] The complex of buildings is rare within the former Coonabarabran Shire. It is considered to possess a high level Criteria f): [Rarity] of local heritage significance in relation to rarity. Criteria g): The church is representative of churches built and extended during the 20th century and is also representative of [Representative] the endeavour of the people of Coonabarabran who worked towards its construction. It has a high level of local significance in this regard. Intactness/Integrity: Both phases of St Andrew's Presbyterian Church have a high level of integrity. **References:** Author Title Year Pickette, J. & Campbell, M. 1983 Coonabarabran as it was in the beginning Studies: Author Title Number Year Ray Christison Coonabarabran Shire (former) Heritage Study 2006 Peter Duggan Warrumbungle Shire Community Based Heritage Study 2018 Parcels: Parcel code Lot number Section number Plan code Plan number 1087988 1 DP Latitude: -31.275698 Longitude: 149.277943 Location validity: Spatial accuracy: Map name: Map scale: AMG zone: **Easting:** Northing: Listing: Name Title Number ListingDate

Heritage study

This report was produced using the State Heritage Inventory application provided by the Heritage Division, Office of Environment and Heritage

SHI number 1391207 Study number

Item name: St Andrew's Presbyterian Church Coonabarbran

Location: 12 John Street Coonabarbran 2357

Data entry: Data first entered: 05/11/2007

Data updated: 16/10/2018

Warrumbungle

Status: Completed

SHI number 1391207 Study number

Item name: St Andrew's Presbyterian Church Coonabarbran

Location: 12 John Street Coonabarbran 2357

Warrumbungle

Image:

Image missing

Caption:	St Andrew's Presbyterian Church
Copy right:	Warrumbungle Shire Council
Image by:	Peter Duggan
Image date:	18/10/2016
Image number:	
Image url:	http://www.environment.nsw.gov.au/maritimeheritageapp/resources/Heritage/shi/WebAP P/34584f32953dc5343ef816b0c1dfeabbde5.JPG
Thumbnail url:	http://www.environment.nsw.gov.au/maritimeheritageapp/resources/Heritage/shi/WebAP P/Thumb_test34584f32953dc5343ef816b0c1dfeabbde5.JPG

Image:



Caption:St Andrew's Presbyterian Church, looking south west, c.2005Copy right:Warrumbungle Shire CouncilImage by:Ray ChristisonImage date:Image date:

SHI number 1391207 Study number

Item name: St Andrew's Presbyterian Church Coonabarbran

Location: 12 John Street Coonabarbran 2357

Warrumbungle

Image number:

Image url:	http://www.environment.nsw.gov.au/maritimeheritageapp/resources/Heritage/shi/139/139 1207b1.JPG
Thumbnail url:	http://www.environment.nsw.gov.au/maritimeheritageapp/resources/Heritage/shi/139/t_13 91207b1.JPG

Image:



Caption:	St Andrew's Presbyterian Church, view of entry gates, c.2005
Copy right:	Warrumbungle Shire Council
Image by:	Ray Christison
Image date:	
Image number:	
Image url:	http://www.environment.nsw.gov.au/maritimeheritageapp/resources/Heritage/shi/139/139 1207b2.JPG
Thumbnail url:	http://www.environment.nsw.gov.au/maritimeheritageapp/resources/Heritage/shi/139/t_13 91207b2.JPG
Imagaa	

SHI number 1391207 Study number

Item name: St Andrew's Presbyterian Church Coonabarbran

Location: 12 John Street Coonabarbran 2357

Warrumbungle



Caption:	St Andrew's Presbyterian Church, plaque on fence pier, c.2005
Copy right:	Warrumbungle Shire Council
Image by:	Ray Christison
Image date:	
Image number:	
Image url:	http://www.environment.nsw.gov.au/maritimeheritageapp/resources/Heritage/shi/139/139 1207b3.JPG
Thumbnail url:	http://www.environment.nsw.gov.au/maritimeheritageapp/resources/Heritage/shi/139/t_13 91207b3.JPG

SHI number 1391207 Study number

Item name: St Andrew's Presbyterian Church Coonabarbran

Location: 12 John Street Coonabarbran 2357

Warrumbungle



Caption:	The front of Coonabarabran Presbyterian Church, showing the 1967 extension, c.2006
Copy right:	Warrumbungle Shire Council
Image by:	Jennifer Christison
Image date:	
Image number:	
Image url:	http://www.environment.nsw.gov.au/maritimeheritageapp/resources/Heritage/shi/139/139 1207b4.JPG
Thumbnail url:	http://www.environment.nsw.gov.au/maritimeheritageapp/resources/Heritage/shi/139/t_13 91207b4.JPG
Image:	

SHI number 1391207 Study number

Item name: St Andrew's Presbyterian Church Coonabarbran

Location: 12 John Street Coonabarbran 2357

Warrumbungle



Caption:	St Andrew's Presbyterian Church, view looking north west, c.2006
Copy right:	Warrumbungle Shire Council
Image by:	Jennifer Christison
Image date:	
Image number:	
Image url:	http://www.environment.nsw.gov.au/maritimeheritageapp/resources/Heritage/shi/139/139 1207b5.JPG
Thumbnail url:	http://www.environment.nsw.gov.au/maritimeheritageapp/resources/Heritage/shi/139/t_13 91207b5.JPG

SHI number 1391207 Study number

Item name: St Andrew's Presbyterian Church Coonabarbran

Location: 12 John Street Coonabarbran 2357

Warrumbungle



St Andrew's Presbyterian Church, 1967 extensions foundation stone, c.2006
Warrumbungle Shire Council
Jennifer Christison
http://www.environment.nsw.gov.au/maritimeheritageapp/resources/Heritage/shi/139/139 1207b6.JPG
http://www.environment.nsw.gov.au/maritimeheritageapp/resources/Heritage/shi/139/t_13 91207b6.JPG

SHI number 1391208 Study number

Warrumbungle

Item name: St John's Catholic Chuch

Location: 17-31 Queen Street Baradine 2396

Street 5 e	Planning: Northern Parish: Baradine County: Baradine Group ID:	
-	County: Baradine	
e	County: Baradine	
	Group ID:	
Group: Religion	Category: Church	
Code 2:	Code 3:	
vent		
Local Endorsed significance:		
The Catholic Church of St John the Baptist and its adjoining convent school have associations with the development of the town of Baradine and with a number of former Baradine residents, including Tom Harford, Ernie Ford and Sophia Cooper who guaranteed initial funding and with former teachers and district residents Mary Casey and Esme Rice. The buildings are also representative of the high level of community endeavour that led to their construction.		
	of the town of Baradine and with a nu d Sophia Cooper who guaranteed init and Esme Rice. The buildings are also instruction.	Church of St John the Baptist and its adjoining convent school have associations with the of the town of Baradine and with a number of former Baradine residents, including Tom Harford, d Sophia Cooper who guaranteed initial funding and with former teachers and district residents and Esme Rice. The buildings are also representative of the high level of community endeavour that instruction.

Item name: St John's Catholic Chuch

Location: 17-31 Queen Street Baradine 2396

Warrumbungle

Historical notes The existing St John the Baptist Church, the second church building on this site, was built 1923-24 at a cost of of provenance: £1630. Like most public buildings in Baradine the money required to fund its construction was raised by public subscription, hard work and locally raised loans. The Publican Tom Harford, Postmaster Ernie Ford, A. Ford, and Miss Sophia Cooper were Guarantors for a loan with the bank of NSW which was negotiated to hasten its construction. This loan was re-negotiated as extra funds were required to build the convent and set up the school. In 1927 the general debt on the Baradine complex had grown to £1800. Father Lonerigan was the Parish Priest and the driving force behind the building of the new church. He is remembered as both a popular hardworking priest and a great builder. Several other churches and convents were built in the parish during his incumbency. On June 6th 1926 a community of three sisters was chosen, at the request of Father Lonregan, Parish Priest of Coonabarabran, to open a Catholic school in Baradine. The three sisters were Sr. M. Mechtilde (superior), Sr. M. Koska (principal) and Sr. M. Therese. The convent had been constructed from locally produced timber. Local people, who were anxious to give their children a catholic education, donated generously to its construction. School commenced a month later. Upper primary classes were taught in the original church building, a small building situated where the school bell now hangs. The other classes were taught in the present day church, which had been opened in 1924. Enrolment when the school started was 72 children. The nuns also accommodated girls who lived on properties or in the bush and would otherwise have little opportunity to acquire more than a scrappy education. Mary Casey, was one of the early boarders. As a young woman she was employed to teach in the subsidised school at the Rocky Creek sawmill before she married Tom Underwood. When she married she was replaced by Esme (Ruttley) Rice, who, as a child had lived on the Rocky Creek Mill site and, like Mary, been a boarder at the convent for some years. In those days the curriculum taught by the nuns included typewriting, bookkeeping, and shorthand, as well as painting, stencilling, needlework, and of course the three R's. From 1926 until 1975 individual children were taught to play the piano and violin with excellent results in the various examinations for which they entered. In 1935 classes were extended to include a secondary department. Sr. M. Basil was the first secondary teacher. There were fourteen children enrolled. They were taught in the back of the present Church. Sister M. Loyola was the last secondary teacher on staff. The first purpose built school consisting of three classrooms, an office, library, and large enclosed verandah, was built in 1958, and is still in use today. Themes: National theme Local theme State theme 8. Culture Religion 6. Educating Education Designer: Unknown **Builder** Various Year started: 1923 Year completed: 1926 Circa: No Physical description: St John's Catholic Church consists of a mid Twentieth Century Gothic Style rendered brick church building with external buttressed walls. The adjacent former convent is a half-timbered Arts & Crafts style building built on wooden stumps. **Physical condition** level: Physical condition: The church building is in very good condition, although it has been heavily modified. The former convent is in fair condition. Floors are sinking in places where stumps have deteriorated. Some of this deterioration appears to be related to soil build-up, which is directing storm water under the building.

SHI number 1391208 Study number

Warrumbungle

Item name: St John's Catholic Chuch

Location: 17-31 Queen Street Baradine 2396

	Ì				builgie
Archaeological potential level:					
Archaeological potential Detail: Modification dates:	l :				
management:	The ongoing management of the buildings should focus on maintenance of the existing fabric to ensure that they are weatherproof and free of destructive pests. Replacement of building fabric, if required, should be undertaken with elements of matching materials and profiles.				
Management:	Management category	Management category Management name			
Further comments:					
Criteria a): [Historical significance]	As elements of the developments of the development have a high level of local	oping town of Baradine the Chu historical significance.	rch of St John the Baptist and	adjoining conve	nt school
[Historical	The church and school have associations with many former Baradine district residents, including Tom Harford, Ernie Ford and Sophia Cooper who guaranteed initial funding and with former teachers and district residents Mary Casey and Esme Rice. For this reason it has a high level of local historical association significance.				
[Aesthetic/	St John's Catholic Church is a fine example of a mid Twentieth Century Gothic style building linked historically and functionally with the nearby arts and crafts style convent building. It is considered to have a high level of aesthetic significance at a local level.				
Criteria d): [Social/Cultural significance]	The church has a high level of social significance at a local level. It was developed through community action and represents the aspirations of the Catholic community of Baradine.				
· · · · · · · · · · · · · · · · · · ·	The church and school buildings have the potential to provide information regarding the construction of church buildings in the mid 20th century. They have a moderate level of local technical/research significance				
Criteria f): [Rarity]	The church building is one of many gothic style church buildings constructed in the mid 20th century and the convent is one of many half-timbered buildings constructed in the same period. They are considered to possess little heritage significance in relation to rarity.				
Criteria g): [Representative]	The church and convent are representative of churches built in the mid 20th century and are also representative of the endeavour of the people of Baradine who worked towards their construction. They have a high level of local significance in this regard.				
Intactness/Integrity:		and convent have a high level	of integrity.		
References:	Author Hadfield, J.	Title Baradine's Catho	olic Church		Year 2006
	Hadfield, J.	St. John's Schoo	I		2006
Studies:	Author Ray Christison Peter Duggan	Title Coonabarabran Shire (former Warrumbungle Shire Commu		Number	Year 2006 2018

Warrumbungle

Item name: St John's Catholic Chuch

Location: 17-31 Queen Street Baradine 2396

Parcels:	Parcel code	Lot number 50	Section number	Plan code DP	Plan number 1150478	
Latitude:	-30.95048			Longitude:	149.065703	
Location validity:				Spatial accuracy:		
Map name:				Map scale:		
AMG zone:			Easting:		Northing:	
Listing:	Name		Title Heritage study		Number	ListingDate
Data entry:	Data first entered:	05/11/2007	Data updated:	06/10/2018	Statu	s: Completed

SHI number 1391208 Study number

Item name: St John's Catholic Chuch

Location: 17-31 Queen Street Baradine 2396

Warrumbungle

Image:



1975 Br.	
Caption:	St John's Catholic Chuch, view looking north west
Copy right:	Warrumbungle Shire Council
Image by:	Peter Duggan
Image date:	08/12/2017
Image number:	
Image url:	http://www.environment.nsw.gov.au/maritimeheritageapp/resources/Heritage/shi/WebAP
	P/3451033740f93b74312b81167da6c8b5cd6.JPG
Thumbnail url:	http://www.environment.nsw.gov.au/maritimeheritageapp/resources/Heritage/shi/WebAP P/Thumb_test3451033740f93b74312b81167da6c8b5cd6.JPG

SHI number 1391208 Study number

Page 6 of 9

Item name: St John's Catholic Chuch

Location: 17-31 Queen Street Baradine 2396

Warrumbungle



 Caption:
 St John's Catholic Church, Baradine. The former convent is in the background to the right, c.2005

 Copy right:
 Warrumbungle Shire Council

 Image by:
 Ray Christison

 Image date:
 Image url:

 Image url:
 http://www.environment.nsw.gov.au/maritimeheritageapp/resources/Heritage/shi/139/139

 1208b1.JPG
 http://www.environment.nsw.gov.au/maritimeheritageapp/resources/Heritage/shi/139/t_13

 91208b1.JPG
 http://www.environment.nsw.gov.au/maritimeheritageapp/resources/Heritage/shi/139/t_13

SHI number 1391208 Study number

Item name: St John's Catholic Chuch

Location: 17-31 Queen Street Baradine 2396

Warrumbungle



Caption:	St John's Catholic Chuch former convent, c.2005
Copy right:	Warrumbungle Shire Council
Image by:	Ray Christison
Image date:	
Image number:	
Image url:	http://www.environment.nsw.gov.au/maritimeheritageapp/resources/Heritage/shi/139/139 1208b2.JPG
Thumbnail url:	http://www.environment.nsw.gov.au/maritimeheritageapp/resources/Heritage/shi/139/t_13 91208b2.JPG
Image:	

SHI number 1391208 Study number

Item name: St John's Catholic Chuch

Location: 17-31 Queen Street Baradine 2396

Warrumbungle



Caption:	St John's Catholic Chuch former convent, viewed from the north west, c.2005
Copy right:	Warrumbungle Shire Council
Image by:	Ray Christison
Image date:	
Image number:	
Image url:	http://www.environment.nsw.gov.au/maritimeheritageapp/resources/Heritage/shi/139/139 1208b3.JPG
Thumbnail url:	http://www.environment.nsw.gov.au/maritimeheritageapp/resources/Heritage/shi/139/t_13 91208b3.JPG
T	

SHI number 1391208 Study number

Item name: St John's Catholic Chuch

Location: 17-31 Queen Street Baradine 2396

Warrumbungle



Caption:	St John's Catholic Chuch, viewed from the north west, c.2005
Copy right:	Warrumbungle Shire Council
Image by:	Ray Christison
Image date:	
Image number:	
Image url:	http://www.environment.nsw.gov.au/maritimeheritageapp/resources/Heritage/shi/139/139
	1208b4.JPG
Thumbnail url:	
	91208b4.JPG

SHI number 1390128 Study number Heritage Day 4

Warrumbungle

Item name: St Marys Catholic Church

Location: 23 Cobra Street Mendooran 2842

Address:	23 Cobra Street		Planning: Northern	
Suburb/nearest town:	Mendooran 2842			
Local govt area: State: Other/former names:			Parish: Mendooran County: Napier	
Area/group/complex:			Group ID:	
Aboriginal area:	Wiradjuri			
Curtilage/boundary:				
Item type:	Built	Group: Religion	Category: Church	
Owner:				
Admin codes:		Code 2:	Code 3:	
Current use:	Church			
Former uses:	Church			
Assessed significance:	Local Endorsed significance:			
	A well constructed and simple country gothic styled church constructed of face brick early in the 20th Century. It is a place of great social and spiritual value to the community and is also significant as a local landmark building expressing the confidence the Parish had in the future of Mendooran at that time.			
	Construction of St Marys Catholic Church was begun in 1914. The foundation stone for the Mendooran Roman Catholic Church was laid by Bishop Dunne on 1st July, 1914. Prior to the ceremony Mass was held in the old Mendooran weatherboard hall, where Dr. Dunne confirmed four children. Due to the War the opening and blessing of the church did not occur until Sunday October 14, 1917, and was performed by the Rev. Father Kennedy, Pro-Provincial of the Franciscan Priory at Waverley.			
	buggy from there. A trans	sfer was made to the Coonabarabran ing in Mendooran. The Mendooran-E	Parish, with a priest travelling by horse drawn Parish from 1916, and then in 1922 the Parish of Binnaway Parish was established in 1964, with the	
	The building at the rear of the Church was built in two stages. The first stage was at the time of Father Corcoran and was used as an overnight cabin which cost 450 pounds. The second stage, completed in 1970, was used as a small permanent residence for the priest. Lately it has been used as a meeting room with kitchen.			
	fence was constructed in	ucted of brick and steel was donated the mid 1950s and replaced the origin	by the Brennan family of Mendooran. This new inal fence.	
Themes:	National theme 8. Culture	State theme Religion	Local theme	
Designer:				
Builder:				

SHI number 1390128 Study number Heritage Day 4

Item name: St Marys Catholic Church

Location: 23 Cobra Street Mendooran 2842

Warrumbungle

Physical description: This is a simple face brick country gothic styled church constructed of face brickwork laid in Flemish bond with a high pitched gable roof clad in corrugated iron with exposed rafter ends. The walls are decorated with rendered bands at sill level and with rendered window heads. There are smooth rendered bands and roughcast panels to the top of the gable end. Below this is an painted ventilation opening in the shape of a cross. There is a timber cross finial at front and back of the church. Windows are timber framed casement sashes with a gothic arched fanlight above. The casement sashes have four panes of coloured and figures glass at the top. On the eastern side is the entry to the sacristy with a high pitched gable roof. Nearby is the church bell hung on a steel pipe frame with a metal hood over. The church is set behind a brick pier and metal framed fence with lanterns either side of the entry gate. Attractive wrought iron gates feature a cross at the centre. The foundation stone beside the entry door reads 'AMDC Dedicated to Saint Mary by the Right Reverend Dr. Dunne 15th July 1914.' **Physical condition** level: Physical condition: Good Archaeological potential level: Archaeological potential Detail: Modification dates: Construction of priest's residence to the rear in 1964-70. Recent disabled access ramp added to front entry. Recommended - Continue to maintain building in good order. management: - The curtilage or setting of this building shall be taken as being the title of the Lot of land that it stands on. Management: Management category Management name **Further comments:** Criteria a): [Historical significance] Criteria b): St Marys Catholic Church is associated with many local families from Mendooran and the region who all [Historical contributed to the construction of the building. association significance] Criteria c): St Marys Catholic Church is a modest example of a Federation period Gothic style church building. [Aesthetic/ Technical significance] Criteria d): St Marys Catholic Church has been a place of great social and spiritual value to the local community. [Social/Cultural significance] Criteria e): [Research significance]

Criteria f): [Rarity]

SHI number 1390128 Study number Heritage Day 4

Warrumbungle

Item name: St Marys Catholic Church

Location: 23 Cobra Street Mendooran 2842

Criteria g): St Marys Catholic Church is representative of country churches built in the early Twentieth Century. **[Representative]**

Intactness/Integrity:

References:	AuthorTitleRoy CameronThematic history of Coolah shire AreaRoy CameronAround the Black stump		Year 2004 1992			
Studies:		Hickson & Cameron Coolah Shire Community Based Heritage Study		Number Heritage Day 4	Year 2004 2018	
Parcels:	Parcel code	Lot number 8	Section number 3	Plan code DP	Plan number 758668	
Latitude:				Longitude:		
Location validity:			:	Spatial accuracy:		
Map name:				Map scale:		
AMG zone:			Easting:		Northing:	
Listing:	Name		Title Heritage study		Number	ListingDate 08/09/2005
Data entry:	Data first entered:	26/10/2004	Data updated:	20/10/2018	Status	: Completed

SHI number 1390128 Study number Heritage Day 4

Item name: St Marys Catholic Church

Location: 23 Cobra Street Mendooran 2842

Warrumbungle

Image:



Caption:	Mendooran Catholic church
Copy right:	B.J. Hickson
Image by:	B.J. Hickson
Image date:	05/10/2004
Image number:	
Image url:	http://www.environment.nsw.gov.au/maritimeheritageapp/resources/Heritage/shi/139/139 0128b1.jpg
Thumbnail url:	

SHI number 1390128 Study number Heritage Day 4

Item name: St Marys Catholic Church

Location: 23 Cobra Street Mendooran 2842

Warrumbungle



Caption:	Mendooran Catholic church front entry and gate lamp.
Copy right:	B.J. Hickson
Image by:	B.J. Hickson
Image date:	05/10/2004
Image number:	
Image url:	http://www.environment.nsw.gov.au/maritimeheritageapp/resources/Heritage/shi/139/139
Thumbnail url:	0128b2.jpg http://www.environment.nsw.gov.au/maritimeheritageapp/resources/Heritage/shi/139/t 13
	90128b2.jpg

SHI number 1390128 Study number Heritage Day 4

Item name: St Marys Catholic Church

Location: 23 Cobra Street Mendooran 2842

Warrumbungle



Caption:	St Marys Catholic Church, view looking north east
Copy right:	Warrumbungle Shire Council
Image by:	Peter Duggan
Image date:	20/11/2017
Image number:	
Image url:	http://www.environment.nsw.gov.au/maritimeheritageapp/resources/Heritage/shi/WebAP
	P/3457766fbcff0cd4e809fe3f1db9b557e2f.JPG
Thumbnail url:	http://www.environment.nsw.gov.au/maritimeheritageapp/resources/Heritage/shi/WebAP
	P/Thumb_test3457766fbcff0cd4e809fe3f1db9b557e2f.JPG

SHI number 1390128 Study number Heritage Day 4

Item name: St Marys Catholic Church

Location: 23 Cobra Street Mendooran 2842

Warrumbungle



Caption: St Marys Catholic Church south ele	
Copy right:	Warrumbungle Shire Council
Image by:	Peter Duggan
Image date:	20/12/2017
Image number:	
Image url:	http://www.environment.nsw.gov.au/maritim

http://www.environment.nsw.gov.au/maritimeheritageapp/resources/Heritage/shi/WebAP P/34565f714afd2f348068b53ae7f51bed09c.JPG

Thumbnail url: http://www.environment.nsw.gov.au/maritimeheritageapp/resources/Heritage/shi/WebAP P/Thumb_test34565f714afd2f348068b53ae7f51bed09c.JPG

SHI number 1391209 Study number

Warrumbungle

Item name: St. Michael's Catholic Church (former)

Location: 2443 Purlewaugh Road Purlewaugh 2357

Address:	2443 Purlewaugh Road		Planning: N	Jorthern
Suburb/nearest town:	Purlewaugh 2357			
Local govt area: State: Other/former names:	U		Parish: P County: N	Purlewaugh Napier
Area/group/complex:			Group I	D:
Aboriginal area:	Gamilaroi			
Curtilage/boundary:				
Item type:	Built G	roup: Religion	Category: Church	
Owner:				
Admin codes:	Co	ode 2:	Code 3:	
Current use:	Private Residence			
Former uses:	Church			
Assessed significance:	Local Endorsed significance:			
	St Michael's Catholic Church is a handsome and relatively intact carpenter gothic style church building which is a manifestation of the closer settlement of the Purlewaugh district in the early 20th century. It is also one of a few places known to have been used by Italian prisoners of war whilst located in the district. The church has also been associated with social and religious activity in Purlewaugh over an extended period of time.			

It is considered to have a high level of local historical and aesthetic significance, and a high local level of representativeness. It has a moderate local level of social significance and a high level of integrity.

SHI number 1391209 Study number

Item name: St. Michael's Catholic Church (former)

Location: 2443 Purlewaugh Road Purlewaugh 2357

Warrumbungle

Historical notes St Michael's Catholic Church was thought to have been constructed in 1919-1920 (Conomy) as the area around of provenance: Purlewaugh underwent closer settlement. Although a newspaper article of the time indicated that St Michael's was blessed and dedicated on 3rd June, 1922 by his Lordship Dr. O'Farrell, Bishop of Bathurst. (Mudgee Guardian 15 May, 1922) The first Uliman subdivision took place in 1902 and additional blocks were separated and sold in 1914-1915. As families moved into the district community facilities, including a store began to be developed in Purlewaugh. (Carney) In his memoir of Darouble and Napier Albert Young noted that his family had moved from Victoria to the Curlewis area via the Riverina. After the Victorian gold rushes many people, taking advantage of the New South Wales Free Selection system were forced onto marginal lands within the colony. Young noted that the families who had moved to Curlewis later moved westwards to farm in the Ulamambri-Purlewaugh district. Albert Sullivan, Purlewaugh district settler and later President of Coonabarabran Shire, and his family regularly attended St Michael's Church. Conomy noted that the Sullivan family did "their part in ensuring that the church was kept filled so much so that extensions were soon required" (Conomy). Following the spectacular military successes of British Empire forces in North Africa in 1940 British authorities were saddled with responsibility for 130,000 Italian prisoners of war. The majority of these prisoners were transported to camps in Australia, India, South Africa and Ceylon. Initially Italian prisoners sent to Australia were housed in large prisoner of war camps. Soldiers below the rank of officer were given farming and construction tasks in various areas. The Australian government considered the possibility of using prisoners of war to assist in overcoming a critical labour shortage and in April 1943 gave approval for small groups of Italian prisoners of war to be employed on individual farms. The prisoners were to be paid by the employing farmers and provided with accommodation and food. (Fitzgerald p.33) Initial Prisoner of War Control Centres were established at Parkes, Coonabarabran and Orange in June 1943 with the first of these being established at Coonabarabran. The Coonabarabran Control Centre operated until January 1946 (Fitzgerald p.173). Prisoners allocated to Coonabarabran worked on farms throughout the district, including the vicinities of Baradine, Purlewaugh and the Timor Valley. In his study of the Italian farming soldiers Fitzgerald recounted the experiences of two men who were allocated to a farm near Purlewaugh. They worked on the farm during the week and travelled into Coonabarabran on Saturday afternoons for shopping, at which time they reported to the Control Centre. Each Sunday they attended mass at St Michael's Catholic Church in the village of Purlewaugh. Themes: National theme State theme Local theme 8. Culture Religion Ethnic influences 2. Peopling Designer: Unknown Builder: Unknown Year started: 1919 Circa: Yes Year completed: 1922 Physical description: St Michael's is a very simple Carpenter style church with a vestry on its eastern side and entry porch at its southern end. Its external walls are clad in clapboard siding and the gable roof topped with corrugated galvanised iron. Its very simple angular fenestration and the architraves around the vestry door shows Arts & Crafts style influences suggest that it was built just after World War I or the early 1920s. **Physical condition** level: Physical condition: The property and its structures are generally in good condition. Archaeological potential level: Archaeological potential Detail:

Date: 28/10/2018

Full report

This report was produced using the State Heritage Inventory application provided by the Heritage Division, Office of Environment and Heritage

SHI number 1391209 Study number

Warrumbungle

Item name: St. Michael's Catholic Church (former)

Location: 2443 Purlewaugh Road Purlewaugh 2357

Modification dates: Recommended The ongoing management of the building should focus on maintenance of the existing fabric to ensure that the management: hall is weatherproof and free of destructive pests. Replacement of building fabric, if required, should be undertaken with elements of matching materials and profiles. Management: Management category Management name **Further comments:** Criteria a): St Michael's Catholic Church is a manifestation of the closer settlement of the Purlewaugh district in the early 20th century. It is also one of a few places known to have been used by Italian prisoners of war whilst located in [Historical **significance**] the district. It has a high level of local historical significance. Criteria b): The church has some historical association with Italian Prisoners of War who were allocated to work as farm [Historical workers in the area during World War II and who attended the church every Sunday. association significance] Criteria c): The church is located at the eastern end of the Village of Purlewaugh. It is a handsome and quite intact early [Aesthetic/ 20th century carpenter gothic style building. It is considered to have a high level of local aesthetic significance. Technical significance] Criteria d): The church has been associated with social and religious activity in Purlewaugh over an extended period of time and has a moderate local level of social significance. [Social/Cultural significance] Criteria e): As a relatively intact carpenter gothic style building St Michael's Catholic Church has a moderate level of [Research technical/research significance. significance] Criteria f): The church is one of many surviving places of worship and has a moderate level of rarity. [Rarity] Criteria g): The church is representative of bush churches constructed in small rural settlements in the early part of the [Representative] Twentieth Century. Intactness/Integrity: The church has a high level of integrity. **References:** Author Title Year The Italian Farming Soldiers: Prisoners of War in Australia 194 1981 Fitzgerald, A Carney, C. Memoirs of C.N. Carney, 1970 Golden Jubilee Album 1970 Conomy, G. The Story of NX38835 Corporal Ronald Eugene Sullivan Allan Roger Young From the top of the hill – The story of 'Darouble' & 'Napier', (1992 Studies: Author Title Number Year

 Ray Christison
 Coonabarabran Shire (former) Heritage Study
 2006

 Peter Duggan
 Warrumbungle Shire Community Based Heritage Study
 2018

 Parcels:
 Parcel code
 Lot number
 Section number
 Plan code
 Plan number

Warrumbungle

Item name: St. Michael's Catholic Church (former)

Location: 2443 Purlewaugh Road Purlewaugh 2357

Latitude:	-31.342595	Lon	gitude:	149.509443	
Location validity:		Spatial acc	curacy:		
Map name:	Tambar Springs	Maj	p scale:	1:50,000	
AMG zone:	8835-II&III	Easting: 386		Northing: 2	95
Listing:	Name	Title Heritage study		Number	ListingDate
Data entry:	Data first entered: 05/11/2007	Data updated: 28/10/2018	8	Si	tatus: Completed

SHI number 1391209 Study number

Item name: St. Michael's Catholic Church (former)

Location: 2443 Purlewaugh Road Purlewaugh 2357

Warrumbungle

Image:



νP
νP

SHI number 1391209 Study number

Page 6 of 8

Item name: St. Michael's Catholic Church (former)

Location: 2443 Purlewaugh Road Purlewaugh 2357

Warrumbungle



Caption:	St. Michael's Catholic Church (former)
Copy right:	Warrumbungle Shire Council
Image by:	Peter Duggan
Image date:	08/02/2018
Image number:	
Image url:	http://www.environment.nsw.gov.au/maritimeheritageapp/resources/Heritage/shi/WebAP
	P/345e339e78509a7439bb110b6bace63e831.JPG
Thumbnail url:	http://www.environment.nsw.gov.au/maritimeheritageapp/resources/Heritage/shi/WebAP
	P/Thumb_test345e339e78509a7439bb110b6bace63e831.JPG

SHI number 1391209 Study number

Item name: St. Michael's Catholic Church (former)

Location: 2443 Purlewaugh Road Purlewaugh 2357

Warrumbungle



Caption:	St Michael's Catholic Church Purlewaugh, c.2005
Copy right:	Warrumbungle Shire Council
Image by:	Ray Christison
Image date:	
Image number:	
Image url:	http://www.environment.nsw.gov.au/maritimeheritageapp/resources/Heritage/shi/139/139 1209b1.JPG
Thumbnail url:	http://www.environment.nsw.gov.au/maritimeheritageapp/resources/Heritage/shi/139/t_13 91209b1.JPG
maga	

SHI number 1391209 Study number

Item name: St. Michael's Catholic Church (former)

Location: 2443 Purlewaugh Road Purlewaugh 2357

Warrumbungle



Caption:	St Michael's Catholic Church Purlewaugh, c.2005
Copy right:	Warrumbungle Shire Council
Image by:	Ray Christison
Image date:	
Image number:	
Image url:	http://www.environment.nsw.gov.au/maritimeheritageapp/resources/Heritage/shi/139/139 1209b2.JPG
Thumbnail url:	http://www.environment.nsw.gov.au/maritimeheritageapp/resources/Heritage/shi/139/t_13 91209b2.JPG

SHI number 1390125 Study number Field Day 12

Warrumbungle

Item name: Talbragar River Railway Bridge

Location: Craboon- Coolah Rail line Craboon 2844

Address:	Craboon- Coolah Rail line	Р	lanning: Northern
Suburb/nearest town:	Craboon 2844		
Local govt area:	Warrumbungle		Parish: Wargundy
State: Other/former names:	NSW		County: Bligh
Area/group/complex:			Group ID:
Aboriginal area:	Gamilaroi		
Curtilage/boundary:	Gammaron		
Item type:	Built Croup	Transport - Rail Category	y: Railway Bridge/ Viaduct
Owner:	Built Group.	Transport - Kan Category	. Kanway Dhuge/ Vladuet
Admin codes:	Code 2:	Code	3.
	Disused Rail Bridge	Court	·•
	Railway Bridge		
Assessed significance:		Endorsed significance	
Statement of	The Talbragar River Railway Bridge is a significant component of the former Craboon-Coolah railway line which was open from 1920 until 1985.		
of provenance:	The bridge is a pair of aesthetically and historically interesting trestle style timber railway bridges constructed primitively of very large timber sections. On 30 Mar 1920 the Coolah Branch railway line opened from Craboon to Coolah. On Oct 1985 the Craboon - Coolah Branch line closed. The line then became disused and the land around it used for agricultural purposes. Some of the line was removed where necessary for farm purposes.		
Themes:	National theme 3. Economy	State theme Transport	Local theme
Designer:	5. LONOINY	Tansport	
Builder:			
Year started:	Year completed:	1920	Circa: No
	- cur comprotour		

SHI number 1390125 Study number Field Day 12

Item name:	Talbragar River Railway Bridge	
Location:	Craboon- Coolah Rail line Craboon 2844	Warrumbungle
Physical description	This is a very long bridge construction on the Rail line between Craboon and Coolah, consi with a levee bank arrangement between. The first section is over the flood way, and the sec Talbragar River. Some of the rail line approaching the bridges has been removed, but gener was necessary for the movement of stock and road vehicles.	ond over the
	It is possibly the longest construction of its type in the former Coolah shire.	
	The construction of each section of bridge varies in detail but generally consists of large tin 3.6 metre centres. Each 'trestle' has three very large round timber posts with cross bars of e sections, bolted to the uprights. Above these are short cross bars of timber used similar to b and stiffen the line where it crosses the trestle, and reduce the load span. Above this are the that support the steel rails. The steel rails are branded 'West Cumberland Steel 1881, NSW over the river section may be the older section of the two and has small changes in construct side beams or plates are much deeper, and have rectangular cut-outs to allow the cross beam into it.	normous timber sawn rackets to strengthen bearers and joists '. The trestle bridge tion most notable the
	Each of the two bridge sections has a timber framed balcony that forms a safety platform in by anyone should they be on the bridge when a train came. One still has its side rails.	the centre for escape
Physical condition level:		nes cut and down.
Physical condition Archaeologica potential level		
Archaeological potential Detail: Modification dates:		
	 Where a place is described as a ruin there are no management strategies beyond minimal in The curtilage or setting of this site that this refers to, for purposes of listing where applicab being the place as described and an area of 20metres around it. 	
Management:	Management category Management name	
Further comments:	The opening of the line is dated 1920, but some of the steel is labelled 1881, and the style an primitive.	d type of trestles is
Criteria a): [Historical significance]	The Talbragar River Railway Bridge is historically important as part of the former Craboon- which was open from 1920 until 1985.	-Coolah branch line
Criteria b): [Historical association significance]		
Criteria c): [Aesthetic/ Technical significance]	The bridge has aesthetic significance as a large timber trestle style bridge constructed primit timber sections. It is a good example of the use of timber in bridge construction.	ively of large
Criteria d): [Social/Cultural significance]		

SHI number 1390125 Study number Field Day 12

Item name:	Talbragar River	r Railway Bridg	ge			
Location:	Craboon- Coolah	Rail line Craboo	on 2844		Warru	mbungle
Criteria e): [Research significance]			nce of the use of timber i	n railway bridges to sp	an rivers in NSW i	n the early
Criteria f): [Rarity]						
Criteria g): [Representative]						
Intactness/Integrity:	The bridge section	s are intact. Some	e sections of the line have	e been previously remo	wed.	
References:	Author		Title Time line of events			Year
Studies:	Author Hickson & Camer Peter Duggan		Shire Community Based bungle Shire Community		Number Field Day 12	Year 2004 2018
Parcels:	Parcel code	Lot number 3 and 4	Section number	Plan code	Plan number 1722012	
Latitude:	-32.015322			Longitude: 1	49.492676	
Location validity:				Spatial accuracy:		
Map name:				Map scale:		
AMG zone:			Easting:		Northing:	
Listing:	Name		Title Heritage study		Number	ListingDate 08/09/2005
Data entry:	Data first entered:	26/10/2004	Data updated:	28/10/2018	Statu	s: Completed

SHI number 1390125 Study number Field Day 12

Item name: Talbragar River Railway Bridge

Location: Craboon- Coolah Rail line Craboon 2844

Warrumbungle

Image:



Caption:	Talbragar River Railway Bridge - Section of rail bridge over the Talbragar river.
Copy right:	B.J. Hickson
Image by:	B.J. Hickson
Image date:	22/12/2004
Image number:	
Image url:	http://www.environment.nsw.gov.au/maritimeheritageapp/resources/Heritage/shi/139/139
	0125b1.jpg
Thumbnail url:	http://www.environment.nsw.gov.au/maritimeheritageapp/resources/Heritage/shi/139/t_13
	90125b1.jpg



SHI number 1390125 Study number Field Day 12

Page 5 of 10

Item name: Talbragar River Railway Bridge

Location: Craboon- Coolah Rail line Craboon 2844

Warrumbungle

Caption:	Talbragar River Railway Bridge
Copy right:	B.J. Hickson
Image by:	B.J. Hickson
Image date:	22/12/2004
Image number:	
Image url:	http://www.environment.nsw.gov.au/maritimeheritageapp/resources/Heritage/shi/139/139
Thumbucil unle	0125b2.jpg
i numonali uri:	http://www.environment.nsw.gov.au/maritimeheritageapp/resources/Heritage/shi/139/t_13 90125b2.jpg

Image:



Caption: Talbragar River Railway Bridge - detail of rail bridge.

Copy right:	B.J. Hickson
Image by:	B.J. Hickson
Image date:	22/12/2004
Image number:	
Image url:	http://www.environment.nsw.gov.au/maritimeheritageapp/resources/Heritage/shi/139/139 0125b3.jpg
Thumbnail url:	http://www.environment.nsw.gov.au/maritimeheritageapp/resources/Heritage/shi/139/t_13 90125b3.jpg

SHI number 1390125 Study number Field Day 12

Page 6 of 10

Item name: Talbragar River Railway Bridge

Location: Craboon- Coolah Rail line Craboon 2844

Warrumbungle



Caption:	Talbragar River Railway Bridge
Copy right:	B.J. Hickson
Image by:	B.J. Hickson
Image date:	22/12/2004
Image number:	
Image url:	http://www.environment.nsw.gov.au/maritimeheritageapp/resources/Heritage/shi/139/139 0125b4.jpg
Thumbnail url:	http://www.environment.nsw.gov.au/maritimeheritageapp/resources/Heritage/shi/139/t_13 90125b4.jpg

SHI number 1390125 Study number Field Day 12

Item name: Talbragar River Railway Bridge

Location: Craboon- Coolah Rail line Craboon 2844

Warrumbungle



Talbragar River Railway Bridge - disused rail line
B.J. Hickson
B.J. Hickson
22/12/2004
http://www.environment.nsw.gov.au/maritimeheritageapp/resources/Heritage/shi/139/139
0125b5.jpg
http://www.environment.nsw.gov.au/maritimeheritageapp/resources/Heritage/shi/139/t_13
90125b5.jpg

SHI number 1390125 Study number Field Day 12

Item name: Talbragar River Railway Bridge

Location: Craboon- Coolah Rail line Craboon 2844

Warrumbungle



Caption:	Talbragar River Railway Bridge, western section
Copy right:	Warrumbungle Shire Council
Image by:	Peter Duggan
Image date:	15/01/2018
Image number:	
Image url:	http://www.environment.nsw.gov.au/maritimeheritageapp/resources/Heritage/shi/WebAP
Thumbnail url:	P/3458893cd75d27148ad855b438da921ff9c.JPG http://www.environment.nsw.gov.au/maritimeheritageapp/resources/Heritage/shi/WebAP P/Thumb_test3458893cd75d27148ad855b438da921ff9c.JPG

SHI number 1390125 Study number Field Day 12

Item name: Talbragar River Railway Bridge

Location: Craboon- Coolah Rail line Craboon 2844

Warrumbungle



Caption:	Talbragar River Railway Bridge, section over the flood way
Copy right:	Warrumbungle Shire Council
Image by:	Peter Duggan
Image date:	15/01/2018
Image number:	
Image url:	http://www.environment.nsw.gov.au/maritimeheritageapp/resources/Heritage/shi/WebAP
	P/34593b507fab46f4bf0911f334532f12fc2.JPG
Thumbnail url:	http://www.environment.nsw.gov.au/maritimeheritageapp/resources/Heritage/shi/WebAP
	P/Thumb_test34593b507fab46f4bf0911f334532f12fc2.JPG
	P/ITIUIIIb_(ESI3459505071ab401401091115545521121C2.JPG

SHI number 1390125 Study number Field Day 12

Item name: Talbragar River Railway Bridge

Location: Craboon- Coolah Rail line Craboon 2844

Warrumbungle



Caption:	Talbragar River Railway Bridge, detail
Copy right:	Warrumbungle Shire Council
Image by:	Peter Duggan
Image date:	15/01/2018
Image number:	
Image url:	http://www.environment.nsw.gov.au/maritimeheritageapp/resources/Heritage/shi/WebAP
Thumbnail url:	P/345adb137ece42d4da0b79e68dbfa41f5f1.JPG http://www.environment.nsw.gov.au/maritimeheritageapp/resources/Heritage/shi/WebAP P/Thumb_test345adb137ece42d4da0b79e68dbfa41f5f1.JPG

SHI number 5066621 Study number

Warrumbungle

Item name: Tattersalls Hotel

Location: 19-21 Wellington Street Baradine 2396

Address:	19-21 Wellington Street		Planning: Northern	
Suburb/nearest town:	Baradine 2396			
Local govt area: State:			Parish: Baradine County: Baradine	
Other/former names:	Harford's Tattersalls Hotel, Mac	Donald's Tattersalls Hotel	·	
Area/group/complex:			Group ID:	
Aboriginal area:	Gamilaroi			
Curtilage/boundary:				
Item type:	Built	Group: Commercial	Category: Hotel	
Owner:				
Admin codes:		Code 2:	Code 3:	
Current use:	Hotel			
Former uses:	Hotel			
Assessed significance:	Local		Endorsed significance:	
significance: Historical notes of provenance:	of the historical and social life o In 1905 Mr. John Leitheid becar Thomas Harford. In April 1920 soon. In 1923 Mr. A. MacDonald, late following the official opening of Mr. McDonald's hotel and a ball room, a hairdressers shop and ac A disastrous fire destroyed a nea hairdressing shop in 1934. The h 1934). H. C. Waters held the licence to Hickey family.	f the town since 1921. ne the proprietor of the Tatt it was planned Mr. Hardford of the Commercial Hotel, C f the railway to Baradine on which took place in the put dditional offices. arby general store and severe notels garage was burnt to th	eet. The Tattersalls Hotel has been an important part ersalls Hotel. In 1910 it was then taken over by Mr. d was to have his new hotel in course of construction Coolah took over the Tattersalls Hotel. Later in 1923, 22nd October, 1923, a public banquet was held at olic hall. In 1926 Mr. McDonald added a billiards ely damaged the adjoining billiards saloon and he ground (Sydney Morning Herald, 7 November, but hte late 1950s and 1960s it was owned by the	
Themes:	8. Culture	State theme Leisure	Local theme	
D ·	4. Settlement	Accommodation		
Designer:				
Builder:	1020	1.4.1.1001		
Year started:		pleted: 1921	Circa: No	
	walls have been rendered and pair rendered coping. On the parapet plaque centrally located with the	inted. Above the verandah the there are rendered squares w words 'TH 1926' in relief. W asement sashes to the first fl	vith a two storey timber verandah. The ground floor he walls rise to form a parapet with a shaped with the words 'Tattersalls Hotel' and a rendered Vindows are generally timber framed double hung oor. Door openings consist of timber framed half or.	
Physical condition level:	Good			

SHI number 5066621 Study number

Warrumbungle

Item name: Tattersalls Hotel

Location: 19-21 Wellington Street Baradine 2396

Physical condition Archaeologic potential leve	al			
Archaeologica				
potential Detai		roor in 1026. Timber framed windows added to first floor sou	th algorithm a 10)50/60g
		rear in 1926. Timber framed windows added to first floor sou	in elevation c.15	/30/60s.
		uilding in good order. research this place's history. g of this building shall be taken as being the title of the Lot of	f land that it stand	ls on.
Management:	Management category	Management name		
Further comments:				
Criteria a): [Historical significance]	of development in the to	as been trading on this site since 1921. The hotel stands as a rown during the Interwar period in anticipation of the railway dustry in the district.		
Criteria b): [Historical association significance]				
Criteria c): [Aesthetic/ Technical significance]	a prominent two storey the	a good example of an Interwar period country hotel construc timber verandah and shaped parapet.	ted of face brick	work with
Criteria d): [Social/Cultural significance]		as long associations with the community of Baradine.		
Criteria e): [Research significance]				
Criteria f): [Rarity]				
Criteria g): [Representative]	The Tattersalls Hotel is r	representative of Interwar period country hotels.		
Intactness/Integrity:				
References:	Author Cutts, Liz and Kildey, Ro	TitleoslynBaradine: A Town Full of History		Year 2015
		Title	Number	

SHI number 5066621 Study number

Warrumbungle

Item name: Tattersalls Hotel

Location: 19-21 Wellington Street Baradine 2396

Parcels:	Parcel code	Lot number A	Section number	Plan code DP	Plan number 370745	
Latitude:	-30.949522			Longitude:	149.067873	
Location validity:				Spatial accuracy:		
Map name:				Map scale:		
AMG zone:			Easting:		Northing:	
Listing:	Name		Title Heritage study		Number	ListingDate
Data entry:	Data first entered:	05/10/2018	Data updated:	28/11/2018	Statu	s: Completed

SHI number 5066621 Study number

Item name: Tattersalls Hotel

Location: 19-21 Wellington Street Baradine 2396

Warrumbungle

Image:



Caption:	Tattersalls Hotel, view looking north west
Copy right:	Warrumbungle Shire Council
Image by:	Peter Duggan
Image date:	08/12/2017
Image number:	
Image url:	http://www.environment.nsw.gov.au/maritimeheritageapp/resources/Heritage/shi/WebAP
	P/345a8f614caaa39432096645ab9006e8571.JPG
Thumbnail url:	http://www.environment.nsw.gov.au/maritimeheritageapp/resources/Heritage/shi/WebAP
	P/Thumb_test345a8f614caaa39432096645ab9006e8571.JPG

SHI number 5066621 Study number

Item name: Tattersalls Hotel

Location: 19-21 Wellington Street Baradine 2396

Warrumbungle



Caption:	Tattersalls Hotel, view looking north
Copy right:	Warrumbungle Shire Council
Image by:	Peter Duggan
Image date:	08/12/2017
Image number:	
Image url:	http://www.environment.nsw.gov.au/maritimeheritageapp/resources/Heritage/shi/WebAP P/345323b0b0a01d24034868b34bf367a35bd.JPG

Thumbnail url: http://www.environment.nsw.gov.au/maritimeheritageapp/resources/Heritage/shi/WebAP P/Thumb_test345323b0b0a01d24034868b34bf367a35bd.JPG

SHI number 1390159 Study number Heritage Day 7

Item name: Traill's Hut

Location: (Warrumbungle			
Address:	Coolah Tops National Park Hildegard	Road	Planning:	Northern
Suburb/nearest town:	Coolah 2843			
Local govt area:	-			Warung
State: Other/former names:	NSW		County:	Bligh
Area/group/complex:			Group	ID:
Aboriginal area:	Gamilaroi			
Curtilage/boundary:				
Item type:	Built Grou	p: Forestry and Timber Industry	Category: Forest	try camp/settlement/housing
Owner:				
Admin codes:	Code	2:	Code 3:	
Current use:	Accommodation - overnight for Parks	Rangers		
Former uses:	Originally a Shepherds Hut.			
Assessed significance:	Local Endorsed significance:			
	Traill's Hut in the Coolah Tops National Park is of high local significance as an illustration of the tough and remote life of early settlers. It represents an era of self sufficiency and resourcefulness.			
	It is a rare vernacular slab hut was constructed with minimal tools and material resources, home spun techniques and self labour and typifies semi-permanent accommodation in an isolated location in a clearing beside the Norfolk Island Creek which is part of the story of historic shepherding and stock trails in the Coolah Tops.			

Together with other huts on the mountain, it represent a collection of buildings that display considerable architectural variety in materials used and construction techniques.

SHI number 1390159 Study number Heritage Day 7

Item name: Traill's Hut

Location: Coolah Tops National Park Hildegard Road Coolah 2843

Warrumbungle

Historical notes In the early 1900s James Hamilton Traill, and later his two sons, Cecil Clyde and James Arthur, owned the **of provenance:** property of 'Tuwinga'.

James Traill leased part of the forest on Coolah Tops for grazing purposes. He also owned a block of 40 acres (Portion 101 and formerly Potion 8) which was freehold and upon which he built a hut and later some stock yards. He also leased some other ground on the Cassilis side of the range. The headquarters of the Traill property was then at Cox's Creek where 'Telargra' is today.

Originally James or his workman would camp on the flat when they went there to check on the flocks, but he decided to construct a hut for better accommodation.

James kept a diary and on the 21st January, 1935 he noted that Arthur Chapman, a teamster working for him, was 'drawing timber for the hut'.

James Hamilton Traill was a renowned and successful breeder of sheep. He and William Windeyer established the Tuwinga Stud in 1925 which was based on selected ewes from the Collaroy Company, and others from 'Willy Wally' Cassilis which were also originally Collaroy stock. The breeding of pure 'Collaroy' stock, which were a pure merino breed, always remained an important part of the Tuwinga Stud.

The main purpose of the hut was as an out-station of the main Tuwinga station. However for a time during WWII, James grew potatoes on the clearing nearby, and presumably for this reason, when the hut came into Joe Barillari's possession it was known for a time as 'Spud' hut.

The hut was constructed of the locally grown forest timbers, with an iron roof and iron chimney lining. The iron, like that of Bracken's hut, was in 6ft lengths, to enable it to be brought up to the clearing on pack horse. The hut was built as a single room space, and inside there were sapling bunks and the fireplace at one end.

During the Traill's ownership of the Hut the central timber partition was added. The Traill's built a sheep yard complex and a sheep plunge dip.

James Hamilton Traill had given service In WW1 originally in the 1st Light Horse Regiment, in Gallipoli, and later in Egypt. He served then in the 4th Australian Camel Regiment and in 1917 was promoted as Lieutenant. He was awarded the Distinguished Flying Cross in 1918 for gallantry in flying operations.

James Traill passed away on the 15th August 1967 and the property passed to his two sons Cecil and James Arthur Traill. In 1972 they sold the parcel of land with the hut and yards to Richard (Tic) Leslie Carroll.

Tic became interested in the property through Peter Smith. Peter was a fine bushman and a man who was very familiar with the 'Tops'. He was enthusiastic about the 40 acre lot and told Tic about it. On approach to the Traills, Tic found that while they were willing to sell the land, they also wanted to sell a much larger area of land with it. Portions 41 and 42 Parish of Warung known as the 'Exley's block'. This contained an area of 1280 acres freehold and conditional lease.

Tic proceeded with the purchase of both parcels of land and during his ownership of the 40 acres did much to improve the property. He cleared the regrowth on the north side of the Norfolk Island Creek, put in a dam and pasture improved the land. He ran cross bred ewes and lambs on the block. He also did some work on the hut, building a verandah on the north side which subsequently either fell down or was removed, and he added the roof guttering and water tank on stand on the north east corner. Initially Tic and his family used the land as a summer retreat, a place they could go to escape the summer heat of their home in Eulaba. The Tops were very cool and moist by comparison. They would sometimes just go up for the day to bush walk and visit the falls.

The sheep yards that had been built in the Traill's time were reduced in scale by Tic who also removed the steel sheep plunge dip. A depression where it was remains today.

Because the Block was remote to his other holdings Tic gradually found that the property was extraneous to his needs and so took the decision to sell the land.

SHI number 1390159 Study number Heritage Day 7

Item name: Traill's Hut

Location: Coolah Tops National Park Hildegard Road Coolah 2843

Warrumbungle

Joseph Stephen and Glenda Margaret Barillari bought the land from Tic in 1978, and in 1983 it passed to Joe Barillari as sole owner. Joe bought the place with an idea to one day live there, but at the same time he recognised its great natural significance. He believed that one day it should belong to the National Park. Joe did not make many changes to the hut except that he altered the west window shutter to a glass casement window. When he bought the hut it was called the 'Spud Hut', having once been associated with the growing and storage of potatoes as noted above.

Joe came to live at Coolah as a telecom technician and spent weekends and breaks at the Hut. Joe decided to sell the acres and hut to NPWS in 2002. At this stage the block was the last freehold portion of land in the Coolah Tops. NPWS gave Joe the right of access to the land for a short period of time each year.

Themes:	National theme 3. Economy	State theme Pastoralism	Local theme	
	5. Working	Labour		
	4. Settlement	Accommodation		
	9. Phases of Life	Persons		
Designer:				
Builder:				
Year started:	1935Year completed:		Circa: Yes	
	 A small two roomed timber framed slab hut with a simple gable ended roof which is clad in corrugated iron. The roof is pitched at approx. 40 degrees with a frame of light stringy-bark poles, cross braced with a sawn section of hardwood. The bracing extends over approx 2/3 of each side of the roof. The building is a classic timber post and beam framed structure with main corner and central posts on a 12ft x 12ft x 2 bay grid. The long (24ft) side faces to the north. 			

Most of the timber framing is the local stringy bark. Corner posts and central posts are approx. 8inch (200mm) timbers in the round, set into the ground as a cantilever. A top and bottom plate spans between the posts, and are usually half housed into the posts. The building has an internal division, also in vertical slabs and planks, approx one third of the way along its length creating what, was at one time a bedroom space. Above the bedroom is a ceiling of slabs, that forms a loft. There is a timber batten clad hinged shutter in the centre of the South side, and a timber framed hinged casement window on the west side which may be a replacement of an earlier timber shutter. The single door opening of the hut faces north and towards the Norfolk Island Creek. On the East end a corrugated iron clad chimney almost covers the full width of the house. It is internally framed in light stringy-bark poles. The floor is generally lined in old timber planks, with some later sawn planks used in repair work. The planks are simply supported on their ends over a central support beam.

Internally the building has some remnants of furniture from the last occupant including a double bed (mattress on two timber bases), a wardrobe, a cupboard, tins, jars, drums, and an unconnected toilet pan. In the ceiling space, resting on the collar ties there are some loose timber frames that appear to be stored there, and a window which is unrelated to this building.

Physical condition level:

Physical condition: Very Good Archaeological potential level:

Archaeological potential Detail:

Modification dates: Extensive Repairs carried out by NPWS in 2003

SHI number 1390159 Study number Heritage Day 7

Item name:	Traill's Hut			
Location:	Coolah Tops National Pa	ark Hildegard Road Coolah 2843	W	arrumbungle
	- Continue to maintain b	l research this place's history. puilding in good order. h to an interpretation scheme.		
Management:	Management category		ient name	
Further comments:				
Criteria a): [Historical significance]	Traill's Hut is historical property in the Coolah		ble record of the past land-use practice	of a large
Criteria b): [Historical association significance]				
Criteria c): [Aesthetic/ Technical significance]		nacular slab hut constructed with mi our and typifies semi-permanent acco	nimal tools and material resources, ho ommodation in an isolated location.	me spun
Criteria d): [Social/Cultural significance]				
Criteria e): [Research significance]				
Criteria f): [Rarity]				
Criteria g): [Representative]				
ntactness/Integrity:				
References:	Author B.J. Hickson	Title Coolah Tops Nation	al Park CMP	Year 2003
Studies:	Author Hickson & Cameron Peter Duggan	Title Coolah Shire Community Based Warrumbungle Shire Community		Year Day 7 2004 2018
Parcels:	Parcel code Lot r 8	number Section number	Plan codePlan numbroDP750775	oer
Latitude:	-31.750801		Longitude: 150.028215	
Location validity:			Spatial accuracy:	
Map name:			Map scale:	

Full report

This report was produced using the State Heritage Inventory application provided by the Heritage Division, Office of Environment and Heritage

Item name: Traill's Hut

Location:	Coolah Tops National Park	Hildegard Road Coolah 2843
-----------	---------------------------	----------------------------

Warrumbungle

AMG zone:		Easting:	Northing:	
Listing:	Name	Title Heritage study	Number	ListingDate 08/09/2005
Data entry:	Data first entered: 16/11/2	04 Data updated:	13/10/2018	Status: Completed

SHI number 1390159 Study number Heritage Day 7

Item name: Traill's Hut

Location: Coolah Tops National Park Hildegard Road Coolah 2843

Warrumbungle

Image:



Caption:	Traill's Hut -
Copy right:	B.J. Hickson
Image by:	B.J. Hickson
Image date:	01/04/2003
Image number:	
Image url:	http://www.environment.nsw.gov.au/maritimeheritageapp/resources/Heritage/shi/139/139 0159b1.jpg
Thumbnail url:	http://www.environment.nsw.gov.au/maritimeheritageapp/resources/Heritage/shi/139/t_13 90159b1.jpg

Image:



Caption:Traill's Hut - just after completion circa 1935.Copy right:Cec TraillImage by:Cecil TraillImage date:01/01/1936Image number:

SHI number 1390159 Study number Heritage Day 7

Item name: Traill's Hut

Location: Coolah Tops National Park Hildegard Road Coolah 2843

Warrumbungle

Image url:	http://www.environment.nsw.gov.au/maritimeheritageapp/resources/Heritage/shi/139/139
Thumbnail url:	0159b2.jpg http://www.environment.nsw.gov.au/maritimeheritageapp/resources/Heritage/shi/139/t_13 90159b2.jpg

Image:



Caption:	Traill's Hut, view looking south west
Copy right:	Warrumbungle Shire Council
Image by:	Peter Duggan
Image date:	10/02/2018
Image number:	
Image url:	http://www.environment.nsw.gov.au/maritimeheritageapp/resources/Heritage/shi/WebAP
	P/3451ec6613f97484ed1be5fd1c24674e758.JPG
Thumbnail url:	http://www.environment.nsw.gov.au/maritimeheritageapp/resources/Heritage/shi/WebAP
	P/Thumb_test3451ec6613f97484ed1be5fd1c24674e758.JPG

SHI number 1390159 Study number Heritage Day 7

Item name: Traill's Hut

Location: Coolah Tops National Park Hildegard Road Coolah 2843

Warrumbungle



Caption:	Traill's Hut, north elevation
Copy right:	Warrumbungle Shire Council
Image by:	Peter Duggan
Image date:	10/02/2018
Image number:	
Image url:	http://www.environment.nsw.gov.au/maritimeheritageapp/resources/Heritage/shi/WebAP
	P/345c6dff84920914f639ae7f12d74be2e2f.JPG
Thumhnail unle	http://www.opviropmont.new.gov.gu/maritimohoritagoopp/rosourcos/Horitago/shi/M/ohAP

P/345c6dff84920914f639ae7f12d74be2e2f.JPG Thumbnail url: http://www.environment.nsw.gov.au/maritimeheritageapp/resources/Heritage/shi/WebAP P/Thumb_test345c6dff84920914f639ae7f12d74be2e2f.JPG

SHI number 1390175 Study number Heritage Day 8

Item name: Tucklan Hall

Location: 2018 Avonside Road Tucklan 2843			Warrumbungle	
Address:	2018 Avonside Road		Planning:	Northern
Suburb/nearest town:	Tucklan 2843			
Local govt area:	-		Parish:	Dapper
State:	NSW		County:	Lincoln
Other/former names:				
Area/group/complex:			Group	DID:
Aboriginal area:	Wiradjuri			
Curtilage/boundary:				
Item type:	Built	Group: Community Facilities	Category: Hall H	Public
Owner:				
Admin codes:		Code 2:	Code 3:	
Current use:	Private			
Former uses:	Community Hall			
Assessed significance:	Local	End	orsed significance:	
	Tucklan Hall was constructed in 1932 following much community fund raising and agitation for its establishment. It served as a community focus for most of the Twentieth Century and has hosted numerous community celebrations and events. It is an example of a Interwar period vernacular style country hall constructed of corrugated iron clad timber framed walls with a gable roof.			

SHI number 1390175 Study number Heritage Day 8

Item name: Tucklan Hall

Location: 2018 Avonside Road Tucklan 2843

Warrumbungle

Historical notes of provenance: Before Word War I, the residents of the Tucklan area had held fund raising functions to enable the community to build a hall so that dances, concerts and meetings could be held locally. Sports days and dances were held at the properties of Belinda Vale and Avoca Vale while woolshed dances were held at Atkins. One hundred pounds had been raised and some of this amount went towards the Red Cross and other War efforts. Finally by 1932 sufficient funds were available and land and building materials were purchased. The hall was built by Mr. Jim Peck with the help of Tucklan residents. The contract price for the erection of the hall was 28 pounds. However, the Hall Committee was so pleased with the construction that a sum of 40 pounds was paid.

The hall was constructed of corrugated iron walls and roof, wooden floor with a dancing area and stage. A ladies and gentlemen's toilet was provided. Mr. Sam Madigan was one of the original trustees. Other members of the Trust were Ted Mills, Darcy Jones, George Williams and James Craft.

The hall was officially opened on 9th November, 1932, by Mr. James D. Craft, the chairman of the Organising Committee. A large crowd was present to celebrate the opening with the music being provided by Inder's orchestra, a local group.

A very descriptive news article of the time describes the hall as such:

'Through the courtesy of Mr. Auburn Jones, the writer was taken to inspect the new hall at Tucklan on Sunday. The residents of the village and the farmers thereabout have good reason to bo proud of their achievement in having the building opened free of debt, considering the limited funds at their disposal. They certainly have received good value for their money, a substantially built and nicely finished job for £170, or £200 including the piano. Its outside appearance is neat and workmanlike, and inside it is spacious and solid, with that cleanness that only new timber imparts. When the plans of the building were being drawn up special attention was given to the flooring, for the committee realised

that the hall would be used principally for dancing, and a good floor is the main thing. Resting on iron bark blocks every three feet, all over, the smooth boards havo no chance of becoming buckled, no matter what the weather conditions may be. If you have not yet visited Tucklan to try out the new hall, why not take a run out tomorrow night, when a ball in aid of the Gulgong Hospital will be held. A pleasnnt surprise awaits you, and, besides the evening's enjoyment, you will appreciate the hospitality for which the village is famous.' (Mudgee Guardian, 24 November, 1932)

On January 26th, 1942 the anniversary ball was held in the hall with proceeds raised towards providing a supper room for the hall.

The local hall was used for many community purposes, also as a venue for visiting artists, performers, travelling picture shows, Federal, State and Local Government election polling booths, but most importantly country dances. A wonderful article on country dances appeared in the local Tucklan history book 'Tales of Tucklan and the Stringy Bark Goldfields':

Country Dances.

'Dances in a small country village or community were always looked forward to with a great deal of expectancy and excitement. The tin halls were washed down and the row of wooden seating attached to each wall to accommodate the patrons were thoroughly scrubbed.

Wood was gathered for the outside fire which provided warmth for those not dancing and boiled water for the tea and coffee with the supper that was handed around on plates during the night. Supper consisted of sandwiches that had been prepared at a working bee by the organising ladies. Delicious home made cakes and biscuits were also served.

Dance patrons were not only young people but often parents came too and children were brought along by married couples. The attendance of the older parents was often, but no always due to a wish or social contact but also to serve to overlook and if necessary to chastise their child-en for unseemly conduct. In those days the consumption of liquor or smoking in public by girls was very much frowned upon. Unless engaged, its was not customary for young men to bring girls to these functions. Single women came and paid for their own tickets and then sat expectantly on the wooden seating around the hall looking excited or demure as their expectations of the

SHI number 1390175 Study number Heritage Day 8

Item name: Tucklan Hall

Location: 2018 Avonside Road Tucklan 2843

Warrumbungle

night demanded.

The men arrived by horse, sulky and push bike or would even walk some miles to attend. They would usually mill around the door of the hall - peer inside and size up the girls inside. In winter time the men would wear overcoats with the collar of course turned up. This not only copied the early American movies but also gave them a mysterious appearance which was considered fashionable.

If their observation of the girls present brought desire to dance with one or more the boys then bought a ticket from a hole in the wall of the building specifically made for that purpose. When the orchestra finally started playing the men then descended upon the girls they thought would have that dance with them. If she refused, he usually went along the line of girls along the wall until finally finding a partner. With the end of each dance the boys mostly retreated outside again to talk, and decide whom to ask for the next dance.

Unless engaged to each other or at least 'going seriously together', it was not customary for the boys to sit beside the girls in the hall. Neither was it customary or even acceptable for girls to leave the room alone. The young men at the dance usually indicated their preference for any girl by asking her to have the last dance of the night with him. Sometimes he was granted the privilege, sometimes not.

It was a good barometer of that particular girl's regard for him. It also interested older people attending the dance and gave them something to talk about on the party line phone between dances.

Above all, these country dances provided an opportunity for people to meet socially, to enjoy mixed company, flirt a little, boast a little, dance strenuously, if not always elegantly, and for many country boys to meet the girl they courted and finally married, for better or worse.'

Note: Information for the above article was taken from the publication 'Tales of Tucklan and the Stringy Bark Goldfields', published in 1993, compiled and written by Anne Watts, W.A. Graham, M.B.E., and Debbie Robinson.

Themes:	National theme 8. Culture	State theme Leisure	Local theme
	8. Culture	Social institutions	
n ·			

Designer:

Builder: Mr. Jim Peck

Year started:

Year completed: 1932

Circa: No

Physical description: A small, vernacular style former Community Hall building, gable ended and rectangular in plan. A skillion wing is attached on the eastern side of the hall and another skillion roof is over the stage area. The roof and walls are clad in corrugated iron, laid horizontally to the main hall and vertically to the side skillion, which indicates that it was added at a later stage. The frame of the hall is cypress pine supported on timber stumps. At the entrance, in the end gable, is a pair of timber boarded doors. At the side is a timber boarded door with timber boarded shutter window openings to either side. The projecting stage area also has a timber boarded shutter window opening.

Inside the building is unlined and there are a number of original signs, such as exit signs, and perimeter timber bench seating. On the stage area the window shutter has been signed by one of the 'comic' actors of the 1930s period. It reads 'The Sloggetts 7th Jan 1938, J. Duncanson Comic' and 'always remember the Sloggetts second visit 6th September 1939, R. Loveday MCEAA'. Another Musical Review Company also left their sign on the stage wall. The original piano still stands in the hall. The hall is occasionally used for dances.

At the rear of the Hall are two small corrugated iron clad 'outhouses', beside a single Chinese elm. At the entry to the site is a very old eucalyptus Tree that was marked by a surveyor.

Physical condition level:

SHI number 1390175 Study number Heritage Day 8

Warrumbungle

Item name: Tucklan Hall

Location: 2018 Avonside Road Tucklan 2843

Physical condition:	-					
Archaeological potential level:						
- Archaeological						
potential Detail:						
Modification dates:	c1940s supper room add	ed				
	- Continue to record and r					
	 Continue to maintain bu The curtilage or setting of 			he title of the Lot of l	and that it stands (n
	Management category		Management			
Further comments:						
Criteria a):						
[Historical						
significance]						
Criteria b):						
[Historical						
association						
significance]						
Criteria c):	The hall has a moderate l	evel of local aest	hetic significance as a	good example of a In	terwar period vern	acular
-	style rural community had	11.				
Technical						
significance]						
Criteria d):	The Tucklan Hall has a h	-	al significance as the lo	ocation for numerous	community events	and
[Social/Cultural	meetings during the Twe	ntieth Century.				
significance]						
Criteria e):						
[Research						
significance]						
Criteria f):						
[Rarity]						
Criteria g):	The Tucklan Hall is repre	contative of cou	atry halls in small wills	ges. It is also represent	tative of the style	of
[Representative]	community buildings con		-		fative of the style	01
ntactness/Integrity:						
References:	Author	Ti	tle			Year
	Anne Watts, W.A. Grahar	m, M.B.E., ar Ta	ales of Tucklan and the	Stringy Bark Goldfie	elds'	1993
	Roy Cameron	Τι	ucklan Public hall			2004
Studies:	Author	Title			Number	Year
	Hickson & Cameron	Coolab Shira (и., р. о	
	Peter Duggan		Community Based Heri Shire Community Bas		Heritage Day 8	2004 2018

This report was produced using the State Heritage Inventory application provided by the Heritage Division, Office of Environment and Heritage

SHI number 1390175 Study number Heritage Day 8

Warrumbungle

Item name: Tucklan Hall

Location: 2018 Avonside Road Tucklan 2843

Parcels:	Parcel code	Lot number 107	Section number	Plan code DP	Plan number 754334	
Latitude:	-32.141409			Longitude:	149.394782	
Location validity:				Spatial accuracy:		
Map name:				Map scale:		
AMG zone:			Easting:		Northing:	
Listing:	Name		Title Heritage study		Number	ListingDate 08/09/2005
Data entry:	Data first entered:	30/11/2004	Data updated:	27/10/2018	Statu	s: Completed

SHI number 1390175 Study number Heritage Day 8

Item name: Tucklan Hall

Location: 2018 Avonside Road Tucklan 2843

Warrumbungle

Image:



Caption:	Tucklan Hall
Copy right:	B.J. Hickson
Image by:	B.J. Hickson
Image date:	16/11/2004
Image number:	
Image url:	http://www.environment.nsw.gov.au/maritimeheritageapp/resources/Heritage/shi/139/139 0175b1.jpg
Thumbnail url:	http://www.environment.nsw.gov.au/maritimeheritageapp/resources/Heritage/shi/139/t_13 90175b1.jpg



SHI number 1390175 Study number Heritage Day 8

Item name: Tucklan Hall

Location: 2018 Avonside Road Tucklan 2843

Warrumbungle

Caption:	Tucklan Hall
Copy right:	B.J. Hickson
Image by:	B.J. Hickson
Image date:	16/11/2004
Image number:	
Image url:	http://www.environment.nsw.gov.au/maritimeheritageapp/resources/Heritage/shi/139/139 0175b2.jpg
Thumbnail url:	http://www.environment.nsw.gov.au/maritimeheritageapp/resources/Heritage/shi/139/t_13 90175b2.jpg

Image:



Caption:	Tucklan Hall - window shutter on the stage area.
Copy right:	B.J. Hickson
Image by:	B.J. Hickson
Image date:	16/11/2004
Image number:	
Image url:	http://www.environment.nsw.gov.au/maritimeheritageapp/resources/Heritage/shi/139/139
Thumbnail url:	0175b3.jpg http://www.environment.nsw.gov.au/maritimeheritageapp/resources/Heritage/shi/139/t 13
	90175b3.jpg

SHI number 1390175 Study number Heritage Day 8

Item name: Tucklan Hall

Location: 2018 Avonside Road Tucklan 2843

Warrumbungle



Caption:	Tucklan Hall - Piano remains.
Copy right:	B.J. Hickson
Image by:	B.J. Hickson
Image date:	16/11/2004
Image number:	
Image url:	http://www.environment.nsw.gov.au/maritimeheritageapp/resources/Heritage/shi/139/139 0175b4.jpg
Thumbnail url:	http://www.environment.nsw.gov.au/maritimeheritageapp/resources/Heritage/shi/139/t_13 90175b4.jpg
Imaga	

SHI number 1390175 Study number Heritage Day 8

Item name: Tucklan Hall

Location: 2018 Avonside Road Tucklan 2843

Warrumbungle



Caption: Tucklan Hall - interior sign with direction and exit light.

1	5 5
Copy right:	B.J. Hickson
Image by:	B.J. Hickson
Image date:	16/11/2004
Image number:	
Image url:	http://www.environment.nsw.gov.au/maritimeheritageapp/resources/Heritage/shi/139/139 0175b5.jpg
Thumbnail url:	http://www.environment.nsw.gov.au/maritimeheritageapp/resources/Heritage/shi/139/t_13 90175b5.jpg



Caption:Tucklan Hall - interior view towards the stage area.Copy right:B.J. HicksonImage by:B.J. Hickson

SHI number 1390175 Study number Heritage Day 8

Item name: Tucklan Hall

Location: 2018 Avonside Road Tucklan 2843

Warrumbungle

Image date:	16/11/2004
Image number:	
Image url:	http://www.environment.nsw.gov.au/maritimeheritageapp/resources/Heritage/shi/139/139 0175b6.jpg

Thumbnail url: http://www.environment.nsw.gov.au/maritimeheritageapp/resources/Heritage/shi/139/t_13 90175b6.jpg

Image:



Caption:	Roy Cameron views the Surveyor's tree with Tucklan Hall on left side of image.
Copy right:	B.J. Hickson
Image by:	B.J. Hickson
Image date:	16/11/2004
Image number:	
Image url:	http://www.environment.nsw.gov.au/maritimeheritageapp/resources/Heritage/shi/139/139
	0175b7.jpg
Thumbnail url:	http://www.environment.nsw.gov.au/maritimeheritageapp/resources/Heritage/shi/139/t_13
	90175b7.jpg
-	

SHI number 1390175 Study number Heritage Day 8

Item name: Tucklan Hall

Location: 2018 Avonside Road Tucklan 2843

Warrumbungle



Caption:	Tucklan Hall, view looking south east
Copy right:	Warrumbungle Shire Council
Image by:	Peter Duggan
Image date:	07/02/2018
Image number:	
Image url:	http://www.environment.nsw.gov.au/maritimeheritageapp/resources/Heritage/shi/WebAP
	P/3451ef5894ea6864027bc18c47096bf043e.JPG
Thumbnail url:	· · · · · · · · · · · · · · · · · · ·
	P/Thumb_test3451ef5894ea6864027bc18c47096bf043e.JPG

SHI number 1390175 Study number Heritage Day 8

Item name: Tucklan Hall

Location: 2018 Avonside Road Tucklan 2843

Warrumbungle



Caption:	Tucklan Hall, view looking north east
Copy right:	Warrumbungle Shire Council
Image by:	Peter Duggan
Image date:	07/02/2018
Image number:	
Image url:	http://www.environment.nsw.gov.au/mai

http://www.environment.nsw.gov.au/maritimeheritageapp/resources/Heritage/shi/WebAP P/345528f7555d60a46a7b4008e86a336c6bc.JPG

Thumbnail url: http://www.environment.nsw.gov.au/maritimeheritageapp/resources/Heritage/shi/WebAP P/Thumb_test345528f7555d60a46a7b4008e86a336c6bc.JPG

SHI number 1390176 Study number Heritage Day 8

Warrumbungle

Item name: Tucklan School (former)

Location: Avonside Road Tucklan 2844

Address:	Avonside Road		Planning:	Northern
Suburb/nearest town:	Tucklan 2844			
Local govt area: State: Other/former names:	-		Parish: County:	
Area/group/complex:			Group	ID:
Aboriginal area:	Wiradjuri			
Curtilage/boundary:				
Item type:	Built	Group: Education	Category: School	l - State (public)
Owner:				
Admin codes:		Code 2:	Code 3:	
Current use:	Private residence			
Former uses:	Community School			
Assessed significance:	Local	Е	ndorsed significance:	
	This place is historically signific which was a small village, althor residents.	-	-	

SHI number 1390176 Study number Heritage Day 8

Item name: Tucklan School (former)

Location: Avonside Road Tucklan 2844

provided for nearby schools.

Warrumbungle

Historical notes
 The settlement at Tucklan, formerly called Stringy Bark, during its gold-mining days was never officially
 proclaimed a village. Today it is shown on the map of the Parish of Yarrow as a cluster of small holdings ranging
 in area from 2 to 10 acres. In its heyday prior to the end of the 1800's the settlement contained four stores, a
 baker's shop. a butcher's shop, two blacksmith's shops, an inn, a wine shop, sundry buildings, several houses and
 tents spread over an area of about 100 acres. It even had the services of an undertaker.
 Agitation commenced for a local school in the early 1890's. In 1896, surveyor H.M. Terry was engaged by the
 Education Department to select a suitable site for the school within the settlement. He determined a suitable area
 on the hill adjacent to the main road through the settlement. The site contained an area of 10 acres, 2 acres for the

The first Tucklan school, which opened in 1897, was of the usual slab construction. Its initial status was as a provisional school, but within a few months due to increased enrolments, was reclassified as a public school. However, following a steep decrease in enrolments the school closed in 1914. The reduction in attendance was due to children from the area enrolling at the nearby Avonside school, and workers from the area leaving Tucklan during Word War I to seek employment in the city. Following its reopening in 1919 the Tucklan school was once again designated as a public school in 1922 and continued as such until 1940. It became a subsidised school in 1940-41, closed again, then re-opened in 1947-48, after which it was permanently closed.

The Tucklan school and residence still stands today and is one of the few remaining bush schools and school residence in the area. The old school bell had been in place until several years ago when it was removed for safe keeping. One can still see the remains of the old school gardens and the old pepper tree which would've provided welcome shade in summer. On the verandah remains the pegs where the students hung their hats and coats and at the other end of the verandah are the round moveable wash basins.

The quaint school residence arrived in 1925, being moved from the first school at Tallawang and re-erected next to the Tucklan school. Before the residence arrived the teacher had board and lodgings with local families. After the residence was provided the original school building was demolished and a previously closed building from Uarbry was moved and re-erected close to the school.

After the closure of the school in 1948 Mr. A. W. Yeo of 'Hillview' and Mr. Elwyn Inder of 'Cranborne' both who had school aged children were instrumental in establishing the Tucklan bus run. The bus conveyed the pupils to schools at Dunedoo.

In 1988 the school and grounds were privately owned by Mrs. E. M.Taylor, later being transferred to Mrs. R. M. Jones of Tucklan.

Note: Most of the information for the above article came from the 1993 publication, 'Tales of Tucklan and Stringy Bark Goldfields' by Anne Watts, W.A. Graham, M.B.E., and Debbie Robinson.

Themes:	National theme	State theme	Local theme
	6. Educating	Education	
Designer:			
Builder:			
Year started:	Year completed	l: 1927	Circa: No

SHI number 1390176 Study number Heritage Day 8

Location: Avonside Road Tucklan 2844

Warrumbungle

Physical description:Now a private residence, the school rooms and separate school house are located on the top of a rise on
Avonside Road. The school rooms have a sign on the side facing the street which reads 'Tucklan Public School
1927'. Near the site and facing the road is a large memorial rock bearing the inscription: 'This tree was planted
by ex-students of the Tucklan School to commemorate Tucklan reunion and history book launch 27.2.1994'.

The small school house is a timber framed structure clad in timber weatherboards with a gable roof clad in corrugated iron. At the front and rear are verandahs. The front being the original verandah. It is separately supported from the main roof on rectangular timber posts with three rails of timber between posts forming the balustrade. Front windows are timber framed double hung with 6 panes per sash. At each end of the house are brick chimneys. To the rear of the house a later verandah extends out and is partially enclosed. There is a hipped roof wing at the back which appears to be part of the original structure. A timber framed and clad 'outhouse' with a small shutter window, stands in the rear garden. A corrugated iron screen hides the toilet entrance.

The school room is a standard government single class room style building. This building plan was used extensively in country NSW. The classroom building matches the house in materials with timber framed weatherboard clad walls with a gable roof that extends down low over an enclosed verandah space and is set on timber stumps. Windows are timber framed double hung with 6 panes per sash. The enclosing of the verandah was a latter alteration to the original building.

There are some old plantings of pepper trees in the yard.

Physical condition level:		
Physical condition: Archaeological potential level:	al	
Archaeological potential Detail: Modification dates:		
	d - Continue to maintain buildings in good order.: - The curtilage or setting of this place shall be taken as being the title of the Lot of land that it stated as being the title of the title of the tit stated as being the titl	inds on.
Management:	Management category Management name	
Further comments:		
Criteria a): [Historical significance]	and early Twentieth Centuries.	ate Nineteenth
Criteria b): [Historical association significance]		
Criteria c): [Aesthetic/ Technical significance]	 early Twentieth Century standard government classroom buildings constructed of timber weather with gable roofs clad in corrugated iron. 	

SHI number 1390176 Study number Heritage Day 8

Warrumbungle

Item name: Tucklan School (former)

Location: Avonside Road Tucklan 2844

Criteria d): [Social/Cultural significance]						
Criteria e): [Research significance]						
Criteria f): [Rarity]						
	The former Tuckl country NSW in t		ngs are representative of gove th Century.	ernment school build	lings constructed th	roughout
Intactness/Integrity:						
References:		. Graham, M.B.E	Title C., at Tales of Tucklan and St	tringy Bark Goldfiel	ds	Year 1993
Studies:	Author Hickson & Came Peter Duggan		Shire Community Based Her nbungle Shire Community Ba		Number Heritage Day 8	Year 3 2004 2018
Parcels:	Parcel code	Lot number 28	Section number	Plan code DP	Plan number 754334	
Latitude:	-32.138668			Longitude: 14	19.397509	
Location validity:			SI	patial accuracy:		
Map name:				Map scale:		
AMG zone:			Easting:		Northing:	
Listing:	Name		Title Heritage study		Number	ListingDate 08/09/2005
	Data first entered:	20/11/2004	Data updated: 2	7/10/2010		: Completed

SHI number 1390176 Study number Heritage Day 8

Item name: Tucklan School (former)

Location: Avonside Road Tucklan 2844

Warrumbungle

Image:



Caption:	Tucklan School (former)
Copy right:	B.J. Hickson
Image by:	B.J. Hickson
Image date:	16/11/2004
Image number:	
Image url:	http://www.environment.nsw.gov.au/maritimeheritageapp/resources/Heritage/shi/139/139 0176b1.jpg
Thumbnail url:	http://www.environment.nsw.gov.au/maritimeheritageapp/resources/Heritage/shi/139/t_13 90176b1.jpg

Image:



 Caption:
 Tucklan School (former) with large memorial rock in foreground.

 Copy right:
 B.J. Hickson

 Image by:
 B.J. Hickson

 Image date:
 16/11/2004

 Image number:
 Image number:

SHI number 1390176 Study number Heritage Day 8

Item name: Tucklan School (former)

Location: Avonside Road Tucklan 2844

Warrumbungle

Image url:	http://www.environment.nsw.gov.au/maritimeheritageapp/resources/Heritage/shi/139/139
Thumbnail url:	0176b2.jpg http://www.environment.nsw.gov.au/maritimeheritageapp/resources/Heritage/shi/139/t_13 90176b2.jpg

Image:



Caption:	Former school residence that is located nearby the school.
Copy right:	B.J. Hickson
Image by:	B.J. Hickson
Image date:	16/11/2004
Image number:	
Image url:	http://www.environment.nsw.gov.au/maritimeheritageapp/resources/Heritage/shi/139/139 0176b3.jpg
Thumbnail url:	http://www.environment.nsw.gov.au/maritimeheritageapp/resources/Heritage/shi/139/t_13 90176b3.jpg

SHI number 1390176 Study number Heritage Day 8

Item name: Tucklan School (former)

Location: Avonside Road Tucklan 2844

Warrumbungle




Caption:	Tucklan School (Former), view looking south east towards former school house
Copy right:	Warrumbungle Shire Council
Image by:	Peter Duggan
Image date:	22/11/2017
Image number:	
Image url:	http://www.environment.nsw.gov.au/maritimeheritageapp/resources/Heritage/shi/WebAP
	P/345dc5c9d7f38d64872bb89f35b85d439c2.JPG
Thumbnail url:	http://www.environment.nsw.gov.au/maritimeheritageapp/resources/Heritage/shi/WebAP
	P/Thumb_test345dc5c9d7f38d64872bb89f35b85d439c2.JPG

SHI number 1390176 Study number Heritage Day 8

Item name: Tucklan School (former)

Location: Avonside Road Tucklan 2844

Warrumbungle



Caption:	Tucklan School (Former), view looking east towards former classroom
Copy right:	Warrumbungle Shire Council
Image by:	Peter Duggan
Image date:	22/11/2017
Image number:	
Image url:	http://www.environment.nsw.gov.au/maritimeheritageapp/resources/Heritage/shi/WebAP
	P/345474fbacff7864075bffc6a1f245e99f3.JPG
Thumbnail url:	http://www.environment.nsw.gov.au/maritimeheritageapp/resources/Heritage/shi/WebAP

Irl: http://www.environment.nsw.gov.au/maritimeheritageapp/resources/Heritage/shi/Web P/Thumb_test345474fbacff7864075bffc6a1f245e99f3.JPG

Warrumbungle

Item name: Uarbry Cemetery

Location: off Cross Street Uarbry 2329

Address:	off Cross Street			Plannin	g: Northern	
Suburb/nearest town:	Uarbry 2329					
Local govt area: State: Other/former names:	-				h: Uarbry y: Bligh	
Area/group/complex:				Grou	ıp ID:	
Aboriginal area:	Wiradjuri					
Curtilage/boundary:						
Item type:	Landscape	Group:	Cemeteries and Burial Sites	Category: Cer	netery/Graveyard/Burial Ground	
Owner:						
Admin codes:		Code 2:		Code 3:		
Current use:	Cemetery					
Former uses:	Cemetery					
Assessed significance:	Local	Endorsed significance:				
	An early district cemetery which contains some exceptional grave stones. It contains important community memorials and the graves of a number of early pioneers including: Campbell, Hensley, Hobbins, McGrath, Piper, Weis and Lynch.					

Item name: Uarbry Cemetery

Location: off Cross Street Uarbry 2329

Warrumbungle

Historical notes By 1833 when Captain Piper, later of Bathurst, was travelling from Maitland to Bathurst through this district, it **of provenance:** was already known as Uarbry.

The layout for the Uarbry Village was completed by Surveyor Edward Fisher on 29th June, 1868. The village is situated at the confluence of the Turee Creek and Talbragar River. Uarbry had a nearby provisional school from September 1869 to April 1874; a public school from May 1874 to May 1889; a provisional school from September 1897 to March 1898; a public school from April 1898 to June 1903, and a public school from February 1906 to May 1910.

The first effort to establish a Post Office at Uarbry was made in 1867, when local representation was lodged through Mr James White M.L.A. for the Upper Hunter to the Postmaster-General. The office was approved but not opened as no suitable person would accept the position. At the time 22 families lived in and near Uarbry.

William Albert Piper

Known in his later years as the 'Grand Old Man of Uarbry', William Albert Piper was born at Cassilis on 6th June, 1853, the son of William and Ann Piper. As a boy William Albert (Abe) lived with his parents at 'Landowery' and went to school at Cassilis. He first worked as a carrier with a wagon and horse team, later becoming a successful farmer and grazier. At Denison Town on 8th November, 1885 he married Ann Rains, a daughter of the late William Robert and Lucy Rains, who were also among the very early pioneers of the Uarbry district. W.A Piper was a progressive townsman, President of the Uarbry Sports Club for thirty years and its Secretary for about twenty years. He took a leading part in having the public hall erected at Uarbry and was a keen supporter for a railway line from Leadville, through Uarbry and Cassilis to Merriwa. As a devout Anglican, he was Rector's Warden for many years and Secretary of the Church Building Fund. The beautiful church, St. John the Evangelist, erected at a cost of £500, when built, was handed over free of debt (since destroyed by the Sir Ivan Fire in 2017).

The Uarbry Cemetery is situated about half a kilometre in a north-westerly direction from the village of Uarbry, being in the Parish of Uarbry, County of Bligh. it was situated in former Reserve No. 23, permission being given in 1875, for the cemetery area to be excised from the Reserve. The plan of the cemetery which provided separate lots for the Church of England, Roman Catholics, Presbyterians, Wesleyans, Jews, Independents and general burials was approved in 1876 and the cemetery dedicated on 13th March, 1877. A public road access from Uarbry to the cemetery was provided. A crown road runs along the western side of the cemetery, and another crown road divides the cemetery into two parts.

The first Trustees of the Roman Catholic portion of the cemetery were: Right Rev. James Murray, Rev. Michael Kearns, James Devoy, Francis Devoy, John Bourke, Hugh Waterford, Thomas Hensley and John Wesley. Five of the eight trustee's are buried in the Uarbry Cemetery, including Thomas Hensley who died in 1916 at the age of 92 years. Another was John Joseph Bourke, a grazier of Glenfield, Mendooran who married Bridget Cohen of Uarbry and passed away in 1929 at the age of 82 years. The former Coolah Shire Council took over as trustee the control and management of the cemetery in 1966.

Nine persons were buried in the cemetery prior to it being dedicated in 1877. This was not unusual in rural areas, for it could take up to ten years from the time the cemetery site was selected until it was surveyed and dedicated. The first burials on the site were Margaret Hensley on 4th April, 1883, aged one year, and Michael John Shea, 31st December, 1883, age 7 months. Before the year 1900, forty four children under the age of 14 years had been buried in the cemetery. One of the greatest tragedy was that of the Hobbins family of Leadville. Martin Hobbins and Catherine Devoy were married in Sydney in 1849. The Hobbins family lived a gypsy life for the first few years but finally settled on the property 'Old Castle' near Leadville. Martin built his house from wattle and daub and part of it stands today. Whilst away droving, Martin's family was decimated by diphtheria. Soon after Christmas in 1876 Martin left 'Old Castle' and did not return until May, 1877. During this time his eldest daughter Catherine died, fourteen days later, Teressa, aged nine passes away. Twelve days later their brother Ambrose, aged six followed. All victims of diphtheria. On April 28th Martin's wife Catherine dies whist giving birth. A month later Mary, aged 18 years became the last victim to the disease. All are buried in the Catholic portion of the Uarbry Cemetery.

SHI number 1390142 Study number Heritage Day 5

Item name: Uarbry Cemetery

Location: off Cross Street Uarbry 2329 Warrumbungle

Martin arrived home soon after, and it is stated that during his mourning he cut, shaped and inscribed their five headstones with his own hands. He then carried these by horse and dray to the cemetery at Uarbry, his family's final resting place. Martin died 13 years later of cancer in 1890 and was buried with his family.

Approximately 230 persons are buried in the Uarbry Cemetery. Cemetery records are never complete and on occasions it has been found that no records of burials have been kept for certain periods. Cemetery trustees have the responsibility as to the keeping of appropriate records. However, with cemeteries in outlying areas, there have been times when trustees have passed on or left the district and it has been difficult to find persons to undertake the task. It was mainly for this reason that in 1966 the Local Government Act was amended, that for almost all cemeteries in the state, for the local council to become the trustee of cemeteries with the responsibility for their control, management and maintenance.

Several pioneering family members are buried in the Uarbry Cemetery. These are : Hensley, McMaster, Piper, Hobbins, Ross, Devoy, Schiemer, Cohen, Auld, Nairne, Houlahan, Burdett, Rains, Wesley, etc.

Themes: National theme State theme Local theme 9. Phases of Life Birth and Death **Designer:**

Duild

Builder:				
Year started:	Year completed:	Circa: No		
Physical description:	scription: An open grassland where many spring flowers bloom. Some may be remnants of early plantings including iris and calendulas. The cemetery contains the last remains of many early settlers of the area including such names as Campbell, Hensley, McGrath, Piper, Weis and Lynch.			
	monument and a large angel at the opposite end it is the grave of Hugh James Waterfo Jane Waterford in 1912. And later the grave also of Jane Waterford. Hugh James Water	most prominent monuments in the cemetery is one which contains a large ornate pedestal style nd a large angel at the opposite end it is the grave of Hugh James Waterford, erected by his wife ord in 1912. And later the grave also of Jane Waterford. Hugh James Waterford was the son of the convict William Waterford who was an important property manager for the Bowman family.		
	A number of the grave sites have the remnants of timber frames and picket style fencir posts. One of these is the resting place of Timothy Houlahan in 1887.	ng, and shaped corner		
	A row of six rather primitively carved sandstone headstones with a cross carved into the devoted to the memory of members of the Hobbins family, who all died in 1877 within another from a fever.	-		
	A number of the headstones indicate that the person died at Gulgong. At that time Gulg hospital to Uarbry.	gong had the nearest		
Physical condition level:				
Physical condition: Archaeological potential level:				
Archaeological potential Detail: Modification dates:				
management: ·	- Encourage active recording of information for cemeteries and isolated graves. - The curtilage or setting of this site shall be taken as being the title of the Lot of land th on.	at the cemetery stands		

SHI number 1390142 Study number Heritage Day 5

Item name: Uarbry Cemetery

	Location:	off Cross Street Uarbry 2	2329		Warrumbungle
Î	Management:	Management category	Management na	ame	
	Further comments:				
	Criteria a): [Historical significance]				
	Criteria b): [Historical association significance]	The cemetery has associat	ions with a number of persons who playe	ed a role in the developme	ent of Uarbry.
	Criteria c): [Aesthetic/ Technical significance]				
	Criteria d): [Social/Cultural significance]		etery is an important element of the story of residents of the district. The place has		
	Criteria e): [Research significance]				
	Criteria f): [Rarity]				
	Criteria g): [Representative]	The cemetery is represent local significance in this r	ative of places developed in the 19th cen egard.	tury to bury the dead. It is	has a high level of
I	ntactness/Integrity:				
	References:	Author Roy Cameron	Title Around the Black Stump		Year 1992
	Studies:	Author Hickson & Cameron Peter Duggan	Title Coolah Shire Community Based Herita Warrumbungle Shire Community Based	ge Study Heri	nber Year itage Day 5 2004 2018
	Parcels:	Parcel code Lot nu	mber Section number	Plan code Plan	number
	Latitude:	-32.042488		Longitude: 149.76146	64
	Location validity:		Spati	al accuracy:	
	Map name:			Map scale:	
			Fasting	Nouthi	

Easting:

AMG zone:

Northing:

This report was produced using the State Heritage Inventory application provided by the Heritage Division, Office of Environment and Heritage

SHI number 1390142 Study number Heritage Day 5

Item name: Uarbry Cemetery

 Location:
 off Cross Street Uarbry 2329
 Warrumbungle

 Listing:
 Name
 Title
Heritage study
 Number
 ListingDate
08/09/2005

 Data entry:
 Data first entered:
 02/11/2004
 Data updated:
 27/10/2018
 Status:
 Completed

SHI number 1390142 Study number Heritage Day 5

Item name: Uarbry Cemetery

Location: off Cross Street Uarbry 2329

Warrumbungle

Image:



Caption:The area of the Uarbry CemeteryCopy right:B.J. HicksonImage by:B.J. HicksonImage date:26/10/2004Image number:Image url:Image url:http://www.environment.nsw.gov.au/maritimeheritageapp/resources/Heritage/shi/139/139
0142b1.jpgThumbnail url:http://www.environment.nsw.gov.au/maritimeheritageapp/resources/Heritage/shi/139/t_13
90142b1.jpg



SHI number 1390142 Study number Heritage Day 5

Item name: Uarbry Cemetery

Location: off Cross Street Uarbry 2329

Caption:	u: Uarbry Cemetery headstones, commenorating the Hobbins family who died within a few days and weeks of each other due to a fever outbreak in the area.	
Copy right:	B.J. Hickson	
Image by:	B.J. Hickson	
Image date:	26/10/2004	
Image number:		
Image url:	http://www.environment.nsw.gov.au/maritimeheritageapp/resources/Heritage/shi/139/139	
Thumbnail url:	0142b2.jpg http://www.environment.nsw.gov.au/maritimeheritageapp/resources/Heritage/shi/139/t_13 90142b2.jpg	

Image:



Caption: Waterford headstone with elaborate monument and angel at Uarbry Cemetery.

-	o , , ,
Copy right:	B.J. Hickson
Image by:	B.J. Hickson
Image date:	26/10/2004
Image number:	
Image url:	http://www.environment.nsw.gov.au/maritimeheritageapp/resources/Heritage/shi/139/139
	0142b3.jpg
Thumbnail url:	http://www.environment.nsw.gov.au/maritimeheritageapp/resources/Heritage/shi/139/t_13
	90142b3.jpg

SHI number 1391216 Study number

Warrumbungle

Item name: Ulamambri Hall

Location: 15 Ulamambri Street Ulamambri 2357

Auui (33,	15 Ulamambri Street		Planning: Northern
uburb/nearest town:	Ulamambri 2357		
Local govt area: State:			Parish: Toorawandi County: Napier
Other/former names:			
Area/group/complex:			Group ID:
Aboriginal area:	Gamilaroi		
Curtilage/boundary:			
Item type:	Built	Group: Community Facilities	Category: Hall Public
Owner:			
Admin codes:		Code 2:	Code 3:
Current use:	Community Hall		
Former uses:	Community Hall		
ssessed significance:	Local	Endorse	ed significance:
significance:	active management committee symbolic of the development of early twentieth centuries. It is	of smaller villages that accompanied clo a modest example of a Interwar period	cinema. The hall continues to have an e as a centre for community. The hall is oser settlement in the late nineteenth and vernacular style community-built public
	corrugated iron. The significat weatherbaord cladding with C The Ulamambri Hall has a hig historical and aesthetic signific The Ulamambri Hall was cons World War I. Timber for the h reported that the construction Purlewaugh. (Mudgee Guardia	nce of the building has been compromis liplock. h level of social significance at a local l cance. It also has a moderate local level structed in the early 1920s as a facility tr all was cut locally by Paul's sawmill at of the hall was held up awaiting the sup an, 20 February, 1922)	level and a moderate level of local of rarity and representativeness. o welcome local men home from service in Purlewaugh. A newspaper article in 1922 ply of timber from the sawmill in
	corrugated iron. The significat weatherbaord cladding with C The Ulamambri Hall has a hig historical and aesthetic signific The Ulamambri Hall was cons World War I. Timber for the h reported that the construction of Purlewaugh. (Mudgee Guardia The area around Purlewaugh v covered the area now known a immediately after World War for soldier settlement. The firs sold in 1914-1915. As families Ulamambri-Purlewaugh district The hall was lined internally s on various occasions.	nce of the building has been compromis liplock. h level of social significance at a local l cance. It also has a moderate local level structed in the early 1920s as a facility to all was cut locally by Paul's sawmill at of the hall was held up awaiting the sup an, 20 February, 1922) vas first settled by Europeans in the 183 is Ulamambri. Large runs appear have d I. During the 1920s the properties Napi t Uliman subdivision took place in 1902 s moved into the district community fac who had moved to Curlewis later move ct. (Young) ome time after construction and was use	ed by the replacement of the original level and a moderate level of local of rarity and representativeness. o welcome local men home from service in Purlewaugh. A newspaper article in 1922 ply of timber from the sawmill in 30s. Edward Cox's run of Ulamambri lominated the Purlewaugh area until er, Ulan and Ulamambri were subdivided 2 and additional blocks were separated and illities began to be developed. (Carney) ed westwards to farm in the ed by the local school as a teaching facility
of provenance:	corrugated iron. The significat weatherbaord cladding with C The Ulamambri Hall has a hig historical and aesthetic signific The Ulamambri Hall was cons World War I. Timber for the h reported that the construction of Purlewaugh. (Mudgee Guardia The area around Purlewaugh v covered the area now known a immediately after World War for soldier settlement. The firs sold in 1914-1915. As families Ulamambri-Purlewaugh district The hall was lined internally s on various occasions. In 1991 the seriously weathered	nce of the building has been compromis liplock. h level of social significance at a local l cance. It also has a moderate local level structed in the early 1920s as a facility t all was cut locally by Paul's sawmill at of the hall was held up awaiting the sup an, 20 February, 1922) was first settled by Europeans in the 183 s Ulamambri. Large runs appear have d I. During the 1920s the properties Napi t Uliman subdivision took place in 1902 s moved into the district community fac who had moved to Curlewis later move ct. (Young) ome time after construction and was use ed external cladding of the hall was rem the Coonabarabran Apex Club as the m	ed by the replacement of the original level and a moderate level of local of rarity and representativeness. o welcome local men home from service in Purlewaugh. A newspaper article in 1922 ply of timber from the sawmill in 30s. Edward Cox's run of Ulamambri lominated the Purlewaugh area until er, Ulan and Ulamambri were subdivided 2 and additional blocks were separated and ilities began to be developed. (Carney)

SHI number 1391216 Study number

Item name:	Ulamambri Hall			
Location:	15 Ulamambri Street Ulamambri 2357	Warrumbungle		
Designer	Unknown			
Builder	Various			
Year started	Year completed: 1922	Circa: Yes		
Physical description	It was originally clad externally with milled weather Cliplock. At the same time the four side windows w	ernacular style hall with a simple gable roof aligned east-west. rboards. These were removed in 1991 and the building clad in vere removed and the window openings covered over. The sides. These are currently closed with temporary ledged and iginal ledged and braced doors.		
	The hall is lined internally with cypress lining boards laid horizontally which cover the walls and the mansard shaped ceiling. A lancet shaped ticket window has been cut in the lining boards at the front of the hall. Three tie rods through the centre of the hall provide additional bracing to the side walls. An early exit sign is fitted over the northern doorway. The hall retains very early electric lights with decorative shades.			
	The hall contains the Ulamambri honour roll for W have been used with the hall over the decades.	orld War I, as well as various bench seats and tables which		
Physical condition level:		ear of the hall from cement blocks.		
Physical condition Archaeologica potential level		condition.		
Archaeological				
potential Detail: Modification dates:	Re-cladding of exterior in Cliplock 1991. This invo cladding which appears to have deteriorated quite b	lved the total removal of the hall's original clapboard adly. The original doors were removed and replaced around d the openings covered over by the Cliplock cladding.		
	A new roof has been fitted to the hall in the c.2000	3.		
	should focus on maintenance of the existing fabric to pests. Replacement of building fabric, if required, sh	the rear of the hall. the community hall. The ongoing management of the building to ensure that the hall is weatherproof and free of destructive ould be undertaken with elements of matching materials and plock cladding. Conservation management for the hall to		
Management:	Management category N	lanagement name		
Further comments:				
Criteria a): [Historical significance]		cal significance at a local level. It is symbolic of the loser settlement in the late nineteenth and early twentieth		
Criteria b): [Historical association significance]	The hall has little historical association significance			

Date: 28/10/2018

This report was produced using the State Heritage Inventory application provided by the Heritage Division, Office of Environment and Heritage

SHI number 1391216 Study number

Warrumbungle

Item name: Ulamambri Hall

Location: 15 Ulamambri Street Ulamambri 2357

	Criteria c): [Aesthetic/ Technical significance]	The significance of the building has been compromised by the replacement of the original weatherboard cladding with Cliplock.					
	Criteria d): [Social/Cultural significance]	The Ulamambri Hall has a high level of social significance at a local level. It has been a focus of activity for the Ulamambri community for over 90 years and has hosted numerous community celebrations and events. It has also served as a cinema. The hall continues to have an active management committee with a vision to ensure its ongoing role as a centre for community.					
	Criteria e): [Research significance]	The Ulamambri Hall has little technical/research significance.					
	Criteria f): [Rarity]			rity. It has managed to ret provide a venue for com		ction as a community	hub
	Criteria g): [Representative]			ve of country halls in sm the early twentieth centu			
Int	actness/Integrity:	The integrity of the	ors and windows.	has been compromised b It has a moderate level of nd fittings.		-	-
	References:	Author Davies, John		Title Information on Ulam	ambri Hall		Year 2006
		Carney, C.		Memoirs of C.N. Car		ibilee Album	1970
		Allan Roger Youn	g	From the top of the h	-		(1992
	Studies:	Author Ray Christison Peter Duggan		rabran Shire (former) He oungle Shire Community		Number ly	Year 2006 2018
	Parcels:	Parcel code	Lot number 3	Section number 2	Plan code DP	Plan number 759016	
	Latitude:	-31.330319			Longitude:	149.389318	
]	Location validity:				Spatial accuracy:		
	Map name:	Coonabarabran			Map scale:	1:50000	
	AMG zone:	8735-S		Easting: 275		Northing: 313	
	Listing:	Name		Title Heritage study		Number	ListingDate
	Data entry:	Data first entered:	24/02/2008	Data updated:	28/10/2018	Status	: Completed

SHI number 1391216 Study number

Item name: Ulamambri Hall

Location: 15 Ulamambri Street Ulamambri 2357

Warrumbungle

Image:



Caption:	Ulamambri Hall, view looking north, c.2005
Copy right:	Warrumbungle Shire Council
Image by:	Ray Christison
Image date:	
Image number:	
Image url:	http://www.environment.nsw.gov.au/maritimeheritageapp/resources/Heritage/shi/139/139 1216b1.JPG
Thumbnail url:	http://www.environment.nsw.gov.au/maritimeheritageapp/resources/Heritage/shi/139/t_13 91216b1.JPG

SHI number 1391216 Study number

Item name: Ulamambri Hall

Location: 15 Ulamambri Street Ulamambri 2357

Warrumbungle



Caption:	Ulamambri Hall, view looking north west, c.2005
Copy right:	Warrumbungle Shire Council
Image by:	Ray Christison
Image date:	
Image number:	
Image url:	http://www.environment.nsw.gov.au/maritimeheritageapp/resources/Heritage/shi/139/139 1216b2.JPG
Thumbnail url:	http://www.environment.nsw.gov.au/maritimeheritageapp/resources/Heritage/shi/139/t_13 91216b2.JPG
Imaga	

SHI number 1391216 Study number

Item name: Ulamambri Hall

Location: 15 Ulamambri Street Ulamambri 2357

Warrumbungle



Caption:	Ulamambri Hall, view looking south west
Copy right:	Warrumbungle Shire Council
Image by:	Peter Duggan
Image date:	24/01/2018
Image number:	
Image url:	http://www.environment.nsw.gov.au/maritimeheritageapp/resources/Heritage/shi/WebAP
	P/345299377203f61423383d4ad6cfa9c9efb.jpg
Thumbnail url:	http://www.environment.nsw.gov.au/maritimeheritageapp/resources/Heritage/shi/WebAP
	P/Thumb_test345299377203f61423383d4ad6cfa9c9efb.jpg

SHI number 1391217 Study number

Warrumbungle

Item name: Uliman Homestead Group

Location: Coonabarabran Road Purlewaugh 2357

Location.	econdourdoran Roder Funewadgi		warunouigie	
Address:	Coonabarabran Road		Planning: Northern	
Suburb/nearest town:	Purlewaugh 2357			
Local govt area: State:	0		Parish: Tinkrameanah County: Pottinger	
Other/former names:	Yulerman, Booballa, Tinkramear	na		
Area/group/complex:			Group ID:	
Aboriginal area:	Gamilaroi			
Curtilage/boundary:				
Item type:	Built	Group: Farming and Grazing	Category: Homestead Complex	
Owner:				
Admin codes:	(Code 2:	Code 3:	
Current use:	Homestead & outbuildings			
Former uses:	Homestead & woolshed group			
Assessed significance:	Local	Endorsed sig	nificance:	
	Sitting on the banks of Saltwater Creek Uliman consists of a coherent collection of mid to late 19th century and early 20th century pastoral structures. The buildings represent rural building styles of the period 1860 to 1910. The place also has direct associations with the early settlement of the Coonabarabran district. The property also demonstrates the phases of development of pastoral properties associated with changes in land tenure and the prosperity of the wool industry. It also has direct associations with former convict, innkeeper and pastoralist James Hale, former property owner and benefactor of the Presbyterian Church John Henderson and former buildings techniques over an extended period of time.			
		pderate level of rarity. The place also has a	-	

historical association significance and a moderate local level of social significance and representativeness.

SHI number 1391217 Study number

Item name: Uliman Homestead Group

Location: Coonabarabran Road Purlewaugh 2357

Warrumbungle

Historical notes Uliman sits on the Saltwater Creek east of Purlewaugh. The run appears to have been taken up in the 1830s by of provenance: James Hale, an ex-convict who appears to have prospered under the patronage of William Cox and Sir John Jamison. He originally took up Tarawinda, immediately to the east of Ulamambri and also held Bomera and Bundalla. Uliman was at times known as Booballa. A run called Banan was included in Uliman. Hale was apparently one of the first to apply for a licence to depasture stock beyond the limits of the colony in 1837.

Pickette and Campbell gave the following account of Hale's life:

Hale was born in Monmouth, England in 1795. At the age of twenty he was sentenced to seven years transportation for stealing goods from a parson. He arrived on the 'Manner' in 1816. After obtaining his ticket of leave, he worked for William Cox as an overseer... He became a successful and respected contractor to the Government for the supply of stores, firewood and cartage for the local survey parties at Windsor. Already he had 60 acres of land. Within three years he increased his holding to 2,000 acres. (Pickette & Campbell 1981:39)

Uliman (recorded in the NSW Government Gazette as Yulerman) operated in the late 1860s or early 1870s as an outstation of Bomera and was originally known as Tinkrameeana. A number of buildings, including a station store, blacksmith shop and worker accommodation appear to have been constructed in the 1860s. A homestead was constructed of sandstone in the late 19th century. This was replaced by a new homestead in the 1950s.

When John Henderson acquired the property in 1902 he made substantial investment in the property, constructing additional worker accommodation, a 14 stand shearing shed. The shed's sweating pens could hold 800 sheep and an additional 300 sheep could be penned under the building. Henderson also constructed a large sandstone sheepwash on the northern side of Saltwater Creek. The woolshed has an 1883 Ferrier press. John Henderson also built the Presbyterian church at Purlewaugh. He had previously held title to Bomera station in partnership with his brother James.

H. P. Tritton visited Uliman during the period 1905 to 1909. He described the station as follows:

Uliman was of about thirty-thousand acres and ran about a sheep to the acre. Owned and managed by John Henderson, it was one of the few stations which realised that is was good policy to grow and store feed for stock against a dry time. Approaching the homestead was like coming to a village. All the buildings were grouped around in neat, orderly rows, all painted, each cottage fenced and with water laid on. To the station-hands who had been living in the hovels on the western stations it must have seemed like Paradise, especially to the women. All homes had a garden and a few fowls. Half-a-dozen cows were milked by the station groom and milk and butter were always available.

John Henderson was six-foot-three and thin in proportion.... I think he would have been close to seventy but was still an active man. To go to the other paddocks he used a buggy and pair, but rode home paddock on a mare known as Bess. She was very fat and pot-bellied and he looked queer with his long legs sticking out almost at right angles.

A very religious man, he held church every Sunday in the homestead where he would deliver a sermon, then hymns would be sung, then a prayer, after which cups of tea and cake would be handed round. ... Swearing was absolutely barred and cruelty to animals meant the sack. Booze was not allowed to be brought on to the station, though I have an idea John was not averse to a drop of Scotch whisky himself. Possibly his Doctor ordered it.

In the late 19th century a coach route traversed Uliman and the adjoining Bomera Station. High gate posts were constructed on the boundary of the two stations in the 1880s to allow the passage of coaches. As a significant place in the eastern end of the Coonabarabran Shire Uliman was designated as a polling place for the 1910 council elections and was presumably used as a polling place in other elections prior to the erection of the Purlewaugh Mechanics Institute.

Duke Tritton recalled a number of incidents that occurred while he was shearing at Uliman. These included a contest between Joe and Darkie Davis to keep up with the ringer, Dick Hinton. Dick rung the shed and on one

SHI number 1391217 Study number

Item name: Uliman Homestead Group

Location: Coonabarabran Road Purlewaugh 2357

Warrumbungle

day shore 274 sheep. Tritton also recounted a tragic post-shearing hail storm which took the lives of 800 newly shorn sheep. The fine, sago-like hail penetrated the newly shorn wool and froze the sheep in the woolshed yards. The shearers took time off work to bring the sheep into the cover of the shed and pack them together. Tritton noted:

It was a hard blow for John Henderson. Like most of the squatters he was heavily mortgaged. Up to that time, and many years after, I never received a cheque in the name of the man who was supposed to own the station. All were endorsed by one or another of the finance companies or wool broking firms. Wool had to be good to bring ninepence a pound in the market so the squatter had his troubles the same as the shearer and the swagman.

As we had lost two hours shearing, Henderson offered to make it up according to our tallies but it was turned down. The rep. (Dick Hinton) called a meeting at smoko next morning. It was short and to the point. He said: "Mr Henderson has offered to make up our tallies for the time we lost yesterday. All those in favour of accepting his offer, hold up their right hand." Not one hand went up. Dick turned to John and laughed. "There's your answer, Boss." John made a short speech thanking the men, then walked quickly away. I think he was deeply touched by our action, as the bitter feeling between squatter and shearer, caused by the long series of strikes, was very much alive, and both sides were ready to fight again.

Shearing last took place in 1973. The station now runs cattle. The woolshed has subsequently been used to store pigs and is currently used as a store for cottonseed fodder. The bellows and forge in the blacksmith shop have recently been removed to Bernie Weston's residence in Coonabarabran.

Bill Harlow, a former bullocky who was described by Duke Tritton as 'a professor in the art of bullock driving', spent his latter years at Uliman where he did general work around the property. He converted the western end of one of the shearers' huts into a cottage. This cottage still stands.

Themes:	National theme		State theme	Local theme
	3. Economy		Pastoralism	
	5. Working		Labour	
Designer:	Various			
Builder:	Various			
Year started:	1860	Year completed:	1955	Circa: Yes
	 The Uliman homestead group consists of a collection of buildings and landscape features associated with the operation of a sheep station. These buildings appear to have been constructed in three phases of development as follows: 1860s-1870s buildings with walls constructed of unmilled timbers including vertical slabs set within timber frames featuring large bed logs. These include: Accommodation buildings. Station store. Blacksmith shop and wagon shed. Remnant storage building. 1902 buildings constructed with milled timber frames and clad with lapped weatherboards. A number of earlier buildings were also extended or modified at this time. Buildings constructed in 1902 include: 14 stand woolshed. Shearers' quarters. Staff cottage (previously occupied by the station gardener). Cook's cottage. A sandstone sheep wash was also constructed at this time. The original sandstone homestead, dating from the 1860s or 1870s was demolished in the 1950s and a new homestead constructed on the same site. A mature garden pre-dates the 			
Physical condition	existing homestead.			
level:				
Physical condition:	1860s buildings have b condition.	ecome dislodged a	nd some structures require re-stun	ntain roofs. The slabs of some of the nping. The homestead is in very good
	•	•	idered to have moderate archaeol h archaeological potential.	ogical potential and building

SHI number 1391217 Study number

Warrumbungle

Item name: Uliman Homestead Group

Location: Coonabarabran Road Purlewaugh 2357

2000000			, all all a she
Archaeological			
potential level:			
Archaeological			
potential Detail:			
Modification dates:	Extension/modification of 1860s bu		
	Extension of shearers' quarters to conversion of shear pens in woolst	ned to accommodate pigs – post 1973	
		the sweating pens in the woolshed to provide storage for	or fodder – post 1973
	Removal of blacksmith forge and be		F
Recommended	The ongoing management of the built	ldings should focus on maintenance of the existing fabr	ic to ensure that it is
-	-	pests. Replacement of building fabric, if required, show	lld be undertaken
	with elements of matching materials	and profiles.	
Management:	Management category	Management name	
urther comments:			
Criteria a):	Uliman has direct associations with	the early settlement of the Coonabarabran district. The	property also
[Historical		ment of pastoral properties associated with changes in	
significance]		as a high level of local historical significance.	
Criteria b):	Uliman has direct associations with	former convict, innkeeper and pastoralist James Hale, f	ormer property
		erian Church John Henderson and former bullocky Bill	
association	considered to have a high level of lo	cal historical association significance.	
significance]			
Criteria c):	Sitting on the banks of Saltwater Cro	eek Uliman consists of a coherent collection of mid to l	ate 19th century and
		s. The buildings represent rural building styles of the pe	
	This group of buildings has a moder	ate level of state aesthetic significance.	
significance]			
Criteria d):	Stories related to Uliman have been	recorded in a number of accounts of rural life in New S	South Wales. The
[Social/Cultural		ate level of local social significance.	
significance]			
Criteria e):	The buildings of Uliman were const	ructed in three phases and are relatively unchanged. Th	ey are able to provid
	-	echniques over an extended period of time and are con-	
significance]	moderate level of state technical/res	earch significance.	
Criteria f):	The Uliman homestead group is a re-	elatively intact collection of pastoral buildings and serv	ice structures. A
[Rarity]	÷ .	ch as these is relatively rare. The place is considered to	
	state level of rarity.		
Criteria g):		resentative of home station assemblages developed in the	ne late 19th and earl
[Representative]	20th centuries. It has a high level of	local significance in this regard.	
tactness/Integrity:	The Uliman homestead group has a r	relatively high level of integrity.	
References:	Author	Title	Year
	Tritton, H. P. (Duke)	Time Means Tucker	1964
	Pickette, J. & Campbell, M.	Coonabarabran As It Was In the Beginning	1983

Item name:	Uliman Homeste	ead Group				
Location:	Coonabarabran Road Purlewaugh 2357			Warrun	nbungle	
Studies:	Author Ray Christison Peter Duggan		oran Shire (former) He gle Shire Community	0 9	Number dy	Year 2006 2018
Parcels:	Parcel code	Lot number 35-37	Section number	Plan code DP	Plan number 755523	
Latitude:	-31.384243			Longitude:	149.683338	
Location validity:				Spatial accuracy:		
Map name:	Tambar Springs			Map scale:	1:50000	
AMG zone:	8835 II&III		Easting: 550		Northing: 246	
Listing:	Name		tle eritage study		Number	ListingDate
Data entry:	Data first entered:	24/02/2008	Data updated:	26/10/2018	Statu	s: Completed

SHI number 1391217 Study number

Page 6 of 20

Item name: Uliman Homestead Group

Location: Coonabarabran Road Purlewaugh 2357

Warrumbungle



Caption:	Uliman woolshed, view looking south east
Copy right:	Warrumbungle Shire Council
Image by:	Peter Duggan
Image date:	24/01/2018
Image number:	
Image url:	http://www.environment.nsw.gov.au/maritimeheritageapp/resources/Heritage/shi/WebAP P/3457f9b6834f87540528ad52c27046eee20.jpg
Thumbnail url:	http://www.environment.nsw.gov.au/maritimeheritageapp/resources/Heritage/shi/WebAP P/Thumb_test3457f9b6834f87540528ad52c27046eee20.jpg
Image:	

SHI number 1391217 Study number

Item name: Uliman Homestead Group

Location: Coonabarabran Road Purlewaugh 2357

Warrumbungle



Caption:	Station store at Uliman, view looking north west
Copy right:	Warrumbungle Shire Council
Image by:	Peter Duggan
Image date:	24/01/2018
Image number:	
Image url:	http://www.environment.nsw.gov.au/maritimeheritageapp/resources/Heritage/shi/WebAP
	P/345777483f1941943c6af1d184637d5ce3e.jpg
Thumbnail url:	http://www.environment.nsw.gov.au/maritimeheritageapp/resources/Heritage/shi/WebAP
	P/Thumb_test345777483f1941943c6af1d184637d5ce3e.jpg
Image:	

Date: 28/10/2018 Full report
This report was produced using the State Heritage Inventory application provided by the Heritage Division, Office of Environment and Heritage

SHI number 1391217 Study number

Item name: Uliman Homestead Group

Location: Coonabarabran Road Purlewaugh 2357

Warrumbungle



Caption:	1902 quarters at Uliman, south elevation
Copy right:	Warrumbungle Shire Council
Image by:	Peter Duggan
Image date:	24/01/2018
Image number:	
Image url:	http://www.environment.nsw.gov.au/maritimeheritageapp/resources/Heritage/shi/WebAP P/345d31833e583084b15bf6f2ab3e3c9ab57.jpg
Thumbnail url:	http://www.environment.nsw.gov.au/maritimeheritageapp/resources/Heritage/shi/WebAP P/Thumb_test345d31833e583084b15bf6f2ab3e3c9ab57.jpg
Image:	

In

SHI number 1391217 Study number

Item name: Uliman Homestead Group

Location: Coonabarabran Road Purlewaugh 2357

Warrumbungle



Caption:	1860s quarters at Uliman, view looking north west
Copy right:	Warrumbungle Shire Council
Image by:	Peter Duggan
Image date:	24/01/2018
Image number:	
Image url:	http://www.environment.nsw.gov.au/maritimeheritageapp/resources/Heritage/shi/WebAP
	P/345e9b86dacd39f47cb92f51872340edd79.jpg
Thumbnail url:	http://www.environment.nsw.gov.au/maritimeheritageapp/resources/Heritage/shi/WebAP
	P/Thumb_test345e9b86dacd39f47cb92f51872340edd79.jpg
Image:	

SHI number 1391217 Study number

Item name: Uliman Homestead Group

Location: Coonabarabran Road Purlewaugh 2357

Warrumbungle



Caption:	Blacksmith shop and wagon shed at Uliman, east elevation
Copy right:	Warrumbungle Shire Council
Image by:	Peter Duggan
Image date:	24/01/2018
Image number:	
Image url:	http://www.environment.nsw.gov.au/maritimeheritageapp/resources/Heritage/shi/WebAP P/345d4ffd5742b944cd0a2c7d7fabb2cd610.jpg
Thumbnail url:	http://www.environment.nsw.gov.au/maritimeheritageapp/resources/Heritage/shi/WebAP P/Thumb_test345d4ffd5742b944cd0a2c7d7fabb2cd610.jpg
Image	

SHI number 1391217 Study number

Item name: Uliman Homestead Group

Location: Coonabarabran Road Purlewaugh 2357

Warrumbungle



Caption:	1860s living quarters on Uliman viewed from the east, c.2006
Copy right:	Warrumbungle Shire Council
Image by:	Peter Duggan
Image date:	
Image number:	
Image url:	http://www.environment.nsw.gov.au/maritimeheritageapp/resources/Heritage/shi/139/139 1217b1.JPG
Thumbnail url:	http://www.environment.nsw.gov.au/maritimeheritageapp/resources/Heritage/shi/139/t_13 91217b1.JPG
_	

SHI number 1391217 Study number

Item name: Uliman Homestead Group

Location: Coonabarabran Road Purlewaugh 2357

Warrumbungle



Caption:	Uliman woolshed, looking west, c.2006
Copy right:	Warrumbungle Shire Council
Image by:	Ray Christison
Image date:	
Image number:	
Image url:	http://www.environment.nsw.gov.au/maritimeheritageapp/resources/Heritage/shi/139/139 1217b10.JPG
Thumbnail url:	http://www.environment.nsw.gov.au/maritimeheritageapp/resources/Heritage/shi/139/t_13 91217b10.JPG

SHI number 1391217 Study number

Item name: Uliman Homestead Group

Location: Coonabarabran Road Purlewaugh 2357

Warrumbungle



Caption:	Stone sheepwash at Uliman, c.2006
Copy right:	Warrumbungle Shire Council
Image by:	Ray Christison
Image date:	
Image number:	
Image url:	http://www.environment.nsw.gov.au/maritimeheritageapp/resources/Heritage/shi/139/139 1217b14.JPG
Thumbnail url:	http://www.environment.nsw.gov.au/maritimeheritageapp/resources/Heritage/shi/139/t_13 91217b14.JPG
Image:	

SHI number 1391217 Study number

Item name: Uliman Homestead Group

Location: Coonabarabran Road Purlewaugh 2357

Warrumbungle



Caption:	Shearers' quarters at Uliman, looking southwest, c.2006
Copy right:	Warrumbungle Shire Council
Image by:	Ray Christison
Image date:	
Image number:	
Image url:	http://www.environment.nsw.gov.au/maritimeheritageapp/resources/Heritage/shi/139/139 1217b16.JPG
Thumbnail url:	http://www.environment.nsw.gov.au/maritimeheritageapp/resources/Heritage/shi/139/t_13 91217b16.JPG
T	

SHI number 1391217 Study number

Item name: Uliman Homestead Group

Location: Coonabarabran Road Purlewaugh 2357

Warrumbungle



Caption:	Former gardener's cottage on Uliman, looking northeast, c.2006
Copy right:	Warrumbungle Shire Council
Image by:	Ray Christison
Image date:	
Image number:	
Image url:	http://www.environment.nsw.gov.au/maritimeheritageapp/resources/Heritage/shi/139/139 1217b17.JPG
Thumbnail url:	http://www.environment.nsw.gov.au/maritimeheritageapp/resources/Heritage/shi/139/t_13 91217b17.JPG
Imaga	

SHI number 1391217 Study number

Item name: Uliman Homestead Group

Location: Coonabarabran Road Purlewaugh 2357

Warrumbungle



Caption:	1902 quarters at Uliman, looking north, c.2006
Copy right:	Warrumbungle Shire Council
Image by:	Ray Christison
Image date:	
Image number:	
Image url:	http://www.environment.nsw.gov.au/maritimeheritageapp/resources/Heritage/shi/139/139 1217b3.JPG
Thumbnail url:	http://www.environment.nsw.gov.au/maritimeheritageapp/resources/Heritage/shi/139/t_13 91217b3.JPG
Image:	

SHI number 1391217 Study number

Item name: Uliman Homestead Group

Location: Coonabarabran Road Purlewaugh 2357

Warrumbungle



Caption:	1860s station store at Uliman, looking south, c.2006
Copy right:	Warrumbungle Shire Council
Image by:	Ray Christison
Image date:	
Image number:	
Image url:	http://www.environment.nsw.gov.au/maritimeheritageapp/resources/Heritage/shi/139/139 1217b4.JPG
Thumbnail url:	http://www.environment.nsw.gov.au/maritimeheritageapp/resources/Heritage/shi/139/t_13 91217b4.JPG

SHI number 1391217 Study number

Item name: Uliman Homestead Group

Location: Coonabarabran Road Purlewaugh 2357

Warrumbungle



Caption:	West elevation of 1860s station store at Uliman, c.2006
Copy right:	Warrumbungle Shire Council
Image by:	Ray Christison
Image date:	
Image number:	
Image url:	http://www.environment.nsw.gov.au/maritimeheritageapp/resources/Heritage/shi/139/139 1217b5.JPG
Thumbnail url:	http://www.environment.nsw.gov.au/maritimeheritageapp/resources/Heritage/shi/139/t_13 91217b5.JPG
T	

SHI number 1391217 Study number

Item name: Uliman Homestead Group

Location: Coonabarabran Road Purlewaugh 2357

Warrumbungle



Caption:	Southern end of blacksmith shop and wagon shed at Uliman, c.2006
Copy right:	Warrumbungle Shire Council
Image by:	Ray Christison
Image date:	
Image number:	
Image url:	http://www.environment.nsw.gov.au/maritimeheritageapp/resources/Heritage/shi/139/139 1217b6.JPG
Thumbnail url:	http://www.environment.nsw.gov.au/maritimeheritageapp/resources/Heritage/shi/139/t_13 91217b6.JPG
T	

SHI number 1391217 Study number

Item name: Uliman Homestead Group

Location: Coonabarabran Road Purlewaugh 2357

Warrumbungle



Caption:	Northern end of Uliman blacksmith shop and wagon shed, c.2006
Copy right:	Warrumbungle Shire Council
Image by:	Ray Christison
Image date:	
Image number:	
Image url:	http://www.environment.nsw.gov.au/maritimeheritageapp/resources/Heritage/shi/139/139 1217b8.JPG
Thumbnail url:	http://www.environment.nsw.gov.au/maritimeheritageapp/resources/Heritage/shi/139/t_13 91217b8.JPG

SHI number 1391218 Study number

Warrumbungle

Item name: Underwood's Sawmill

Location: 55 Wangmans Road Kenebri 2396

	5 wangmans Koad Kenebri 23		
Address:	55 Wangmans Road		Planning: Northern
burb/nearest town:	Kenebri 2396		
Local govt area:	-		Parish: Mackenzie
State: her/former names:	NSW		County: Baradine
rea/group/complex:			Group ID:
Aboriginal area:	Gamilaroi		
Curtilage/boundary:			
Item type:	Built	Group: Forestry and Timber Industry	Category: Sawmill
Owner:		L J J	
Admin codes:		Code 2:	Code 3:
Current use:	None		
Former uses:	Sawmill		
ssessed significance:	Local	Endorsed si	gnificance:
 Statement of Underwood's Sawmill operated from 1953 until 1999. Equipment used in this mill was transf significance: Creek. Its relocation was symbolic of changes in forest management practices after World Wa direct associations with the Underwood family, and particularly with Jack Underwood. It pose of local historical, historical association and technical/research significance, and a high level of and representativeness. It also has a moderate level of local social significance. Historical notes of provenance: In 1934 the Underwood brothers obtained the lease of the site on which the Wooleybah sawm occupation for both of them. When they took up the lease Jack was managing the Rocky Cree another mill at Euligal. (Hadfield 2006) Tom Underwood died in 1942. From then until the mid 1950s the Wooleybah and Rocky Cree run in conjunction. Henry Schwager was the foreman and spent time at both mills. Tom Underwood set the set of the set of the set of the set of the mills. 		tices after World War II. The mill has t Underwood. It possesses a high level ce, and a high level of rarity, integrity cance. The Wooleybah sawmill would be dustry but it became a lifetime ging the Rocky Creek sawmill and Tom	
		he Wooleybah Timber Company was borr in and Jack Underwood retained the mill at	-
	Former and existing mill village State Forest, and Rocky Creek in	s, inside the forests, such as Ceelnoy, Wo n the central Pilliga, exemplify a period w ource and mill operators had a monopoly	then processing of timber was
	Former and existing mill village State Forest, and Rocky Creek in undertaken close to the timber so Humphreys 2002:17) Changes in forest management p J.H. & G.T. Underwood moved until 1976 when the company co operated it for 12 years.	n the central Pilliga, exemplify a period w ource and mill operators had a monopoly practice led to the relocation of many fore the Rocky Creek mill to Kenebri. This pa eased to operate. The mill was purchased b	then processing of timber was over large areas of forest.(Curby & st mills after World War II. In 1953 rtnership conducted business at the mill by Steve Jack and Neville Myers who
	Former and existing mill village State Forest, and Rocky Creek in undertaken close to the timber so Humphreys 2002:17) Changes in forest management p J.H. & G.T. Underwood moved until 1976 when the company co operated it for 12 years.	n the central Pilliga, exemplify a period w ource and mill operators had a monopoly practice led to the relocation of many fore the Rocky Creek mill to Kenebri. This pa	then processing of timber was over large areas of forest.(Curby & st mills after World War II. In 1953 rtnership conducted business at the mill by Steve Jack and Neville Myers who

Item name: Underwood's Sawmill						
Location:	55 Wangmans Road	Kenebri 2396		Warrumbungle		
Designer	: Underwood Brothers					
Builder	Underwood Brothers					
Year started:	1953 Year completed: Circa: No					
Physical description:	: Underwood's Sawmill is located beside Baradine Creek. It consists of the following structures and features:					
	A sawmill, log dump and waste dump, Sawmill office, Hut					
Physical condition level:						
Physical condition:			nd the site is partly overgrown. It is c	onsidered to have moderate		
Archaeological potential level:		uai.				
Archaeological potential Detail: Modification dates:						
management:	ongoing management	of the mill site should for eared of vegetation to min	he mill is extremely fragile and subject us on maintenance of the existing fab imise the impact of fires. The survivi	ric to ensure that the site of		
	Management catego		Management name			
Further comments:						
Criteria a): [Historical significance]						
[Historical	Underwood's Sawmill has direct associations with the Underwood family, and particularly with Jack Underwood. It also has associations with a number of other timber millers and has a high level of local historical association significance.					
Criteria c): [Aesthetic/ Technical significance]	Underwood's Sawmil	l has little aesthetic signi	ĭcance.			
Criteria d): [Social/Cultural significance]		ll was the last mill operat sses a moderate level of lo	ng in the Kenebri area. It is remembe cal social significance.	red in the communities of		
		ll contains a relatively inta ll/research significance.	ect sawmilling assemblage. The site is	considered to have a high		
Criteria f): [Rarity]	Underwood's Sawmi	ll has a high local level o	f rarity.			

l	Item name:	Underwood's Sa	wmill				
	Location:	55 Wangmans Roa	ad Kenebri 2396			Warrum	oungle
l	Criteria g): [Representative]		mill is representa	tive of the once very activ	ve logging and milli	ng industry of the centr	al Pilliga
I	ntactness/Integrity:	Underwood's Sawr	mill has a high lev	vel of integrity.			
	References:	Author Hadfield, J. Curby, P. & Hump David Johnstone	hreys, A.	Title Wooleybah Sawmill Non-indigenous Cult Information on Unde	0 1	NSW Western Region	Year 2006 2002 2005
	Studies:	Author Ray Christison Peter Duggan		rabran Shire (former) He bungle Shire Community	ritage Study	Number	Year 2006 2018
	Parcels:	Parcel code	Lot number 10	Section number	Plan code DP	Plan number 711796	
	Latitude: Location validity:	-30.770128			Longitude: Spatial accuracy:	149.027533	
	Map name:	Baradine			Map scale:	1:50,000	
	AMG zone:	8736-S		Easting: 940		Northing: 940	
	Listing:	Name		Title Heritage study		Number I	ListingDate
	Data entry:	Data first entered:	19/03/2008	Data updated:	19/10/2018	Status:	Completed

SHI number 1391218 Study number

Item name: Underwood's Sawmill

Location: 55 Wangmans Road Kenebri 2396

Warrumbungle

Image:



Caption:	Underwood's Sawmill, view looking west			
Copy right:	Warrumbungle Shire Council			
Image by:	Peter Duggan			
Image date:	23/01/2018			
Image number:				
Image url:	http://www.environment.nsw.gov.au/maritimeheritageapp/resources/Heritage/shi/WebAP P/345131f3d61ae2d4262931930b43bfa4629.JPG			
Thumbnail url:	http://www.environment.nsw.gov.au/maritimeheritageapp/resources/Heritage/shi/WebAP P/Thumb_test345131f3d61ae2d4262931930b43bfa4629.JPG			

SHI number 1391218 Study number

Item name: Underwood's Sawmill

Location: 55 Wangmans Road Kenebri 2396

Warrumbungle



Caption:	Underwood's Sawmill, interior view looking west
Copy right:	Warrumbungle Shire Council
Image by:	Peter Duggan
Image date:	23/01/2018
Image number:	
Image url:	http://www.environment.nsw.gov.au/maritimeheritageapp/resources/Heritage/shi/WebAP
	P/345dec2b499cb76411f9eab3a49be208afa.JPG
Thumbnail url:	http://www.environment.nsw.gov.au/maritimeheritageapp/resources/Heritage/shi/WebAP
	P/Thumb_test345dec2b499cb76411f9eab3a49be208afa.JPG

SHI number 1391218 Study number

Item name: Underwood's Sawmill

Location: 55 Wangmans Road Kenebri 2396

Warrumbungle



Caption:	Underwood's Sawmill and office, c.2005
Copy right:	Warrumbungle Shire Council
Image by:	Ray Christison
Image date:	
Image number:	
Image url:	http://www.environment.nsw.gov.au/maritimeheritageapp/resources/Heritage/shi/139/139 1218b1.JPG
Thumbnail url:	http://www.environment.nsw.gov.au/maritimeheritageapp/resources/Heritage/shi/139/t_13 91218b1.JPG
Image:	

SHI number 1391218 Study number

Item name: Underwood's Sawmill

Location: 55 Wangmans Road Kenebri 2396

Warrumbungle



Caption:	Underwood's Sawmill, c.2005
Copy right:	Warrumbungle Shire Council
Image by:	Ray Christison
Image date:	
Image number:	
Image url:	http://www.environment.nsw.gov.au/maritimeheritageapp/resources/Heritage/shi/139/139 1218b2.JPG
Thumbnail url:	http://www.environment.nsw.gov.au/maritimeheritageapp/resources/Heritage/shi/139/t_13 91218b2.JPG
Image	

SHI number 1391218 Study number

Item name: Underwood's Sawmill

Location: 55 Wangmans Road Kenebri 2396

Warrumbungle



Caption:	Underwood's Sawmill, c.2005
Copy right:	Warrumbungle Shire Council
Image by:	Ray Christison
Image date:	
Image number:	
Image url:	http://www.environment.nsw.gov.au/maritimeheritageapp/resources/Heritage/shi/139/139 1218b3.JPG
Thumbnail url:	http://www.environment.nsw.gov.au/maritimeheritageapp/resources/Heritage/shi/139/t_13 91218b3.JPG
mage	

SHI number 1391218 Study number

Item name: Underwood's Sawmill

Location: 55 Wangmans Road Kenebri 2396

Warrumbungle



Caption:	Underwood's Sawmill, c.2005
Copy right:	Warrumbungle Shire Council
Image by:	Ray Christison
Image date:	
Image number:	
Image url:	http://www.environment.nsw.gov.au/maritimeheritageapp/resources/Heritage/shi/139/139 1218b4.JPG
Thumbnail url:	http://www.environment.nsw.gov.au/maritimeheritageapp/resources/Heritage/shi/139/t_13 91218b4.JPG
r	

SHI number 1391218 Study number

Item name: Underwood's Sawmill

Location: 55 Wangmans Road Kenebri 2396

Warrumbungle



Caption:	Breaking down saw at Underwood's sawmill, c.2005
Copy right:	Warrumbungle Shire Council
Image by:	Ray Christison
Image date:	
Image number:	
Image url:	http://www.environment.nsw.gov.au/maritimeheritageapp/resources/Heritage/shi/139/139 1218b5.JPG
Thumbnail url:	http://www.environment.nsw.gov.au/maritimeheritageapp/resources/Heritage/shi/139/t_13 91218b5.JPG

SHI number 1391219 Study number

Warrumbungle

Item name: Union Bank (former)

Location: 30 John Street Coonabrabran 2357

Address:	30 John Street			Planning:	Northern
Suburb/nearest town:	Coonabrabran 2357				
Local govt area: State: Other/former names:	NSW			Parish: County:	Coonabarabran Gowen
Area/group/complex:				Group	DID:
Aboriginal area:	Gamilaroi			Group	
Curtilage/boundary:	Culling of				
Item type:	Built	Group:	Commercial	Category: Bank	
Owner:	Duitt	Group	Commercial	Cutegory: Dunk	
Admin codes:		Code 2:		Code 3:	
	Bank, commercial of				
Former uses:					
Assessed significance:				Endorsed significance:	
Statement of	The former Union Ba		of the body of work	of the prominent architectural firry prosperity and growth of Coc	
	The building possesses a high level of local historical association and aesthetic significance. It also possesses a moderate level of local historical, social and technical/research significance and a moderate level of representative and integrity. The Union Bank, an Anglo-Australian banking venture, was formed in 1837. This bank established branches throughout the Australian colonies. In 1951 the Union Bank merged with the Bank of Australasia (formed in 1835) to form the ANZ Bank. (ANZ History, Online)				
	of the cost of paving building, Joseland an buildings throughout Georgian Revival sty Reynolds 1995:152) a	in front of the new b d Gilling, are a high New South Wales. le Office Building a and the Commercial	oank (Coonabarabrai ly regarded firm of a Other Inter-War bui t Raleigh Park, Todu Palazzo Style Natio	e Council noted that the Union a Shire Council, 1940). The arch architects who have been respon- dings designed by this firm incl- nan Avenue, Kensington (Appe- onal Building in Pitt Street, Sydn y (St Ives History, Online).	hitects of the nsible for many lude the Inter-War erly, Irving &
		arabran the bank wa	as converted into a c	NZ bank in 1951. Following th afé, trading as the Jolly Cauli. I	
Themes:	National theme 4. Settlement		State theme Towns, suburbs an	Local d villages	theme
	3. Economy		Commerce		
_	Joseland and Gilling				
Builder:	Unknown				
Year started:	1940	Year completed:	1940		Circa: No

Warrumbungle

Item name: Union Bank (former)

Location: 30 John Street Coonabrabran 2357

Physical description: The former ANZ Bank building is a restrained Art Deco style building constructed in face brick with a stylised rendered parapet. Art Deco features of the building include:

- Emphatic vertical piers.
- Horizontal banded motif in the rendered parapet.

• Stylised low-relief ornament above the front door. This ornament consists of a cartouche (a tablet imitating a scroll) flanked by cornucopia or 'horns of plenty'. The cornucopia is an ancient Greek symbol promising the possessor abundance in everything desired.

The building presents some modest Inter-War Free Classical style elements including use of the classical grouping of three openings separated by columns. This is quite apparent in the first floor façade. (Apperley, Irving & Reynolds 1995, pp.160&190)

Physical condition level:	
Physical condition: Archaeological potential level:	
Archaeological potential Detail:	
Modification dates:	A modern bracketed awning, constructed of steel tube, has been attached to the front of the building.
management:	The building should be managed in a way which ensures its ongoing structural and aesthetic integrity. The ongoing management of the building should focus on maintenance of the existing fabric to ensure that it is weatherproof and free of destructive pests. Replacement of building fabric, if required, should ideally be undertaken with elements of matching materials and profiles.
Management:	Management category Management name
Further comments:	
Criteria a): [Historical significance]	The former Coonabarabran branch of the Union Bank is a physical expression of the mid twentieth century prosperity and growth of Coonabarabran. It has a moderate level of local historical significance.
[Historical	The former Union Bank building is part of the body of work of the prominent architectural firm Joseland and Gilling. It is the only identified work of these architects in Coonabarabran and has a high level of historical association significance.
Criteria c): [Aesthetic/ Technical significance]	The bank is an example of the Inter-War Art Deco style of commercial buildings. It has an impressive street presence is considered to have a high level of local aesthetic significance.
Criteria d): [Social/Cultural significance]	As an expression of the commercial development of Coonabarabran in the mid 20th century the bank has a moderate level of local social significance.
Criteria e): [Research significance]	The bank is a relatively intact example of its kind and is considered to have a moderate level of local technical/research significance.

SHI number 1391219 Study number

Item name:	Union Bank (for	rmer)				
Location:	30 John Street Co	oonabrabran 2357			Warru	mbungle
Criteria f): [Rarity]	The bank is consi	dered to have a lo	w level of rarity.			
Criteria g): [Representative]		The former Union Bank is representative of the many former bank branches that exist in smaller communities. It is considered to have a moderate level of representativeness.				
Intactness/Integrity:	The former Union	Bank has a moder	rate level of integrity.			
References:	ANZ Bank Godden Mackay L Ashington		Title ANZ History (Online) fi St Ives History Information Memorar P. A Pictorial Guide to I	ndum 250 Pitt Stree		Year 2006 2006 2006 1995
Studies:	Author Ray Christison Peter Duggan		rabran Shire (former) Her bungle Shire Community		Number dy	Year 2006 2018
Parcels:	Parcel code	Lot number A	Section number	Plan code DP	Plan number 350051	
	-31.274788			Longitude:	149.277643	
Location validity:				Spatial accuracy:		
Map name:				Map scale:		
AMG zone:			Easting:		Northing:	
Listing:	Name		Title Heritage study		Number	ListingDate
Data entry:	Data first entered:	19/03/2008	Data updated:	16/10/2018	Statu	s: Completed


SHI number 1391219 Study number

Warrumbungle

Item name: Union Bank (former)

Location: 30 John Street Coonabrabran 2357

Image:



Copy right:	Union Bank (former), view looking north west Warrumbungle Shire Council
image by:	Peter Duggan
Image date:	20/11/2017
Image number:	
Image url:	http://www.environment.nsw.gov.au/maritimeheritageapp/resources/Heritage/shi/WebAP P/34593c0a3ab67f241b2af362eb434ba4293.JPG
Thumbnail url:	http://www.environment.nsw.gov.au/maritimeheritageapp/resources/Heritage/shi/WebAP P/Thumb_test34593c0a3ab67f241b2af362eb434ba4293.JPG

This report was produced using the State Heritage Inventory application provided by the Heritage Division, Office of Environment and Heritage

SHI number 1391219 Study number

Item name: Union Bank (former)

Location: 30 John Street Coonabrabran 2357

Warrumbungle

Image:



	The former Union Bank, looking west, c.2005 Warrumbungle Shire Council
1, 9	Ray Christison
Image date:	
Image number:	
Image url:	http://www.environment.nsw.gov.au/maritimeheritageapp/resources/Heritage/shi/139/139 1219b1.JPG
Thumbnail url:	http://www.environment.nsw.gov.au/maritimeheritageapp/resources/Heritage/shi/139/t_13 91219b1.JPG

SHI number 1391219 Study number

Item name: Union Bank (former)

Location: 30 John Street Coonabrabran 2357

Warrumbungle



Caption:	Cartouche and cornucopia sculpture over the entrance of the former Union Bank, c.2006
Copy right:	Warrumbungle Shire Council
Image by:	Ray Christison
Image date:	
Image number:	
Image url:	http://www.environment.nsw.gov.au/maritimeheritageapp/resources/Heritage/shi/139/139 1219b2.JPG
Thumbnail url:	http://www.environment.nsw.gov.au/maritimeheritageapp/resources/Heritage/shi/139/t_13 91219b2.JPG

SHI number 1391220 Study number

Warrumbungle

Item name: Union Church

Location: 22A Ulinda Street Binnaway 2395

Address:	22A Ulinda Street		Planning: Northern
Suburb/nearest town:	Binnaway 2395		
Local govt area: State: Other/former names:	Warrumbungle NSW		Parish: Binnaway County: Napier
Area/group/complex:			Group ID:
Aboriginal area:	Gamilaroi		
Curtilage/boundary:			
Item type:	Built	Group: Religion	Category: Church
Owner:			
Admin codes:		Code 2:	Code 3:
Current use:	Private residence		
Former uses:	Church		
ssessed significance:	Local	1	Endorsed significance:
	built through the com church is a good exar of its kind. It is repre-	bined efforts of the Anglican, Methodist	-
	e		ificance. It also has a moderate level of local

It has a high level of local historical, aesthetic and social significance. It also has a moderate level of local historical association significance. The church is also considered to have a high local level of representativeness and integrity and a moderate level of rarity.

Item name: Union Church

Location: 22A Ulinda Street Binnaway 2395

Warrumbungle

Historical notes Church of England services in Binnaway were initially conducted by clergy who travelled from Coolah and later **of provenance:** from Coonabarabran, with meetings being held in private homes (Binnaway Centenary Committee, p.50).

The Centenary History of Binnaway, published in 1963 noted that the following in relation to the Presbyterian Church:

During the Ministry (of Rev. P. Pearson) the present Union Church was built in Binnaway. In June 1924 a decision was made to build a Presbyterian Church in Binnaway, but during 1925, there are several references to financial negotiations within the Anglican Community relating to the building of the Union Church. (Binnaway Centenary Committee, p.25)

In 1926 an application was made to the Coonabarabran Shire Council for the construction of a Union Church. Approval was given on 3 September 1926 for construction of the building at a cost of £444 (Minutes of Ordinary Meeting of Coonabarabran Shire Council, 3 September 1926). The church was opened in new same year.

The timber for the building was apparently milled by the Whitfield family on their property Gamble (Bull 1986).

At the beginning the Church was packed to capacity, and the opportunity was taken by fond mamas to have their offspring baptised. There had apparently been a lag in the necessary rite of the Church as Rev. Smith remembered to have beamingly said, "Done eight of them, jolly good start."There was a debt of £38 owing, but Mr. W.J. Hubbard said, "We will open it free of debt." and presented his cheque for the amount outstanding. (Binnaway Centenary Committee, p.50)

When the Coonabarabran Methodist Church hall was purchased by the Presbyterian Church and relocated to the grounds of St Andrew's Presbyterian Church, Coonabarabran in 1920 the church bell was installed in the Union Church at Binnaway. 'Residents will remember the faithful way in which Elder C. McWhirter rang this bell each Sunday preceding the services.' (Binnaway Centenary Committee, p.25)

Church of England services were conducted in the Union Church until St Andrew's Church was constructed in 1938. (Binnaway Centenary Committee, p.51)

Themes:	National theme 8. Culture	State theme Religion	Local theme
Designer:	Unknown		
Builder:	Arthur Manser		
Year started:	1926 Year completed:	1926	Circa: No
	lancet arched windows and entry door. Th height and asbestos fibre (fibro) sheets abo	eriod Carpenter Gothic style building with si e external walls are clad in rusticated weath ove this level. The roof is clad in corrugated th features a simple gable-roofed entry lobby t arched doors on its northern side.	erboard up to window-sill galvanised iron. The
Physical condition level:			
Physical condition:	The building is in reasonable condition for	r its age.	
Archaeological potential level: Archaeological potential Detail: Modification dates:	The site is considered to have low archaec	ological potential.	

This report was produced using the State Heritage Inventory application provided by the Heritage Division, Office of Environment and Heritage

SHI number 1391220 Study number

Warrumbungle

Item name: Union Church

Location: 22A Ulinda Street Binnaway 2395

Recommended						
management:						
Management:	Management ca	ategory	Managemen	t name		
Further comments:						
Criteria a): [Historical significance]	built through the		only surviving union churc of the Anglican, Methodist a ficance.			
			vith the Binnaway district co sociation significance.	ommunity and man	y of its families. It l	nas a
Criteria c): [Aesthetic/ Technical significance]	-	-	ood example of an inter-war t is considered to have a hig	-	•	-
Criteria d): [Social/Cultural significance]		-	al significance at a local leve e protestant communities of	-	-	ty action
Criteria e): [Research significance]	The church build	ding has little techn	ical/research significance.			
Criteria f): [Rarity]	-		g arts and crafts style churc ate local heritage significand	-		n the early
Criteria g): [Representative]	representative of	•	rches built in small commun he people of Binnaway who		5	s a high
ntactness/Integrity:	•		high level of integrity.			
References:	Coonabarabran S		Title Coonabarabran Shire Co		k	Year 1926
	Binnaway Center Bull, R.	nary Committee	A History of Binnaway Binnaway on the Castle			1963 1986
Studies:	Author Ray Christison Peter Duggan		rabran Shire (former) Herita bungle Shire Community Ba		Number	Year 2006 2018
Parcels:	Parcel code	Lot number 1	Section number	Plan code DP	Plan number 102491	
Latitude:	-31.54932			Longitude: 1	49.379443	

This report was produced using the State Heritage Inventory application provided by the Heritage Division, Office of Environment and Heritage

Warrumbungle

Item name: Union Church

Location: 22A Ulinda Street Binnaway 2395

Map name:			Map scale:		
AMG zone:		Easting:		Northing:	
Listing:	Name	Title Heritage study		Number	ListingDate
Data entry:	Data first entered: 19/03/2008	Data updated:	07/10/2018	Statu	is: Partial

SHI number 1391220 Study number

Item name: Union Church

Location: 22A Ulinda Street Binnaway 2395

Warrumbungle

Image:



Caption:	Union Church, view looking south east
Copy right:	Warrumbungle Shire Council
Image by:	Peter Duggan
Image date:	05/12/2017
Image number:	
Image url:	http://www.environment.nsw.gov.au/maritimeheritageapp/resources/Heritage/shi/WebAP
	P/345368de7622b504aa6bf38961de2d77ca0.JPG
Thumbnail url:	http://www.environment.nsw.gov.au/maritimeheritageapp/resources/Heritage/shi/WebAP P/Thumb_test345368de7622b504aa6bf38961de2d77ca0.JPG

SHI number 1391220 Study number

Item name: Union Church

Location: 22A Ulinda Street Binnaway 2395

Warrumbungle



Caption:	Union Church, west elevation
Copy right:	Warrumbungle Shire Council
Image by:	Peter Duggan
Image date:	05/12/2017
Image number:	
Image url:	http://www.environment.nsw.gov

http://www.environment.nsw.gov.au/maritimeheritageapp/resources/Heritage/shi/WebAP
 P/345e83d98ae7f4f47bf99a13cb8ece3a29f.JPG

Thumbnail url: http://www.environment.nsw.gov.au/maritimeheritageapp/resources/Heritage/shi/WebAP P/Thumb_test345e83d98ae7f4f47bf99a13cb8ece3a29f.JPG

SHI number 1391220 Study number

Item name: Union Church

Location: 22A Ulinda Street Binnaway 2395

Warrumbungle



Caption:	Union Church viewed from the north west, c.2006
Copy right:	Warrumbungle Shire Council
Image by:	Ray Christison
Image date:	
Image number:	
Image url:	http://www.environment.nsw.gov.au/maritimeheritageapp/resources/Heritage/shi/139/139 1220b1.JPG
Thumbnail url:	http://www.environment.nsw.gov.au/maritimeheritageapp/resources/Heritage/shi/139/t_13 91220b1.JPG
Image	

SHI number 1391220 Study number

Item name: Union Church

Location: 22A Ulinda Street Binnaway 2395

Warrumbungle



Caption: Western (front) end of the Union Church, c.2006 Copy right: Warrumbungle Shire Council Image by: Ray Christison Image date: Image number: Image url: http://www.environment.nsw.gov.au/maritimeheritageapp/resources/Heritage/shi/139/139 1220b2.JPG

Thumbnail url: http://www.environment.nsw.gov.au/maritimeheritageapp/resources/Heritage/shi/139/t_13 91220b2.JPG

SHI number 1391220 Study number

Item name: Union Church

Location: 22A Ulinda Street Binnaway 2395

Warrumbungle



Caption:Union Church viewed from Ulinda Street, c.2006Copy right:Warrumbungle Shire CouncilImage by:Ray ChristisonImage date:Image number:Image url:http://www.environment.nsw.gov.au/maritimeheritageapp/resources/Heritage/shi/139/139
1220b3.JPGThumbnail url:http://www.environment.nsw.gov.au/maritimeheritageapp/resources/Heritage/shi/139/t_13
91220b3.JPG

Item name: War Memorials in Milling Lions Park

Location:	Bolaro Street Dunedoo 2844				Warrumbungle
Address:	Bolaro Street			Planning:	Northern
Suburb/nearest town:	Dunedoo 2844				
Local govt area: State: Other/former names:	e				Bolaro Lincoln
Area/group/complex:				Group	DID:
Aboriginal area:	Wiradjuri				
Curtilage/boundary:					
Item type:	Complex / Group	Group:	Monuments and Memorials	Category: War l	Memorial
Owner:					
Admin codes:		Code 2:		Code 3:	
Current use:	Memorial and park				
Former uses:	Memorial and park				
Assessed significance:	Local		Endorsed	significance:	
	Important memorial to one of the Kookaburra March of 1916 Park setting is part of the railwa	. Also imj	portant memorials to local servi	cemen for other thea	tres of war. The

for its development as a settlement.

SHI number 1390105 Study number

Item name: War Memorials in Milling Lions Park

Location: Bolaro Street Dunedoo 2844

Warrumbungle

Historical notes The railway came to Dunedoo in 1910 being opened officially on the 26th November, giving great impetus to the growth of the town. The Park beside the rail line commemorates this important transport link with the town and contains a number of important war memorials. One of these is the KOOKABURRA MARCH MEMORIAL.

Although there were ten Recruiting Marches during World War 1, only two of them commenced from the same region. These were the 'Cooee March' which left Gigandra on Sunday 10th October, 1915 and ended in Sydney, 535km away on Friday 12th November, 1915 and the 'Kookaburra March' which commenced at Tooraweenah on Wednesday 12th January 1916 and ended in Bathurst on Friday 3rd February, 1916, a distance of 378km.

After leaving Tooraweenah, the Kookaburras marched through Yarragrin, Mendooran, Boomley, Cobbora, Dunedoo, Craboon, Birriwa, Tallawang, Gulgong, Mudgee, Havilah, Lue, Rylstone, Kandos, Clandulla, Ilford, Running Stream, Capertee, Ben Bullen, Portland, Meadow Flat, Yetholme and finally to Bathurst. They started with 25 recruits and ended up with 92 enrolees.

On Tuesday 18th January, 1916 the Kookaburras arrived in Dunedoo. The Marchers were met by an assembly of well wishers outside the Union Church which then stood near the Dubbo Road entrance to the town. The Town Band and a procession of citizens then escorted the Marchers along the main street to the Showground where they were officially received by Mr. William Dunn, M.L.A., for the Mudgee Electorate, and other local dignitaries. After the Marchers had lunch a public reception was held when the President of the Local Recruiting Committee, Mr. H.A. Patrick, the Hon. W.G. Ashford, and Councillors G. New and S. Yeo, each delivered a short address. The local business houses were closed for a half day, and the town was decked with bunting, Australian flags, Union Jacks, and the flags of the allies on every vantage point. Most of the arrangements for the reception of the Marchers were programmed by the Dunedoo Fund Raising Committee.

Six recruits joined the Marchers at Dunedoo their names being F. Bray, M. Doyle, G. Gillis, W. A. Hunter, J. Tracy, and Henry G. Wright. James Tracy, who was born at Coonabarabran, age 21 years upon enlistment was killed in action in France on 5th April, 1918. Most Kookaburra recruits initially trained at Bathurst and then served in the 45th Battalion.

Recruits for the First World War, besides being medically fit, had to be between the age of 18 to 45 years. Many recruits, under the age of 18 years and others over 45 years, used fake age certificates, and were accepted into the Army, some as young as fifteen years. Private Matthew Doyle, who joined the Kookaburra Marchers at Dunedoo on 18th, January, 1916, claimed he was 45 years old at the time of enlistment was found when in France to be 55 years of age. He was immediately returned to Australia in September 1917 and discharged. However Matthew Doyle was one year younger than James Donnelly who joined the March at Tooraweenah. James was invalided home to Gilgandra from overseas in December, 1916, and discharged at the age of 57 years.

On the morning of Wednesday 19th January, 1916 the Kookaburra Marchers left Dunedoo in adequate time to reach Craboon for a lavish lunch provided by another Local Committee.

The brick war memorial was erected in 1988.

Themes:	National theme 8. Culture		State theme Leisure	Local theme
	9. Phases of Life		Birth and Death	
	7. Governing		Defence	
	4. Settlement		Towns, suburbs and villages	
Designer:				
Builder:				
Year started:	1988	Year completed:	1995	Circa: No

SHI number 1390105 Study number

Item name:	War Memorials in Milling Lions Pa	ark	
Location:	Bolaro Street Dunedoo 2844		Warrumbungle
Physical description:	A tall brick memorial with an awning re- conflicts simce the Boer War. The struct perspex. Behind and beside this memori commemorates the Kookaburra March f callistemon trees along side it, commen- their lives in action, in all wars. This pla	ture is in brickwork, the memorials are t ial are large stone boulders with plaques from Tooraweenah to Bathurst. The othe norates all those who enlisted from Dune	imber framed and protected with on them. The one behind r, along with an avenue of
Physical condition level:	then nives in action, in an wars. This pre-	ique was faised in August 1995.	
Physical condition: Archaeological potential level:			
Archaeological potential Detail: Modification dates:			
Recommended management:	1. Continue to maintain.		
Management:	Management category	Management name	
urther comments:			
Criteria a): [Historical significance]	The War Memorials in Milling/Lions Pa commemorating the local men and wom the Kookaburra March that passed throu 1916.	en who enlisted in both World Wars and	also the men who took part in
,	The Memorial records the names of men direct associations with numerous distric		
Criteria c): [Aesthetic/ Technical significance]			
Criteria d): [Social/Cultural significance]	The War Memorials have special signification of the second	cance to the families of men and womer	memorialised on the honour
Criteria e): [Research significance]			
Criteria f): [Rarity]			
	The War Memorials are representative o who enlisted and served in World Wars		Wales to memorialise those
tactness/Integrity.			

Intactness/Integrity:

SHI number 1390105 Study number

Item name:	War Memorials in Milling Lions Park					
Location:	Bolaro Street Dunedoo 2844 Warrumbungle				mbungle	
References:	Author Roy Cameron		Title Kookaburra March n	nemorial at Dunedoo		Year 2005
Studies:	Author Hickson & Camer Peter Duggan		Shire Community Based I bungle Shire Community	• •	Number	Year 2004 2018
Parcels:	Parcel code	Lot number 3	Section number	Plan code DP	Plan number 854058	
Latitude:				Longitude:		
Location validity:				Spatial accuracy:		
Map name:				Map scale:		
AMG zone:			Easting:		Northing:	
Listing:	Name		Title Heritage study		Number	ListingDate 08/09/2005
Data entry:	Data first entered:	19/10/2004	Data updated:	19/10/2018	Statu	s: Completed

SHI number 1390105 Study number

Item name: War Memorials in Milling Lions Park

Location: Bolaro Street Dunedoo 2844

Warrumbungle

Image:



Caption:	War memorial at Milling Park in Dunedoo.
Copy right:	B.J. Hickson
Image by:	B.J. Hickson
Image date:	22/09/2004
Image number:	
Image url:	http://www.environment.nsw.gov.au/maritimeheritageapp/resources/Heritage/shi/139/139 0105b1.jpg
Thumbnail url:	http://www.environment.nsw.gov.au/maritimeheritageapp/resources/Heritage/shi/139/t_13 90105b1.jpg

SHI number 1390105 Study number

Item name: War Memorials in Milling Lions Park

Location: Bolaro Street Dunedoo 2844

Warrumbungle



Caption:	Kookaburra March War memorial in the Milling/Lions Park - Dunedoo.
Copy right:	B.J. Hickson
Image by:	B.J. Hickson
Image date:	22/09/2004
Image number:	
Image url:	http://www.environment.nsw.gov.au/maritimeheritageapp/resources/Heritage/shi/139/139 0105b2.jpg
Thumbnail url:	http://www.environment.nsw.gov.au/maritimeheritageapp/resources/Heritage/shi/139/t_13 90105b2.jpg
Imagai	

SHI number 1390105 Study number

Item name: War Memorials in Milling Lions Park

Location: Bolaro Street Dunedoo 2844

Warrumbungle



Caption:	War Memorials in Milling/Lions Park, view looking north
Copy right:	Warrumbungle Shire Council
Image by:	Peter Duggan
Image date:	20/12/2017
Image number:	
Image url:	http://www.environment.nsw.gov.au/maritimeheritageapp/resources/Heritage/shi/WebAP
	P/34500f97f4fcf2446e68c098b9757f08044.JPG
Thumbnail url·	http://www.environment.psw.gov.au/maritimeheritageapp/resources/Heritage/shi/WebAP

Thumbnail url: http://www.environment.nsw.gov.au/maritimeheritageapp/resources/Heritage/shi/WebAP P/Thumb_test34500f97f4fcf2446e68c098b9757f08044.JPG

SHI number 1391222 Study number

Warrumbungle

Item name: Warkton School of Arts

Location: 828 Warkton Road Warkton 2357

Addunger	828 Warkton Road		Dlanning, Northorn
Auuress:	828 Warkton Koau		Planning: Northern
Suburb/nearest town:	Warkton 2357		
Local govt area:	Warrumbungle		Parish: Balumbridal
State:	NSW		County: Gowen
Other/former names:			
Area/group/complex:			Group ID:
Aboriginal area:	Gamilaroi		
Curtilage/boundary:			
Item type:	Built	Group: Community Facilities	Category: School of Arts
Owner:			
Admin codes:		Code 2:	Code 3:
Current use:	Community Hall		
Former uses:	Community Hall		
Assessed significance:	Local	Er	dorsed significance:
	The Warkton School of Arts has been the focus of activity for the Warkton and Belar Creek communities for over 100 years and has hosted numerous community celebrations. The hall also contains elements of community memory such as a World War I honour roll and a record of the 1988 Warkton Reunion. It is symbolic of the community development linked to closer settlement that occurred in the Belar Creek area during the 1890s. The building also combines the traditions of rural hall design with elements of Edwardian building construction.		

SHI number 1391222 Study number

Item name: Warkton School of Arts

Location: 828 Warkton Road Warkton 2357

Warrumbungle

Historical notes The Belar Creek area was first settled by Europeans in the 1830s. William Hayes, the first squatter in the area of provenance: employed 10 convicts and free men in this period. During the latter part of the 19th century parts of the valley changed hands a number of times. Tannabar, in the upper end of the valley, was leased by John Knight from 1860. The area was subdivided for closer settlement in the 1880s. During the 20th century many of the smaller blocks were combined into larger holdings. This has resulted in a drop in the total population of the valley which appears to have peaked at the beginning of the 20th century.

The following notes were prepared as part of the Warkton Bi-centennial Project. Information on the opening of the hall was obtained from a newspaper article from the Bligh Watchman of February 1905:

A Committee of Messrs. John Knight Snr., George Knight, Arthur Knight, Alf Knight as Hon. Secretary was appointed to oversee the erection of a School of Arts Hall at Belar Creek. The 36ft long by 24ft wide building was built by Tracey Bros. on a block of land adjacent to the Public School.

The Opening of the Hall took place on Wednesday 22nd February, 1905 with Mr. P. J. Commins performing the Official Opening. In his speech he congratulated the residents of Belar Creek for erecting such a fine building which would fulfil their many requirements for years to come. Mr. E. May-Steers also extended his congratulations and thanks for the pleasant day and evening function. Entertainment was provided fro young and old with foot-races, games and swings for the children and raffles and competitions for the adults throughout the day. A Gala Ball was held in the evening with music provided by Ern and Will Blackburn and Charlie Knight, and according to newspaper reports a wonderful night was had by all. A midnight supper was followed by more music and dancing until daylight. The days (sic) functions raised nearly £24/-/- towards clearing the hall debt of £30/-/-, so the event was deemed a success from all angles.

Since those halcyon days, the hall has been used for parties to farewell our young Belar Creek men who served in both World Wars, and many others have used it for parties and functions. In recent years it has been a venue for the Bus Run Christmas Parties. When it was decided to hold the Warkton Reunion, residents banded together to carry out repairs and erect a new toilet block – hopefully our hall will see many more activities that involve the people of the district coming together to share the good times.

An Honour Roll, recording the names of those young men from the Warkton/Belar Creek District who served in World War I, was erected in the Hall and has since been restored for permanent display at the Hall.

Themes:	National theme 8. Culture	State theme Social institutions	Local theme
	4. Settlement	Towns, suburbs and villages	

Designer:

Builder: Tracey Brothers, Coonabarabran

Year started: 1904

Year completed: 1905

Circa: No

SHI number 1391222 Study number

Warrumbungle

Item name: Warkton School of Arts

Location: 828 Warkton Road Warkton 2357

Physical description:	The Warkton School of Arts is located on sloping ground between a bend in the Belar Creek Road and Belar Creek. The building is aligned east-west. It is an Edwardian style vernacular building constructed of drop panels of rusticated weatherboards set between posts. The hall has a corrugated iron roof of Redcliffe Brand galvanised iron. The structure consists of a hall with raised stage and separate backstage area. A supper room is located on the northern side of the building.
	Two separate toilet blocks are located on the site.
	The hall contains two features recording residents of Belar Creek and Warkton. An honour roll from World War I contains the following names:
	C. Blackman, G. Bottfield, C., J, R. & R. Buckley, E. Cooper, R. Deans, E., W., J. & W. Goldfinch, E. & W. Hellyer, W. & J. Hoskings, J. & J. Kennar, A. Knight, W. Lawson, H. Stevenson, R., A. & S, Tracey.
DL	The southern wall of the supper room has been marked with the names of persons attending the Warkton Reunion in 1988.
Physical condition level:	
Physical condition:	The property and its structures are generally in fair condition. Base plates along the southern wall have deteriorated and some panels have dropped. Sections of the supper room require re-stumping and a number of windows are in need of repair. Roof guttering is incomplete and soil has built up against the southern wall of the building.
	The site is considered to have low archaeological potential.
Archaeological potential level:	
Archaeological potential Detail:	
Modification dates:	Installation of electrical services and fittings. Construction of new toilet block – 1988 Painting of the exterior of the hall - 1988
management:	The Warkton School of Arts should be managed as a community hall. The ongoing management of the building should focus on maintenance of the existing fabric to ensure that the hall is weatherproof and free of destructive pests. Replacement of building fabric, if required, should be undertaken with elements of matching materials and profiles. Urgent repairs are required for this building.
	Management category Management name
Further comments:	
Criteria a): [Historical significance]	The Warkton School of Arts has a moderate level of historical significance at a local level. It is symbolic of the community development linked to closer settlement that occurred in the Belar Creek area during the 1890s.
Criteria b): [Historical association significance]	The hall has little historical association significance.

Warrumbungle

Item name: Warkton School of Arts

I

Location: 828 Warkton Road Warkton 2357

Criteria c): [Aesthetic/ Technical significance]	The hall has a high level of local aesthetic significance as a community structure that combines the traditions of rural hall design with elements of Edwardian building construction. The building is also representative of a style of commercial and residential structures built around Coonabarabran in the early 20th century.					
Criteria d): [Social/Cultural significance]	activity for the W celebrations. The	The Warkton School of Arts has a high level of social significance at a local level. It has been the focus of activity for the Warkton and Belar Creek communities for over 100 years and has hosted numerous community celebrations. The hall also contains elements of community memory such as a World War I honour roll and a record of the 1988 Warkton Reunion.			us community	
Criteria e): [Research significance]			esents a style of building const ered to have a high level of lo			
Criteria f): [Rarity]	The Hall has a m throughout its life		el of rarity. It has managed to	retain its intende	ed function as a c	ommunity hub
Criteria g): [Representative]	in the late 19th ce	ntury. It is also r	presentative of the developme representative of a style of bui high level of local significance	ildings constructe	-	
ntactness/Integrity:			as a high degree of integrity.	e in this regard.		
References:	Author Warkton Bi-cente	nnial Project	Title Warkton: The Growth c	of a Community		Year 1988
Studies:	Author Ray Christison Peter Duggan		parabran Shire (former) Herita nbungle Shire Community Ba		Number dy	Year 2006 2018
Parcels:	Parcel code	Lot number 33	Section number	Plan code DP	Plan numb 753365	per
Latitude:	-31.376229			Longitude:	149.17297	
Location validity:			SI	patial accuracy:		
Map name:	Coonabarabran			Map scale:	1;50,000	
AMG zone:	8735-S		Easting: 65		Northing: 2	65
Listing:	Name		Title Heritage study		Number	ListingDate
Data entry:	Data first entered:	20/03/2008	Data updated: 27	7/10/2018	S	tatus: Completed

SHI number 1391222 Study number

Item name: Warkton School of Arts

Location: 828 Warkton Road Warkton 2357

Warrumbungle

Image:



Caption:	Warkton School of Arts, view looking north east
Copy right:	Warrumbungle Shire Council
Image by:	Peter Duggan
Image date:	23/01/2018
Image number:	
Image url:	http://www.environment.nsw.gov.au/maritimeheritageapp/resources/Heritage/shi/WebAP P/345d19f11d3db924d7bafdbc7f07e151495.JPG
Thumbnail url:	http://www.environment.nsw.gov.au/maritimeheritageapp/resources/Heritage/shi/WebAP P/Thumb_test345d19f11d3db924d7bafdbc7f07e151495.JPG

SHI number 1391222 Study number

Item name: Warkton School of Arts

Location: 828 Warkton Road Warkton 2357

Warrumbungle



Caption:	Warkton School of Arts, west elevation
Copy right:	Warrumbungle Shire Council
Image by:	Peter Duggan
Image date:	23/01/2018
Image number:	
Image url:	http://www.environment.nsw.gov.au/maritimeheritageapp/resources/Heritage/shi/WebAP
	P/3454ee8baf3534c46a1ae55ff89e7f76c0f.JPG
Thumbnail url:	http://www.environment.nsw.gov.au/maritimeheritageapp/resources/Heritage/shi/WebAP
	P/Thumb_test3454ee8baf3534c46a1ae55ff89e7f76c0f.JPG

SHI number 1391222 Study number

Item name: Warkton School of Arts

Location: 828 Warkton Road Warkton 2357

Warrumbungle



Caption:	Warkton School of Arts, view looking south east
Copy right:	Warrumbungle Shire Council
Image by:	Peter Duggan
Image date:	23/01/2018
Image number:	
Image url:	http://www.environment.nsw.gov.au/maritimeheritageapp/resources/Heritage/shi/WebAP
Thumbnail url:	P/345dbfba04264304b11a40a591b481edaf8.JPG http://www.environment.nsw.gov.au/maritimeheritageapp/resources/Heritage/shi/WebAP P/Thumb_test345dbfba04264304b11a40a591b481edaf8.JPG

SHI number 1391222 Study number

Item name: Warkton School of Arts

Location: 828 Warkton Road Warkton 2357

Warrumbungle



Caption:	Warkton School of Arts, c.2006
Copy right:	Warrumbungle Shire Council
Image by:	Ray Christison
Image date:	
Image number:	
Image url:	http://www.environment.nsw.gov.au/maritimeheritageapp/resources/Heritage/shi/139/139 1222b1.JPG
Thumbnail url:	http://www.environment.nsw.gov.au/maritimeheritageapp/resources/Heritage/shi/139/t_13 91222b1.JPG
Image:	

SHI number 1391222 Study number

Item name: Warkton School of Arts

Location: 828 Warkton Road Warkton 2357

Warrumbungle



Caption:	Warkton School of Arts, view looking south west, c.2006
Copy right:	Warrumbungle Shire Council
Image by:	Ray Christison
Image date:	
Image number:	
Image url:	http://www.environment.nsw.gov.au/maritimeheritageapp/resources/Heritage/shi/139/139 1222b2.JPG
Thumbnail url:	http://www.environment.nsw.gov.au/maritimeheritageapp/resources/Heritage/shi/139/t_13 91222b2.JPG
Imaga	

SHI number 1391222 Study number

Item name: Warkton School of Arts

Location: 828 Warkton Road Warkton 2357

Warrumbungle



Caption:	Warkton School of Arts, honour roll, c.2006
Copy right:	Warrumbungle Shire Council
Image by:	Ray Christison
Image date:	
Image number:	
Image url:	http://www.environment.nsw.gov.au/maritimeheritageapp/resources/Heritage/shi/139/139 1222b4.JPG
Thumbnail url:	http://www.environment.nsw.gov.au/maritimeheritageapp/resources/Heritage/shi/139/t_13 91222b4.JPG
Image:	

SHI number 1391222 Study number

Item name: Warkton School of Arts

Location: 828 Warkton Road Warkton 2357

Warrumbungle



Caption:	Warkton School of Arts, north elevation, c.2006
Copy right:	Warrumbungle Shire Council
Image by:	Ray Christison
Image date:	
Image number:	
Image url:	http://www.environment.nsw.gov.au/maritimeheritageapp/resources/Heritage/shi/139/139 1222b8.JPG
Thumbnail url:	http://www.environment.nsw.gov.au/maritimeheritageapp/resources/Heritage/shi/139/t_13 91222b8.JPG

SHI number 1391222 Study number

Item name: Warkton School of Arts

Location: 828 Warkton Road Warkton 2357

Warrumbungle



Caption:	Warkton School of Arts, east elevation, c.2006
Copy right:	Warrumbungle Shire Council
Image by:	Ray Christison
Image date:	
Image number:	
Image url:	http://www.environment.nsw.gov.au/maritimeheritageapp/resources/Heritage/shi/139/139 1222b9.JPG
Thumbnail url:	http://www.environment.nsw.gov.au/maritimeheritageapp/resources/Heritage/shi/139/t_13 91222b9.JPG

SHI number 1391224 Study number

Warrumbungle

Item name: West End Bakery (former)

Location: 25 Dalgarno Street Coonabarabran 2357

		un 2007			··· uit uit uit uit giv
Address:	25 Dalgarno Street			Planning:	Northern
Suburb/nearest town:	Coonabarabran 2357				
Local govt area: State:	Warrumbungle NSW			Parish: County:	Coonabarabran Gowen
Other/former names:					
Area/group/complex:				Group	ID:
Aboriginal area:	Gamilaroi				
Curtilage/boundary:					
Item type:	Built	Group:	Retail and Wholesale	Category: Other	- Retail & Wholesale
Owner:					
Admin codes:		Code 2:		Code 3:	
Current use:	Private residence				
Former uses:	2				
Assessed significance:				significance:	
significance: Historical notes	The West End Bakery building is a rare surviving example of an early 20th century timber-framed retail building in Coonabarabran. It is important in the story of the development of commerce in the town. It is a rare timber-framed, weatherboard clad retail building with attached verandah and surviving baker's ovens. The building has a high level of local aesthetic significance and a moderate level of local historical and technical/research significance. It also has a high local level of rarity, representativeness and integrity. This building appears to have been constructed in the early 20th century. Joy Pickette in Coonabarabran As Time				
of provenance:	Goes By states that the block of at least 1935.	land was	purchased by Gertrude Harper	in 1919 and that the	bakery was there by
Themes	• National theme 4. Settlement		State theme Towns, suburbs and villages	Local	theme
	3. Economy		Commerce		
Designer:	Unknown				
Builder:	Unknown				
Year started:	1919 Year con	pleted:	1935	(Circa: Yes
Physical description: Physical condition level:	This weatherboard building retai period vernacular style with pror				t in a Interwar
Physical condition: Archaeological potential level:					
Archaeological potential Detail: Modification dates:					
management:	The building should be managed in The ongoing management of the b weatherproof and free of destruction undertaken with elements of mate	ouilding s ive pests.	should focus on maintenance of Replacement of building fabric	the existing fabric to	ensure that it is

SHI number 1391224 Study number

	Item name:	West End Bake	ry (former)				
	Location:	25 Dalgarno Stree	et Coonabarabran 23	357		Warrun	nbungle
j	Management:	Management cat	egory	Managemen	t name		
	Further comments:						
	Criteria a): [Historical significance]	building in Coona		re surviving example of a rtant in the story of the de ificance.			
	Criteria b): [Historical association significance]	The bakery buildin	ng has little historica	al association significance			
	Criteria c): [Aesthetic/ Technical significance]			re timber-framed, weathe . It has high local aestheti		ilding with attached	1
	Criteria d): [Social/Cultural significance]	The West End Ba	kery has little social	significance.			
	Criteria e): [Research significance]		ng dates from the ea nical/research signif	rly 20th century and cont icance.	ains intact brick bal	ær's ovens. It has a	moderate
	Criteria f): [Rarity]	The West End Ba	ikery has a high loca	l level of rarity.			
	Criteria g): [Representative]	The building is re	presentative of bake	ry buildings developed ac	cross the region.		
]	Intactness/Integrity:	The building has a	high level of integr	ity.			
	References:	Author		Title			Year
	Studies:	Author Ray Christison Peter Duggan		bran Shire (former) Herit ngle Shire Community B		Number	Year 2006 2018
	Parcels:	Parcel code	Lot number 3	Section number	Plan code	Plan number 8072	
	Latitude:	-31.273946			Longitude: 1	49.275071	
	Location validity:			SI	patial accuracy:		
	Map name:				Map scale:		
	AMG zone:			Easting:		Northing:	

This report was produced using the State Heritage Inventory application provided by the Heritage Division, Office of Environment and Heritage

Item name: West End Bakery (former)

 Location:
 25 Dalgarno Street Coonabarabran 2357
 Warrumbungle

 Listing:
 Name
 Title Heritage study
 Number
 ListingDate

 Data entry:
 Data first entered:
 21/03/2008
 Data updated:
 28/10/2018
 Status:
 Completed

SHI number 1391224 Study number

Item name: West End Bakery (former)

Location: 25 Dalgarno Street Coonabarabran 2357

Warrumbungle

Image:



Caption:	West End Bakery, view looking north west
Copy right:	Warrumbungle Shire Council
Image by:	Peter Duggan
Image date:	18/10/2016
Image number:	
Image url:	http://www.environment.nsw.gov.au/maritimeheritageapp/resources/Heritage/shi/WebAP P/345aa11265ded8241bd914be5f793514015.JPG
Thumbnail url:	http://www.environment.nsw.gov.au/maritimeheritageapp/resources/Heritage/shi/WebAP P/Thumb_test345aa11265ded8241bd914be5f793514015.JPG

SHI number 1391224 Study number

Item name: West End Bakery (former)

Location: 25 Dalgarno Street Coonabarabran 2357

Warrumbungle



Caption:	West End Bakery, looking north west, c.2005
Copy right:	Warrumbungle Shire Council
Image by:	Ray Christison
Image date:	
Image number:	
Image url:	http://www.environment.nsw.gov.au/maritimeheritageapp/resources/Heritage/shi/139/139 1224b2.JPG
Thumbnail url:	http://www.environment.nsw.gov.au/maritimeheritageapp/resources/Heritage/shi/139/t_13 91224b2.JPG
Imaga	

SHI number 1391224 Study number

Item name: West End Bakery (former)

Location: 25 Dalgarno Street Coonabarabran 2357

Warrumbungle



Caption:	Rear of West End Bakery, looking south-east, c.2005
Copy right:	Warrumbungle Shire Council
Image by:	Ray Christison
Image date:	
Image number:	
Image url:	http://www.environment.nsw.gov.au/maritimeheritageapp/resources/Heritage/shi/139/139 1224b3.JPG
Thumbnail url:	http://www.environment.nsw.gov.au/maritimeheritageapp/resources/Heritage/shi/139/t_13 91224b3.JPG

SHI number 1391224 Study number

Item name: West End Bakery (former)

Location: 25 Dalgarno Street Coonabarabran 2357

Warrumbungle



Caption:	West End Bakery, looking north, c.2005
Copy right:	Warrumbungle Shire Council
Image by:	Ray Christison
Image date:	
Image number:	
Image url:	http://www.environment.nsw.gov.au/maritimeheritageapp/resources/Heritage/shi/139/139 1224b1.JPG
Thumbnail url:	http://www.environment.nsw.gov.au/maritimeheritageapp/resources/Heritage/shi/139/t_13 91224b1.JPG